DRAFT

Washington State Recovery Plan for the Western Gray Squirrel



Mary J. Linders and Derek W. Stinson

Washington Department of Fish and Wildlife Wildlife Program 600 Capitol Way North Olympia, Washington 98501-1091 In 1990, the Washington Wildlife Commission adopted procedures for listing and de-listing species as endangered, threatened, or sensitive and for writing recovery and management plans for listed species (WAC 232-12-297, Appendix B). The procedures, developed by a group of citizens, interest groups, and state and federal agencies, require preparation of recovery plans for species listed as threatened or endangered.

Recovery, as defined by the U.S. Fish and Wildlife Service, is the process by which the decline of an endangered or threatened species is arrested or reversed, and threats to its survival are neutralized, so that its long-term survival in nature can be ensured.

This is the Draft Washington State Recovery Plan for the Western Gray Squirrel. It summarizes the historic and current distribution and abundance of western gray squirrels in Washington and describes factors affecting the population and its habitat. It prescribes strategies to recover the species, such as protecting the population and existing habitat, evaluating and restoring habitat, potential reintroduction of squirrels into vacant habitat, and initiating research and cooperative programs. Target population objectives and other criteria for reclassification are identified.

As part of the State's listing and recovery procedures, the draft recovery plan is available for a 90-day public comment period. Please submit written comments on this report by 15 August 2006 via e-mail to WILDTHING@dfw.wa.gov, or by mail to:

Endangered Species Section Manager Washington Department of Fish and Wildlife 600 Capitol Way North Olympia, WA 98501-1091

This report should be cited as:

Linders, M. J., and D. W. Stinson. 2006. Draft Washington State Recovery Plan for the Western Gray Squirrel. Washington Department of Fish and Wildlife, Olympia, Washington. 91 pages.

Cover illustration by Darrell Pruett.

TABLE OF CONTENTS

LIST OF TABLES AND FIGURES	
ACKNOWLEDGMENTS	vi
EXECUTIVE SUMMARY	vii
PART ONE: BACKGROUND	
INTRODUCTION	1
TAXONOMY	1
DESCRIPTION	2
Similar species	2
GEOGRAPHICAL DISTRIBUTION	4
North America	
Statewide map of vegetation types that may contain western gray squirrel habitat	4
NATURAL HISTORY	
Reproduction	7
Survival and Sources of Mortality	8
Automobiles	8
Disease	8
Predation	9
Sport harvest	9
Behavior	10
Activity	10
Diet	
Nesting Structures and Use	11
Ecological Relationships	11
Ecological function	
Competition with other native species	12
Competition with introduced species	13
POPULATION DYNAMICS	
Population Structure	15
Life Span	16
Population Density	16
Home Range	16
Dispersal and Seasonal Movements	18
HABITAT REQUIREMENTS	19
Forest Types	19
Stand Characteristics	20
Nest trees	23
Proximity to water	
Foraging habitat and factors affecting food availability	
POPULATION STATUS	
California	
Oregon	
Washington: Past	
Washington: Present	
Klickitat surveys	
Okanogan	
Puget Trough	
HABITAT STATUS	34

Past and Present	34
Current Ownership and Land Use	35
Klickitat	36
Okanogan	
Puget Trough	
CONSERVATION STATUS	38
Federal	
California and Oregon	
Washington	
MANAGEMENT ACTIVITIES	
Habitat Protection and Restoration	
Fort Lewis	
WDFW Wildlife Areas	
Surveys	
Research	
Ecology	
Genetics	
Outreach and Education	
FACTORS THAT MAY AFFECT CONTINUED EXISTENCE	
Adequacy of Existing Regulatory Mechanisms	
Federal	
State	
Counties	
Habitat Destruction and Degradation	
Development	
Roads	
Logging	4/
Wildfire and fire suppression	
Population Size and Isolation	
Other Human-related or Natural Factors	
Military training	
Grazing	
Incidental hunting mortality	
Sudden oak death syndrome	
Filbert worms	
Introduced competitiors	
CONCLUSIONS	
PART TWO: RECOVERY	
Squirrel Recovery Area	
RECOVERY GOAL	
INTERIM RECOVERY OBJECTIVES	
Rationale	
Recovery goal	
Recovery objectives	
RECOVERY STRATEGIES AND TASKS	
IMPLEMENTATION SCHEDULE	
LITERATURE CITED	
PERSONAL COMMUNICATIONS	

Appendix A. Historical western gray squirrel records from Washington, 1897 – 1975	
Appendix B. Tree squirrel hunting seasons in Washington from 1922 to 1954 ^a	85
Appendix C. Western gray squirrel conservation in Washington: significant events and publications,	
1951-2004.	
Appendix D. Summary of guidelines for forest practices in Washington.	
Appendix E. Washington Administrative Code 232-12-297. Section 11 addresses Recovery Plans	89
LIST OF TABLES AND FIGURES	
Table 1. Western gray squirrel measurements from Washington and California. Mean + SE (range)	2
Table 2. Comparison of total ^a 95% fixed kernal home range estimates of western gray squirrels from	
Klickitat (Linders et al. 2000, Vander Haegen, pers.comm.), and Okanogan counties (Gregory	
2005), Washington	17
Table 3. Comparison of total ^a , winter, and summer 100% minimum convex polygon home range	
estimates of western gray squirrels from Klickitat (Linders et al. 2004), and Okanogan counties	
(Gregory 2005), Washington vs. those from Oregon and California	18
Table 4. Stand density and tree diameter (mean dbh ^a + SE) on western gray squirrel nest plots and core	21
area plots in Klickitat County, Washington, 1998–1999 (Linders 2000).	
Table 5. Basal area, tree density and proportion of trees by genera in stands used by western gray squirre	
in California, Oregon, and Washington.	
Table 6. Measures of canopy cover, ground cover, stand composition and coarse woody debris on weste	
gray squirrel primary areas (combined nest and core area plots) in Klickitat County, Washington (Linders 2000).	
Table 7. Survey effort, survey area, and number of western gray squirrel occurrences (squirrels and nest	
in 3 regions of Washington, 1994 to 2002.	
Table 8. Hypothetical estimate of the statewide population of adult western gray squirrels based on hom	
range sizes and occurrences, 1994–2005.	
Table 9. Ownership of occupied western gray squirrel habitat ^a in 3 regions of Washington	36
Table 10. Population presence, relative habitat condition, and recovery action priorities for 3 western gra	
squirrel populations and 2 potential reintroduction sites in Washington.	55
Table 11. Implementation schedule and preliminary cost estimates for implementation of the Washingto	n
Recovery Plan for the Western Gray Squirrel	70
Plate 1. Western gray squirrels, eastern gray squirrel, fox squirrel, and California ground squirrel	.3
Figure 1. Range of S. griseus: 1) S. g. anthonyi, 2) S. g. griseus, 3) S. g. nigripes	.1
Figure 2. Vegetation zones and habitat types in Washington that may contain suitable western gray	
squirrel habitat	
Figure 3. Historic range of the western gray squirrel in Washington	5
Figure 4. Current distribution of western gray squirrel populations in Washington	.6
Figure 5. Western gray squirrel occurrences (nests and squirrels) in Washington before 1994, and 1994-	
2004	
Figure 6. Results of western gray squirrel surveys in Klickitat County, 1994- 2004.	
Figure 7. Results of western gray squirrel surveys in the Okanogan region, 1994- 2004	
Figure 8. Results of western gray squirrel surveys in the south Puget Sound region, 1994-2004	52

ACKNOWLEDGMENTS

Comments received from Dave Clouse, Jim Lynch, Todd Zuchowski, John Koprowski, Gary Roloff, Todd Wilson, Joe Buchanan, Matt Vander Haegen, David Anderson, Carl Dugger, Bill Weiler, Lynda Hofmann, Harriet Allen, and Elizabeth Rodrick improved the draft. At the special request of Klickitat County, counties were provided an opportunity to review the draft before public release. County personnel and consultants, including Dave Guenther, Domoni Glass, Jim Keany, Ryan Nielson, Bryan Manly, and Wallace Erickson provided comments; their suggestions helped to improve and clarify the draft recovery plan. Tom Owens, Jennifer Bohannon, Brian Consentino, Raj Deol, John Jacobson, and Shelly Snyder contributed tabular data, and/or manipulated spatial data to construct map figures, which play an important role in the plan. The Yakama Nation and the US Forest Service, Pacific Northwest Research Station, contributed important location data, with special assistance from Gina King and Todd Wilson, respectively. Darrell Pruett created the western gray squirrel illustration, and adapted some figures from existing work.

EXECUTIVE SUMMARY

The western gray squirrel is a native arboreal squirrel best known for its large size, gray pelage, and plumose, white-tipped tail. It is represented by three subspecies that occur along the west coast of North America. Western gray squirrels are often confused with introduced eastern gray squirrels that are increasingly common in Washington's urban areas. Historically, western gray squirrels in Washington were widely distributed in transitional forests of large, mast-producing Oregon white oak, ponderosa pine, and Douglas-fir. Western gray squirrels play an important role in oak woodlands by planting acorns and disseminating spores of mycorrhizal fungi that aid tree growth.

During the 20th century the Washington population has experienced great reductions in both numbers and distribution. The species now occurs as separate populations in the Puget Trough, Klickitat, and Okanogan regions that are estimated to total between 379 and 1,137 individuals. These populations are genetically isolated from one another, and have been isolated from those in Oregon and California for at least 12,000 years. None of the 3 current populations seem to be large enough to avoid a decline in genetic diversity and all may suffer from the negative effects of inbreeding.

The western gray squirrel was listed as a threatened species in Washington in 1993 by the Washington Fish and Wildlife Commission, and its native oak habitat is recognized as a Washington Department of Fish and Wildlife Priority Habitat. The U.S. Fish and Wildlife Service considers the western gray squirrel a "species of concern" in western Washington, and the U.S. Forest Service recognizes it as a "sensitive" species and a "management indicator species" for oak-pine communities. Washington populations of the western gray squirrel have not recovered from past reductions in their range and existing populations face significant threats to their survival. The western gray squirrel is vulnerable because of the small size and isolation of remnant populations. Major threats to the western gray squirrel in Washington include habitat loss and degradation, road-kill mortality, and disease. Competition with eastern gray squirrels and/or fox squirrels is likely a future problem, but may be an important current issue for the Puget Trough population. Habitat has been lost to urbanization and other development, particularly in the south Puget Sound area, and to catastrophic wild fires in the Okanogan. Conifer dominated stands of large diameter and mast-producing trees of pine and oak with interconnected crowns are particularly important in the life history of the western gray squirrel. Logging that removes large mast-producing trees and reduces canopy closure is believed to reduce habitat quality, but more research is needed. The large size and low overlap of western gray squirrel home ranges in Washington compared to those in Oregon and California populations suggest poor habitat quality. Habitat is also being degraded by fire suppression and overgrazing, and, in the south Puget Sound area, the invasion of Scot's broom. Road-kill is a frequent source of mortality for western gray squirrels and is known to be a major source of mortality for the Puget Trough population. Notoedric mange, a disease caused by mites, becomes epidemic in western gray squirrel populations and appears to be a major source of mortality in some years. Populations of eastern gray squirrels, fox squirrels, California ground squirrels and wild turkeys are expanding and may compete with, and negatively impact western gray squirrel populations.

Recovery actions are needed to maintain and restore western gray squirrel populations in Washington. The recovery plan outlines strategies intended to restore a viable western gray squirrel population in the Klickitat and increase and maintain populations in the Puget Trough and Okanogan regions. The recovery plan identifies western gray squirrel recovery areas and interim recovery objectives within these areas. The western gray squirrel will be reclassified from State Threatened to State Sensitive status when management plans, agreements, regulations, and other mechanisms are in place that effectively protect the habitat values for western gray squirrel populations, and the following population levels are maintained:

- a total population of 3,300 adult western gray squirrels in the Klickitat region;
- a total population of 1,000 adult western gray squirrels in the Okanogan region;
- and a population of >300 adults is restored and maintained in the Puget Trough.

Recovery objectives may be modified as more is learned about the habitat needs and population structure of this species. Increasing and maintaining a population in the Puget Trough and the Okanogan may require augmentation with individuals from healthier populations. Western gray squirrel recovery strategies include protecting and monitoring populations, restoring depleted populations and degraded habitat, and protecting suitable oak-conifer habitat from harmful timber practices, catastrophic fires, and loss to development. Research is needed on the habitat needs and factors limiting western gray squirrel populations, the role of disease in dynamics of populations, and to refine survey and population monitoring methods. Successful recovery of the western gray squirrel in Washington will depend on cooperative efforts of large and small private landowners, Native American tribes, counties, and multiple public agencies.

PART ONE: BACKGROUND

INTRODUCTION

The western gray squirrel (*Sciurus griseus* Ord) is a large native tree squirrel found in mixed oak-conifer forests in Washington, Oregon and California. It has declined throughout its range, but the decline has been most severe in Washington where it is now restricted to 3 isolated populations, and one, the Puget Trough population, is near local extinction. The population decline was probably the result of habitat degradation and historical over-hunting combined with sporadic outbreaks of disease, particularly mange.

The western gray squirrel was listed as threatened by the state of Washington in 1993 (WAC 232.12.011). Recovery of western gray squirrel populations in Washington will require cooperative efforts to improve habitat protection, restore habitat, reduce human-related mortalities, reintroduce or augment depleted populations, and address non-native competitors.

TAXONOMY

The western gray squirrel belongs to the mammalian Order Rodentia, the suborder Sciuromorpha (Carraway and Verts 1994), and the family Sciuridae, which includes chipmunks, ground squirrels, prairie dogs, and marmots (Nelson 1899, Hall 1981, McLaughlin 1984). It is the only member of the subgenus Hesperosciurus (Hall 1981), and was first described from a specimen taken by Lewis and Clark in 1818 at The Dalles in Wasco County, Oregon (Thwaites 1904). Other historical Latin names assigned to the western gray squirrel include S. leporinus Audubon and Bachman (1841), S. fossor Peale (1848), and S. heermanni Le Conte (1852). The Latin genus name Sciurus means 'shade tail' referring to the habit of squirrels using their bushy tails for protection from sun or rain (Steele and Koprowski 2001). Other common names for the western gray squirrel include the gray squirrel, silver gray squirrel, California gray squirrel, Oregon gray squirrel, and Columbian gray squirrel.

Of the 3 western gray squirrel subspecies, the most widespread is *Sciurus griseus griseus* Ord. (Fig. 1), which occurs from Washington to central California. *S. g. nigripes* occurs along the central California coast, and *S. g. anthonyi* occurs in south central California. Western gray squirrels occurring in Baja California, Mexico (Mellink and Contreras 1993) are presumably *S. g. anthonyi*, but no work on this subject has been done.

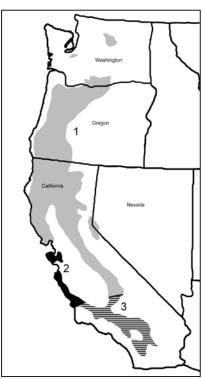


Figure 1. Current range of *S. griseus*: 1) *S. g. griseus*, 2) *S. g. nigripes*, 3) *S. g. anthonyi*, (modified from Bayrakçi 1999).

Wade and Gilbert (1940) studied relationships among North American tree squirrels using the baculum, or penis bone, as a distinguishing characteristic. They found that the western gray squirrel shares a close phylogenetic relationship only with the Abert's squirrel, *S. aberti*, of the southwestern United States.

There are many similarities between the habitat, nest trees, and food habits of Abert's and western gray squirrels, but Abert's squirrels do not cache food (Keith 1965, Hall 1980, Patton 1984, Foster 1992, Dodd et al. 1998, Linders 2000).

DESCRIPTION

The western gray squirrel is the largest native tree squirrel in the western coastal United States (Carraway and Verts 1994). Based on data from four studies (Table 1), body measurements are significantly larger in Klickitat County, Washington squirrels (Linders 2000) than elsewhere in this species range; Gilman (1986), working in California, reported the highest average body mass.

Western gray squirrels exhibit a form of coloration known as countershading. The dorsal pelage is gunmetal gray, with pure white underparts. The voluminous white-tipped tail is as long as the body (Grinnell and Storer 1924, Bailey 1936, Flyger and Gates 1982). Western gray squirrels have large ears, which are reddish-brown at the back in winter and are never tufted (Bailey 1936). The body pelage remains the same through all seasons, although a yellowish wash may appear on the belly during winter (M. Linders, pers. obs.). Tree squirrels undergo a complete head-to-tail molt in the spring, and a rump-to-head molt in the fall. Tail hair is replaced only in the spring (Gurnell 1987).

Male and female western gray squirrels are not sexually dimorphic in size or color. Juveniles can be distinguished from adults by their smaller size [500 g (17.5 oz)], a wiry pelage that appears to lack guard hairs, and flattened hair on the underside of the tail (Hall 1980, Gilman 1986).

Table 1. Western gray squirrel measurements from Washington and California. Mean + SE (range).

	Washington					California			
Measure (mm)	•	Ryan and Carey (1995a) n = 6		s (2000) = 41		e (1973) = 38		n (1986) = 10	
Total	566 <u>+</u> 8	(541-589)	597 <u>+</u> 3	(557-633)	560 <u>+</u> 4	(530-615)	568 <u>+</u> 7	(520-600)	
Body	268 <u>+</u> 9	(226-287)	312 <u>+</u> 2	(285-342)	286 <u>+</u> 3	(255-323)	295 <u>+</u> 5	(265-325)	
Tail	299 <u>+</u> 6	(277-315)	284 <u>+</u> 1	(263-302)	274 <u>+</u> 2	(248-309)	273 <u>+</u> 5	(250-290)	
Foot	78 <u>+</u> 1	(76-79)	78 <u>+</u> 0	(74-85)	76 <u>+</u> 1	(61-83)	77 <u>+</u> 1	(75-85)	
Ear	41 <u>+</u> 1	(38-43)	38 <u>+</u> 0	(36-41)	35 <u>+</u> 0	(31-39)	29 <u>+</u> 1	(25-35)	
Neck	NA	NA	122 <u>+</u> 1	(107-140)	NA	NA	140 <u>+</u> 2	(127-147)	
Mass (g)	774 <u>+</u> 23	(703-833)	842 <u>+</u> 12	(710-1080)	749 <u>+</u> 17	(520-942)	895 <u>+</u> 14	(810-930)	

Similar species. Similar species include the eastern gray (*S. carolinensis*) and fox (*S. niger*) squirrels (Plate 1). Adult eastern gray squirrels are approximately 20% smaller than western gray squirrels. The pale gray dorsal pelage has a brown to reddish wash down the back and tail, and on the face; the belly is white. The ears and tail are relatively short compared with western gray squirrels. Adult fox squirrels are similar in size to western gray squirrels, but may get slightly larger. Their dorsal pelage is buff-orange and the belly is rufous, but can be cinnamon to white in color; the ears are short.



Plate 1. Top (left to right) western gray squirrels (R. Gilbert, S. Foster); Middle: eastern gray squirrels (M. Linders, M. Vander Haegen); Bottom: fox squirrel (A. Bekker, California Academy of Sciences); California ground squirrel (R. Gilbert).

GEOGRAPHICAL DISTRIBUTION

North America

Western gray squirrels range from north central Washington to the southern border of California, west to the coast in California, and east to the Nevada border at Truckee (Fig. 1). Western gray squirrels have also been reported from Laguna Hanson in the central part of Sierra de Juarez, Baja California, Mexico (Mellink and Contreras 1993). The distribution of the species is poorly understood in Mexico and forest cover is discontinuous between Baja California, Mexico and southern California. They primarily occupy the Upper Sonoran and Transition life zones, but extend locally into the Lower Sonoran and Canadian life zones (Grinnell and Storer 1924, Bailey 1936, Ingles 1947). The distribution of western gray squirrels prior to Euro-American settlement is unknown.

Washington

Statewide map of vegetation types that may contain western gray squirrel habitat. A statewide map of vegetation zones was used to reconstruct the historical range of western gray squirrels and evaluate potential recovery areas. The map was derived using data from the Habitat-Relationships in Oregon and Washington project (Johnson and O'Neil 2001), Washington GAP Analysis (Cassidy et al. 1997), and Washington Department of Natural Resources (WDNR) Natural Heritage Program. On the east slope of the Cascade Mountains, western gray squirrels are associated with the wildlife habitat types classified by Johnson and O'Neil (2001) as Ponderosa Pine Forest and Woodlands, (including Eastside Oak). Western gray squirrels extend into riparian areas and upward into low elevation Eastside Mixed Conifer Forest, but limitations of the data did not allow these areas to be included in the map. Habitat west of the Cascade Mountains is of the Westside Oak and Dry Douglas-fir Forest and Woodland habitat type, but also

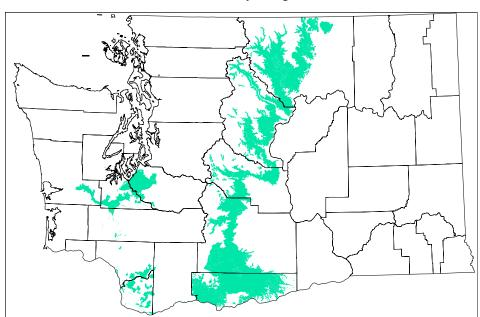


Figure 2. Vegetation zones and habitat types in Washington that may contain suitable western gray squirrel habitat (additional area of habitat may exist in Cowlitz, and Lewis counties).

includes adjacent areas of the Woodland/Prairie Mosaic Zone identified by the Washington GAP Analysis Project (Johnson and Cassidy 1997) and Chappel et al. 2001.

These layers were combined and the resulting layer was clipped at the outer extent of known historical and recent squirrel distribution (e.g. ponderosa pine habitat on the eastside occurs all the way to Idaho). The lower edge of

the Ponderosa pine Forest and Woodland type was buffered to pull in just the edge of the next lower zone, since it appeared to be underestimating habitat in places based on observations in the field. These vegetation zones and wildlife habitat types are broad representations that may contain suitable western gray squirrel habitat (Fig. 2).

Mixed deciduous-conifer forest particularly in riparian areas between Klickitat County and Vancouver, Clark County, and between Vancouver and the Puget Trough should perhaps be included in the map, however no data illustrating the distribution of these cover types was available. These habitats would be included in the Willamette Valley and Cowlitz River zones described by Cassidy (1997) which have different soils and support more deciduous and mixed vegetation than the surrounding conifer zones. Further refinement and ground-truthing at a finer scale will be needed to identify suitable habitat for planning surveys and habitat management activities.

Dalquest (1948) suggested that western gray squirrels expanded into Washington following the retreat of the Vashon Glacier 11,000–14,000 years ago. Recent genetics work in Washington suggests the western gray squirrel has been resident for at least that long (Warheit 2003). Historically, western gray squirrels were found in the Columbia River gorge and both sides of the Cascades in portions of the Transition Life Zone in Washington (Dalquest 1948, Ingles 1965; Fig. 3). They were reportedly found at low to middle elevations on the east slope of the Cascade Mountains from Klickitat County to Lake Chelan (Cough 1928, Taylor and Shaw 1929). Early museum records of western gray squirrels in Chelan County include a specimen collected near Manson in 1918, and near Lakeside in 1921. Manson is on the north shore of Lake Chelan, so western gray squirrels were likely found in adjacent areas of Okanogan County. Okanogan County opened a season on gray squirrels in 1928 (Washington Division of Game and Game Fish 1928). However, seasons on gray and black squirrels were also open in Clallam and Jefferson

counties 1929–1934 (Appendix B), though there is no other evidence that these counties ever had populations of western gray squirrels (Svihla and Svihla 1933, Scheffer 1995:51). There have been anecdotal rumors that western gray squirrels were introduced in the Okanogan; these likely stem from an introduction of eastern fox squirrels in the 1940s. Willis Irwin, an employee of Washington Department of Natural Resources, brought fox squirrels from Missouri and released them at the mouth of the Similkameen River on the Okanogan River (Stream 1993). The fox squirrels reportedly dispersed south along the

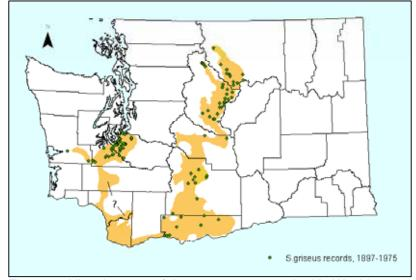


Figure 3. Historic range of the western gray squirrel in Washington. Modified from Booth (1947) and Dalquest (1948) based on habitat and records, 1897-1975.

Okanogan River after release. Bowles (1921) mentioned a similar introduction theory about the Puget Trough population and stated, "It has been a resident here ever since 1896, to my personal knowledge, and there is little doubt that they were here long before that date...It is common theory that they were

introduced here, but it is much more probable that they have always been here in limited numbers." No other early writers mention the possibility of introduction.

Taylor and Shaw (1929) stated that western gray squirrels were found from the Columbia River to Tacoma in western Washington, and Dalquest's (1948) range map shows them along the Columbia River and in a wide band through western Skamania, Clark, Cowlitz, and Lewis Counties. However, their presence in these southwestern counties was likely assumed based on habitat, or on anecdotal reports lost to history, because there are no historical specimens or published records for southwest Washington. There are, however, 2 or more reliable reports of western gray squirrels in Clark County in the last 5 years. Habitat may have been suitable for western gray squirrels because soil types indicate that small prairies existed and small stands of oak are still scattered throughout much of Clark County and portions of Cowlitz and Lewis County (Chappell et al. 2001). Cassidy (1997) delineated the Willamette Valley and Cowlitz River vegetation zones in these counties and indicated that conifer forest interspersed with Oregon white oak and native prairie was likely the predominant vegetation prior to Euro-American settlement. Booth (1947) went as far as stating that western gray squirrels, "... likely ranged throughout all the Cascades and all of western Washington in the past." However, Flahaut (1941) noted that they were seen commonly in Tacoma, but there were no reports of the species near Seattle. Over the past century, their known distribution has been reduced to isolated parts of their former range. By 1975, surveys of historic locations in Washington found squirrels only in the southern Puget Trough and in two isolated canyons in Klickitat County (Barnum 1975).

Currently, western gray squirrels are patchily distributed in three geographically isolated populations: one in Pierce County in the southern Puget Trough; a second in Klickitat and eastern Skamania counties along the Columbia River and its tributaries (hereafter Klickitat); and a third in Chelan and Okanogan Counties in north central Washington (hereafter Okanogan) (Fig. 4). Recent records outside of these areas are rare. These areas include small portions of the East Cascades, Columbia Plateau, Okanogan, and Willamette Valley-Puget Trough- Georgia Basin ecoregions (WDNR 2003).

In the Puget Trough, the only remaining western gray squirrel population occurs on and near Fort Lewis Military Reservation in Pierce County, and perhaps adjacent Thurston County. Most individuals are found on Fort Lewis where the largest remaining concentration of oak and ponderosa pine (*Pinus*

ponderosa) in the Puget
Trough exists (Rodrick 1986,
Ryan and Carey 1995b).
Western gray squirrels have
also been observed on
McChord Air Force Base
(AFB) as recently as 1999
(Bayrakci 1999); they have not
been confirmed on adjacent
private lands for many years
(WDFW data system).

In the Klickitat population, western gray squirrels are unevenly distributed from Underwood in Skamania County, east through Klickitat County. They occur in oak-

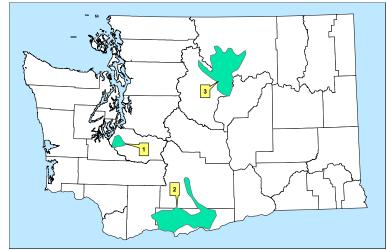


Figure 4. Current distribution of western gray squirrel populations in Washington: 1) Puget Trough; 2) Klickitat; and 3) Okanogan.

conifer communities along the tributaries of the Columbia River (WDW 1993). In Klickitat County, the highest concentration of squirrels occurs along the Klickitat River and its' tributaries and a remnant group of squirrels occurs in the White Salmon watershed. Scattered occurrences are also distributed throughout the Rock Creek watershed. A few squirrels were observed on the Yakama Reservation in 1998 (WDFW data system); the extent of occupied habitat on the Reservation is uncertain.

In the Okanogan, western gray squirrels are found in Chelan County at Stehekin on the northwestern tip of Lake Chelan, and on its' northern shore, and in southwestern Okanogan County. Outlying locations include Toats Coulee and Mount Hull in north central Okanogan County. The species generally occurs where ponderosa pine uplands meet with riparian areas rich in mixed conifer and hardwood tree species.

NATURAL HISTORY

Reproduction

Western gray squirrels mate over an extended period ranging from December through June. Female squirrels become sexually mature after 10 or 11 months, and males reach sexual maturity after 1 year (Fletcher 1963, Swift 1977). Male western gray squirrels enter breeding condition by December or January and remain sexually active until late-June or July (Steinecker 1965, Cross 1969, Swift 1977, Foster 1992). Like other tree squirrels, females are in estrous for only 1 day during which time several males may pursue the female (Gurnell 1987). Most females come into estrous in late-December or January, with a second period of estrous in June (Bailey 1936, Fletcher 1963, Foster 1992). The number of pregnant females peaks in February to March, and again in June (Fletcher 1963, Asserson 1974, Swift 1977, Foster 1992), but overall, the breeding season is continuous. Reproductive peaks may result from different age-classes breeding at different times (Bailey 1936, Fletcher 1963), or from responses to seasonal and annual variations in the food supply (Foster 1992, Halloran 1993). Although Fletcher (1963) and others (Steinecker 1965, Maser et al. 1981) believed that older females could produce 2 litters per year, this has never been documented (Cross 1969, Asserson 1974, Foster 1992, Linders 2000, Gregory 2005).

As would be expected given the extended period of reproductive activity, pregnancies can occur from January to October (Bailey 1936, Fletcher 1963, Asserson 1974, Swift 1977, Foster 1992). Young are born after a gestation period of about 44 days (Ingles 1947, Swift 1977). Similar to other tree squirrels, lactation is believed to last approximately 10 weeks (Swift 1977, Gurnell 1987, Weigl et al. 1989). Lactating females were observed from March to August in Klickitat County (M. Linders, pers. obs.), from March to October in northern Oregon (Foster 1992), and from February to October in northern California (Asserson 1974, Swift 1977). Juveniles emerge from nests between March and mid-August (Ingles 1947, Asserson 1974, M. Linders, pers. obs.). Median date of emergence for 29 litters in Klickitat County was 15 June (Vander Haegen et al. 2005).

Litter sizes in Washington are similar to those reported in other parts of the species range. In California, embryo and litter counts averaged 2.6 young/litter with a range of 1-4, based on 76 litters totaling 197 young (Stephens 1892, Ingles 1947, Fletcher 1963, Asserson 1974, Swift 1977). Based on embryo counts, Swift (1977) found that older females in Butte County, California, had larger mean litter sizes than young females. From 1999 to 2004, litter size in Klickitat County, Washington ranged from 1 to 5, averaging 3.3 ± 0.7 (SD; N = 19) (Vander Haegen et al. 2005). Litter counts represent the number of juveniles observed inside a nest using a remote video camera, prior to emergence. Number of young

surviving to emergence from natal dens (approx. 8 weeks of age) averaged 2.5 ± 1.3 (SD; N = 45). Observed differences among embryo counts, litter counts, and emergence counts indicate that some mortality occurs prior to both parturition and weaning.

Survival and Sources of Mortality

For tree squirrels in general, Gurnell (1987) indicates that only about 15 to 25% of young survive to the second year of life. After the first year, annual survival is estimated at 50 to 70%. In good food years, survival can reach 90 to 100% for adults and 50 to 60% for juveniles. In poor food years, survival may drop to <30% for adults with few, if any, young surviving. Measured survival rates for radio-collared adult western gray squirrels in Klickitat County from 1999–2003 averaged $57\% \pm 6.7$ (SD) and ranged from 52-65% (Vander Haegen et al. 2005, M. Linders unpubl. data). Survival rates for juveniles from early fall through entry into the breeding population ranged from 60-86%. Projected 12-month juvenile survival during 2002, the year with the largest sample (n = 16) was 52% (Vander Haegen et al. 2005)

Ingles (1947) identified four sources of western gray squirrel mortality: automobiles; disease; predation; and sport harvest. In Klickitat County, adult males experienced a peak in morality during late winter/early spring, while females died sporadically throughout the year (Vander Haegen et al. 2005).

Automobiles. Automobiles are an important source of mortality in western gray squirrel populations and are believed to impact them at several times the rate of predation (Ingles 1947, Verts and Carraway 1998). In Washington, mortality from automobiles regularly occurred at Fort Lewis in Pierce County (Ryan and Carey 1995b), at Oak Creek Wildlife Area in Yakima County (Gaulke and Gaulke 1984) and in the Methow Valley in Okanogan County (Bartels 1995, 2000).

Disease. Notoedric mange (*Notoedres centrifera*, formerly *N. douglasi*) is the most important disease known to affect western gray squirrel populations and has the potential to reduce their numbers precipitously. It was first known from Bryant's (1921) account in California, where the disease killed large numbers of western gray squirrels at Georgetown Ridge in 1917, on the Shasta, Klamath, and El Dorado national forests in 1920–1921, and in Jamestown, California, in 1920 (Bryant 1921, Shannon 1922, Ross 1930). Ingles (1947) documented an anecdotal account of mange around 1913 near Chico, California that eliminated all squirrels in a 2,400-acre park. These outbreaks drastically reduced populations and by 1926 the western gray squirrel was nearly extinct in the Yosemite Valley (Bryant 1926). As a result, the California hunting season for tree squirrels was closed in 1921 and remained closed until 1946 because of slow recovery (Ingles 1947). The species of mite responsible was not identified until Lavoipierre (1964) reported additional cases from California in the years from 1948–1963. Asserson (1974) found mange in 3% of 425 individuals examined in Kern County, California at non-epidemic levels of occurrence.

In Washington, outbreaks of mange occurred in Yakima County in the 1930s (Gaulke and Gaulke 1984), 1940s and 1950s (Stream 1993), and in Klickitat County in 1998–1999 (Cornish et al. 2001). Mange decimated squirrels in northern Yakima County by 1950 and the population never recovered (Gaulke and Gaulke 1984, Stream 1993). A severe outbreak occurred in 1998 and 1999 when 59% of 56 animals captured in Klickitat County had mange and mortality was correspondingly high (Cornish et al. 2001). Squirrels with mange become emaciated, lack coordination (Shannon 1922, Bryant 1926, Linders 2000) and may have difficulty foraging due to scabs around the eyes (Lavoipierre 1964). Several animals with severe cases died in their nests and many more were depredated, presumably due to their weakened state (Linders 2000). Mange also can cause abandonment of young, as was observed for two females in

Klickitat County, both of which subsequently died; their litters likely perished as well (Vander Haegen et al. 2005). In Klickitat County, the incidence of mange in the population was examined during intensive research-related trapping from 2000–2004 (Vander Haegen et al. 2005). Mange was evident in the population in all years and was most prevalent in late winter and spring. The proportion of animals showing signs of mange averaged 19% in spring and 4% in fall and was greatest in spring of 2003 when 32% of 19 animals captured were infected. Gregory (2005) did not observe symptoms of mange in squirrels at her Okanogan study area during 2003-2005.

In addition to mange, western gray squirrels are susceptible to a number of other diseases and parasites including, coccidiosis, western viral equine encephalitis, fleas (Siphonaptera), ticks and mites (Acarina), lice (Anoplura), coccidia (Apicomplexa), intestinal roundworms (Nematoda), ringworm (from fungus *Trichophyton rubrum*), papilloma (Steinecker et al. 1965), and botflies (Ingles 1947, Cross 1969, Carraway and Verts 1994). Only mange and coccidiosis have been implicated in large numbers of squirrel deaths, but, like most diseases afflicting squirrels, little or no detailed work has been done to quantify their effects on squirrel populations (Gurnell 1987). Many of these diseases are linked to ectoparasites and it is believed that squirrels may build multiple nests to lessen their exposure to parasites. Poor food supplies and inclement weather can exacerbate the effects of disease and cause severity to cycle seasonally (Cross 1969, Gurnell 1987). Coccidiosis, prevalent in Los Angeles and Santa Barbara counties in 1930, also killed many western gray squirrels (Moffitt 1930). Mites were listed as being present as well, but the die-off was attributed to coccidiosis, which is believed to have also caused declines in Eurasian red squirrels (Gurnell 1987).

Predation. Known predators of western gray squirrels include the red-tailed hawk (Buteo jamaicensis), northern goshawk (Accipiter gentilis), golden eagle (Aquila chrysaetos), coyote, bobcat and house cat (Felis silvestris) (Carraway and Verts 1994, Vander Haegen et al. 2005). Potential predators in the range of western gray squirrels include the marten (Martes americana), great horned owl (Bubo virginianus), red fox (Vulpes vulpes), gray fox (Urocyon cinereoargenteus), fisher (Martes pennanti) (Carraway and Verts 1994), domestic dog (Canis familiaris) (Ryan and Carey 1995a), and weasels (Mustela spp.) (Bayrakci 1999). There are few data on the impact of predation on western gray squirrel populations. Weasels likely killed several radio-collared eastern gray squirrels on Fort Lewis (Bayrakçi 1999) and seemed to be a significant predator of northern flying squirrels (Glaucomys sabrinus) at the same site (Wilson and Carey 1996). In Klickitat County, predation was the major cause of mortality for adults in 3 of 4 years where squirrels were monitored with radio telemetry, while disease was most important in 1999, accounting for at least 40% of mortalities (Vander Haegen et al. 2005). Most depredations in Klickitat County were consistent with bobcat (Lynx rufus) sign, although depredations by northern goshawk, coyote (Canis latrans), weasel and an unidentified raptor also occurred (Vander Haegen et al. 2005, M. Linders, pers. obs.).

Sport harvest. Hunting western gray squirrels is allowed with a small game license in both Oregon and California. Open season extends from August 28 to November 10 in western and south central Oregon with a bag limit of 5 squirrels per day and a maximum of 15 in possession at one time. Squirrels can be hunted year around without limit in portions of the Rogue River management unit. In the Hood River and White River units south of the Columbia River, squirrels can be taken from September 11 to October 19 with a bag limit of 3 per day and 6 in possession (ODFW 2005); seasons and limits in this area were adjusted downward following Foster's (1992) research in the area that documented a population decline (S. Foster, pers. comm.). The season for hunting tree squirrels in California extends from September 11 to January 30; hunters are allowed 4 squirrels per day with a maximum of 4 in possession at any given time (CDFG 2004).

Behavior

Arboreal and generally solitary in their habits, western gray squirrels forage on the ground, but rarely stray far from trees (Ingles 1947, Cross 1969, Foster 1992). They avoid large openings, instead using arboreal routes for escape, cover, and access to nest trees (Ingles 1947, Foster 1992). They are adept at arboreal travel and can move rapidly among tree canopies for long distances when canopy conditions permit (Grinnell and Storer 1924). Western gray squirrels are generally secretive and wary by nature, but acclimation to orchards and other areas of human use is known to occur (Bailey 1936, Ryan and Carey 1995a, B. J. Verts, pers. comm.). Rice (1977) found that they were sensitive to human disturbance and generally sought areas secluded from noise and human activity.

During a 17-month study in Klickitat County, 46% of 1,195 initial observations of squirrels were in an "alert" crouch position (M. Linders, pers. obs.); alert postures are a response to perceived threat (Cross 1969). Seasonal variation in alert behavior was also observed, with peaks in the fall and winter, and lows during the spring and summer breeding season. Western gray squirrels in Washington rarely vocalize, but Ingles (1947) states that when alarmed they occasionally utter a series of scolding barks, cha-cha-cha-cha—cha—cha—cha—cha—cha—cha----cha (Ingles 1947), or chewnnk-chewnnk (Cross 1969), emitted rapidly at first and then progressively slower. The calls may be given for up to an hour and may be audible from distances of >180 m (Ingles 1947).

Activity. Western gray squirrels vary their activity levels throughout the day and by season, but remain active year around. The highest levels of activity occur in late autumn when squirrels forage on ripening pine seeds and cache acorns for winter (Grinnell and Storer 1924, Foster 1992, Ryan and Carey 1995a). Warm weather reduces activity to its lowest levels from June to August; at this time squirrels may be seen sprawling along a branch or on top of a leaf nest (Cross 1969, Gilman 1986, Ryan and Carey 1995a, M. Linders, pers. obs.).

Western gray squirrels are primarily diurnal and are most active in the morning hours after sunrise; alternating between periods of activity and rest, they decrease or cease activity late in the day (Ingles 1947, Cross 1969, Gilman 1986). During very stormy or windy weather western gray squirrels may remain near the nest (Grinnell and Storer 1924, Ingles 1947); hot weather may also lead to reduced activity levels (Gilman 1986). Several researchers reported increased levels of activity on cloudy days with low wind velocity (Ingles 1947, Packard 1956, Ryan and Carey 1995a). During the shorter days of winter, activity may be reduced to a single period (Cross 1969, Gurnell 1987).

Diet

Hypogeous fungi (truffles and false truffles), pine nuts, acorns, seeds, green vegetation and fruit are the main components of the western gray squirrel diet. In California these items comprised 90 to 99% of the foods consumed annually; hypogeous fungi averaged >50% of the annual diet (Cross 1969, Stienecker and Browning 1970, Asserson 1974, Stienecker 1977, Byrne 1979). Years of good fungal production may buffer the effects of poor production of mast crops (fruit, nuts, or seeds produced by trees). Pine nuts and acorns are considered critical foods because they are very high in oil and moderately high in carbohydrates, which helps increase the development of body fat required by animals prior to the onset of cold weather and breeding (Stienecker and Browning 1970). Green vegetation and other foods are consumed opportunistically during late spring and early summer when few other foods are available (Stienecker 1977), but may be eaten in significant proportions in years of mast failure or fire (Asserson 1974). The availability of food resources may influence population density, home range size, and the initiation of breeding (Grinnell and Storer 1924, Ingles 1947, Cross 1969, Barnum 1975, Gurnell 1987).

Nesting Structures and Use

There are 2 types of stick nest constructed by western gray squirrels. The first is a large, round, covered shelter nest for winter use and rearing young, and the second is a broad platform for seasonal or temporary use (Ingles 1947, Cross 1969, Linders 2000). Both types of nest are built with sticks, twigs, leaves and moss, and lined with grass, moss, lichens and shredded bark. External nest dimensions are 43–91 cm (17 to 36 in) in length and up to 46 cm (18 in) in height (Grinnell and Storer 1924, Ingles 1947, Foster 1992). Foster (1992) reported that most nests observed in northern Oregon were located adjacent to the trunk, in the top third of the nest tree.

Western gray squirrels generally use stick nests for resting and sleeping. They frequently use more than one nest each day, and different individuals often occupy the same nest on successive nights. Klickitat squirrels averaged 14.3 nests each (Linders 2000), significantly more than the 3.5 nests per squirrel reported for southern Oregon (Cross 1969). In the Okanogan, 12 squirrels used an average of 5.9 ±1 nests (range 3-14) (Gregory 2005). Cross (1969) reported a significant relationship between social rank and the number of nests used. Access to multiple nests may confer reduced levels of predation and energy expenditure. It is uncommon for two adult western gray squirrels to occupy a nest simultaneously (Cross 1969, Gilman 1986, Linders 2000); doing so may have contributed to the spread of mange in Klickitat County in 1998–1999 (Linders 2000). In the Okanogan study area, most nests (75%, 48/64) were used by only one radioed-collared squirrel, and most occasions of nest sharing seemed to be a response to cold weather (Gregory 2005).

Cavity nests are primarily used by females for parturition and rearing of young (Ingles 1947, Cross 1969, Gilman 1986). Squirrels may enlarge old woodpecker holes or use cavities formed by decay after tree limbs are lost (Grinnell and Storer 1924, Ingles 1947, Brown 1985). Cavities are lined with soft materials such as shredded bark and grass. In Klickitat County, cavity nests in oaks were used by 7 of 9 pregnant and lactating females and occasionally they were used by animals suffering from severe hair loss consistent with symptoms of notoedric mange (Linders 2000, Cornish et al. 2001). Reproductive females are known to explore and use several cavity nests during the breeding season; they also use stick nests, and may change the location of a maternal den during rearing (Cross 1969, Linders 2000). In the Okanogan, fewer cavities may be available as most of 64 active nests were shelters (78%, 50/64) or platforms (20%, 13/64); a natal nest in an alder was the only cavity used (Gregory 2005). Four of 6 females used >1 nest to rear young; 3 used 2 nests, and 1 used 3 nests (Gregory 2005).

Ecological Relationships

Ecological function. Western gray squirrels and other small mammals perform important ecological functions for oak-conifer communities by dispersing the spores of hypogeous fungi (Maser et al. 1981). Hypogeous fungi are ectomycorrhizal associates of pine, oak, and Douglas-fir, and act to increase water and nutrient uptake by tree roots. Western gray squirrels consume large quantities of truffles, the belowground fruiting bodies of mycorrhizal fungi. Spores contained in truffles pass through the gut and are dispersed as squirrels defecate. These spores wash into the soil and inoculate the roots of trees. The fungi then serve as hosts to nitrogen-fixing bacteria, which convert atmospheric nitrogen into a form that is used by both the tree and the fungi. Certain hypogeous fungi are unique to oaks, and may help prepare grassland soils for invasion by oaks (A. Carey, pers. comm.). This functional relationship works to sustain the oak woodland ecosystem by maintaining a productive soil environment (Maser et al. 1981).

The importance of western gray squirrels for seed dispersal of Oregon white oak is unknown, but they may facilitate oak propagation by collecting acorns and burying them outside the spread of the parent tree. The squirrels do not recover all of the acorns, so those left in the ground may germinate and become seedlings (Smith 1970). While other small mammals may cache acorns, the habit of burying acorns individually in small holes is a trait primarily displayed by squirrels in the genus *Sciurus*. Consequently, the loss of western gray squirrels could affect regeneration of oak woodlands, and the distribution of oakconifer forests in Washington. The red oaks (subgenus Erythrobalanus) of eastern North American seem to be adapted for seed dispersal by animals, particularly the eastern gray squirrel. In contrast, the acorns of white oak species (subgenus Quercus) germinate soon after falling to the ground, so are typically eaten, and when caching them, eastern gray squirrels attempt to excise the embryo with their incisors apparently to prevent germination (Smallwood et al. 1998, Steele and Koprowski 2001). Despite this difference in handling by squirrels, germination data indicate that animal dispersal is equally important for red and white oaks (Smallwood et al. 2003). Oak woodlands are used by approximately 200 species of birds, mammals, reptiles and amphibians, and at least 70 species of invertebrates (Larsen and Morgan 1998). In 1996, WDFW recognized Oregon white oak woodlands >0.4 ha (1.0 ac) as a Priority Habitat. Priority habitats are those with unique or significant value to a high density and diversity of fish and wildlife species. Without small mammals such as the western gray squirrel to facilitate increased soil productivity and oak propagation, oak-conifer communities could decline in both quality and extent.

Competition with other native species. Many species may compete for food with western gray squirrels; however, because native species evolved together they are believed to impact squirrels less than introduced species. Competition from native tree squirrels including Douglas' squirrels (Tamiasciurus douglasii), red squirrels (Tamiasciurus hudsonicus) and northern flying squirrels could impact western gray squirrels because these species have similar diets and nest sites. Some studies hypothesize that both interference and exploitation competition exist between western gray squirrels and Douglas' squirrels (Ingles 1947, Cross 1969, Barnum 1975, Rodrick 1986). Interference competition occurs when organisms actively defend or control limited resources, while exploitation competition refers to the passive depletion of resources. Although Douglas' squirrels inhabit a mix of deciduous-coniferous forests, their primary habitat is conifer forest (Smith 1970, Carey 1991). The Douglas' squirrel is a conifer seed specialist, but will make use of hazelnuts and acorns, especially during years of conifer mast failure. Few Douglas' squirrels were captured on the Fort Lewis sites studied by Bayrakçi (1999), but continued encroachment of Douglas-fir into oak ecotones would likely favor this squirrel. The encroachment of Douglas-fir into stands of pine and oak as a consequence of fire suppression may have led to an increase in the number of Douglas squirrels in some locations. Red squirrels overlap with western gray squirrels in the Okanogan, where they may compete for Douglas-fir and use pine seeds (Gregory 2005).

Northern flying squirrels are nocturnal, and co-occurred with western gray squirrels in oak-conifer stands on Fort Lewis in Pierce County (Bayrakçi 1999). Both species consume large quantities of hypogeous fungi, but may avoid direct conflict by dividing access to resources in time. Flying squirrels also used oak cavities for denning on Fort Lewis, where they were trapped in 9 of 22 stands studied (Bayrakçi 1999).

The California ground squirrel (*Spermophilus beecheyi*) is a recent potential competitor that did not occur in Washington until the 20th century. It was first seen in Washington in 1912, and it is not known how they arrived in Washington (Booth 1947). They reportedly increased in number with the construction of new dams and bridges on the Columbia River (WDW 1993). This species has expanded rapidly along the eastern Cascade Mountains and consumes many of the same foods as the western gray squirrel (Foster 1992). The California ground squirrel is also thought to be more aggressive than the western gray

squirrel, and may exhibit both interference and exploitation competition. According to long-time residents in Klickitat County, western gray squirrel numbers decreased as California ground squirrels increased (D. Morrison, pers. comm.). In Washington, California ground squirrels seem to prefer more open habitats than western gray squirrels, and they hibernate during fall and early winter when food supplies may be most scarce.

Other native species with the potential to compete for food with the western gray squirrel include yellow pine chipmunk (*Eutamias amoenus*), acorn woodpecker (*Melanerpes formicivorus*), Lewis' woodpecker (*Asyndesmus lewis*), American crow (*Corvus brachyrhynchos*), scrub jay (*Aphelocoma coerulescens*), Stellar's jay (*Cyanocitta stelleri*), northern flicker (*Colaptes cafer*), striped skunk (*Mephitis mephitis*), dusky-footed woodrat (*Neotoma fuscipes*), mule deer (*Odocoileus hemionus hemionus*), black-tailed deer (*O. h.columbianus*), and porcupine (*Erethizon dorsatum*; Cross 1969, Barnum 1975, Gilman 1986, WDW 1993).

Competition with introduced species. Merriam's turkey (*Meleagris gallopavo*), eastern gray squirrel, and fox squirrel, are introduced competitors; their combined ranges overlap extensively with the historic range of western gray squirrels in Washington. Eastern gray squirrels were introduced to Woodland Park in Seattle in 1925 (Dalquest 1948). Seven pairs were brought from Minneapolis, Minnesota, and after release, quickly spread around Green Lake and to the shores of Lake Washington (Flahaut 1941, Dalquest 1948). Since that time, eastern gray squirrels have been found in many Washington cities. Fox squirrels occur on Orcas Island in the San Juans, and locally in eastern Washington and have been there at least since the 1940s (Stream 1993); evidently they are being released illegally because fox squirrels have also recently been reported in Wahkiakum County and in Othello, Adams County. Like western gray squirrels, eastern gray and fox squirrels are diurnal and compete directly for the same food and nest resources (Byrne 1979).

The eastern gray squirrel is listed by the World Conservation Union (IUCN) among the world's 100 worst invasive species (Lowe et al. 2000). Eastern gray squirrels were introduced as pets in Great Britain and Italy, and have since replaced the native European red squirrel (Sciurus vulgaris L.) in much of Britain, Ireland, and northern Italy (Rushton et al. 2002, Bertolino and Genovesi 2003). At study locations in northern England and northern Italy, eastern gray squirrels cause a reduction in body growth of juvenile and subadult red squirrels, and they compete for seeds cached by adult red squirrels (Gurnell et al. 2004). Where gray squirrels were present, red females had a lower body mass and fewer produced two litters. The presence of gray squirrels resulted in reduced red squirrel reproduction and recruitment, and is expected to result in population decline and eventual extinction (Gurnell et al. 2004). Ongoing control programs in Great Britain and Italy are intended to reduce gray squirrel populations to protect red squirrel populations and reduce bark-stripping damage by gray squirrels (Rushton et al. 2002, Bertolino and Genovesi 2003, Mayle et al. 2004). In a review, Koprowski (2005) indicated that Eastern gray squirrels are able to live in much smaller habitat fragments and at higher densities than are native European red squirrels. Also, the eastern gray squirrel's tolerance for nesting in groups and the female's tendency to remain in natal areas to form overlapping generations of kin may partly explain their ability to displace the solitary European red squirrel (Koprowski 2005).

The impact of eastern gray squirrels on native squirrels in western North America has received little study. In California Byrne (1979) found that introduced eastern gray and fox squirrels did not cause a major displacement of western gray squirrels, but replaced them in some riparian areas, perhaps by sheer force of numbers. The eastern gray squirrels were more successful in some moist woodlands, but they did not become established in the drier uplands occupied by western gray squirrels (Byrne 1979). During good crop years, Byrne (1979) reported that introduced squirrels maintained a twice-yearly breeding

cycle, while western gray squirrels only bred once. Eastern grays may be unable to produce a second litter in the drier woodland, and thus lose this advantage over western gray squirrels (Byrne 1979). Both western gray squirrels and the introduced squirrels ate cultivated nuts and fruits. Eastern gray and fox squirrels made greater use of black walnuts which are native to California but have been spread by human activities (Byrne 1979). Western gray squirrels ate more hypogeous fungi than eastern gray squirrels; this may have been a result of habitat, because fungi seemed to be rare in the riparian areas used by eastern gray and fox squirrels.

The ability of eastern gray squirrels to live in suburban environments may give them an advantage in developing areas where western gray squirrels are found and the presence of eastern gray squirrels likely negatively impacts marginal western gray squirrel populations. Most of the habitats used by introduced squirrels in California have been altered by human influence, but both the eastern gray and fox squirrel live in some habitats which are removed from suburban and agricultural development (Byrne 1979). Eastern gray squirrels in Oregon are said to be largely confined to urban areas, where western gray squirrels are absent (Verts and Carraway 1998), but there are no survey data to confirm these observations.

There is potential competition between introduced wild turkeys and western gray squirrels. Wild turkeys, which have been successfully introduced into oak and pine habitats in Klickitat, Okanogan and Chelan counties and the Puget Trough, eat two of the three main foods that western gray squirrels depend on (pine nuts and acorns). Wild turkeys congregate where pine seed and acorns are abundant (Rumble and Anderson 1996, USDA-NRCS 2004). They. No research has been conducted on the potential for competition between western gray squirrels and wild turkeys.

POPULATION DYNAMICS

Little is known about the population dynamics of western gray squirrels. In general, population levels vary as a result of short-term factors including changes in the food supply and random demographic and environmental variation. Overall, tree squirrel numbers fluctuate seasonally and annually, with peak numbers in the fall and early winter, and lower numbers in the spring and early summer (Gurnell 1987, Steele and Koprowski 2001). Variation in the food supply, particularly mast production, has been cited as the most important factor affecting tree squirrel populations, although disease may be inextricably linked (Grinnell and Storer 1924, Lavoipierre 1964, Carlson et al. 1982, Gurnell 1987). Predation and hunting may affect the magnitude of population fluctuations, but rarely cause them. Collectively, mast failures, disease and weather can have a direct or additive effect by delaying the breeding season, reducing the number of females that breed, reducing litter size and survivorship and increasing mortality (Gurnell 1987).

Population fluctuations may be dramatic or gradual. Western gray squirrels increased dramatically between the 1890s and mid-1920s in Pierce County, Washington, but had become scarce within 2 decades (Bowles 1921, Couch 1926, Booth 1947). In California, > 4,000 squirrels reportedly occupied the Yosemite Valley in 1914 and Grinnell and Storer (1924) attributed the high numbers, in part, to government predator control programs. Cross (1969) suggested that short-term cyclic fluctuations might occur among western gray squirrels in southern Oregon. He based this on 8 years of squirrel count data from his study site at Emigrant Lake. The population index derived from these counts indicated a 9-fold difference between high and low population levels (Carraway and Verts 1994). Foster (1992) documented a reduction in western gray squirrel numbers from 1981–1987 based on hunter surveys in

north central Oregon. She considered low mast production, disease, hunting and logging of mast-producing trees to be contributing factors.

Disease epidemics like notoedric mange can dramatically reduce or eliminate populations of western gray squirrels. Between 1913 and 1921 outbreaks of disease caused extreme population fluctuations and severe declines of western gray squirrels in the Sierra Nevada of California. Some of these populations did not recover for many years (Stanley 1916, Bryant 1921, 1926, Shannon 1922, Moffitt 1930, Michael 1940, Payne 1940, Sumner and Dixon 1953). Stanley (1916) noted that western gray squirrel numbers in California's Plumas National Forest rebounded within 3 years after a 1913 disease outbreak killed many squirrels. He attributed recovery to the fact that people became fearful of the disease and stopped hunting squirrels for food.

Stress and poor nutrition as a result of crop failures or inadequate habitat can lower the disease resistance of squirrels and contribute to declines (Lavoipierre 1964, Carlson et al. 1982, Gurnell 1987). Nutritional stress likely added to an outbreak of notoedric mange in Klickitat County, Washington in 1998–1999, because the outbreak followed a failure of the summer crop of pine seed that significantly impacted squirrels in the area (Cornish et al. 2001).

Population Structure

Western gray squirrel populations, and trees squirrels in general, are believed to have equal numbers of males and females (Gurnell 1987, Steele and Koprowski 2001). Most trap sampling of adult western gray squirrels has produced male-biased sex ratios (Cross 1969, Asserson 1974, Hall 1980, Foster 1992), but Hall (1980) caught slightly more females in Lake County, California in the fall. In Klickitat County, Washington females seemed to be somewhat more trappable, showing a slightly higher capture frequency in overall trapping efforts (1.0:1.3, n = 174). The sex ratio was equal (1.0:1.0, n = 50) averaged over all seasons (Linders 2000).

Age ratios of western gray squirrels vary with location and year to year. Age ratios can be indicative of population trends, but this can be affected by confounding factors, such as habitat quality and differential mortality. For example, a large percentage of young can indicate a population increase, unless compensatory mortality is occurring (Allen 1943, Uhlig 1955). Trapping of fox squirrels in Michigan on 2 sites averaged over 5 years resulted in 51% immature animals, but ranged from a low of 25% in a year of mast failure, to a high of 74% when the population was increasing (Allen 1943). Hunting samples from 1940–1942 were similar to trapping results (averaged 55% immature squirrels; range 27– 79%)(Allen 1943). Working with eastern gray squirrels in West Virginia, Uhlig (1955) analyzed data from 1949-1954 and considered 62% immature animals in the fall hunter harvest to indicate a stable population and he believed variation between sites depended on habitat quality. One high elevation site usually had a high percentage of immatures that compensated for high mortality during winter; a poor quality site showed high variation regardless of population increase or decrease. Allen (1943) found that when the mast crop failed, immature squirrels formed a higher proportion of the animals in open fencerows, whereas adults dominated the higher-quality woodlots; when food supplies were stable, juveniles and adults were equally distributed. Allen (1943) concluded that young-of-the-year were the most vulnerable members of the population, and adult survival is likely less variable.

Hall (1980) conducted a grid-trapping study in Kern County, California and reported that on average immature western gray squirrels (64% of 100 squirrels) outnumbered adults in fall trapping, but the ratios varied among habitats. A fall sample of 422 carcasses provided by the Hunter Cooperation Program in Oregon from 1981 to 1986 was comprised of 34% immatures and 66% adults (Foster 1992). The

percentage of immature squirrels in the hunter harvest increased from 29% in 1981–1983 to 46% in 1984–1986. This increase in juveniles followed a population decline in 1983–1984 when hunter-take, an index of population levels, dropped to half of previous levels.

In Washington, the age ratio was 34% immatures and 66% adults of 29 squirrels captured in the fall of 1998 in Klickitat County. Trapping on the same site in subsequent years indicated the percent of immatures was 42%, 33%, 50% and 25% during 2000, 2001, 2002, and 2003. There was no obvious increase in the percentage of immatures that would be expected following a population decline such as the apparent mange-related decline that occurred in Klickitat County in the winter of 1998–1999.

Life Span

No information on longevity is available for western gray squirrels in the wild. Two captive western gray squirrels in California lived for 11 years, and another lived for 8 years (Ross 1930). Longevity of tree squirrels is generally lower in the wild than in captivity, with <1% of individuals ever reaching old age in the wild. In general, about 20% of squirrels live to their second year, with only a fraction of these living more than 3 years (Gurnell 1987).

Population Density

Squirrel densities can vary with season, year, habitat type and quality. The earliest estimates of density are from California, where western gray squirrel density ranged from 1.60 squirrels/ha (0.65/ac) in the Sierra Nevada Range, to 2.47/ha (1.0/ac) in the Yosemite Valley (Grinnell and Storer 1924). In Kern County, spring density estimates on one site averaged 2.32/ha (0.94/ac) in 1971 and 2.42/ha (0.98/ac) in 1972. Research was initiated on a second site after a wildfire swept 60 km² (23 mi²) of squirrel habitat in 1970. Summer densities decreased from 2.27/ha (0.92/ac) in 1971 to 1.78/ha (0.72/ac) in 1972 (Asserson 1974). The density of squirrels in Lake County differed between habitat types. Hall (1980) reported that in pine forest, squirrel densities were 1.37/ha (0.55/ac) in spring and 1.56/ha (0.63/ac) in autumn, and in mixed forest were 1.66/ha (0.67/ac) in spring and 1.83/ha (0.74/ac) in autumn. According to Ingles (1947), squirrels in Bidwell Park, Butte County, reached densities of 4.3/ha (1.74/ac) where many nonnative mast-producing trees were present. Gilman (1986) estimated squirrel density at 1.0/ha (0.40/ac) in Shasta County. Population density estimates have not been computed for western gray squirrels in Oregon.

Direct comparisons between Washington and California are problematic due to possible differences in study methods. However, squirrel densities appear to be much lower in Washington. Density of animals in 3 study sites in Klickitat County averaged 0.23/ha (± 0.08 SE) and tended to be greater in fall than in spring (Vander Haegen et al. 2005). The lower densities in Washington may be due to habitat quality and quantity and possibly disease or other factors.

Home Range

Western gray squirrels, and tree squirrels in general, have overlapping home ranges that vary in size and shape with sex and season (Ingles 1947, Gilman 1986, Gurnell 1987, Linders 2000). Home range sizes in mammals vary with population density, typical spacing of individuals for the species, foraging behavior, distribution of resources, and habitat selection (Harris et al. 1990, Wauters and Dhondt 1992).

Gilman (1986) and Foster (1992) reported that, on average, male and female squirrels used similarly sized home ranges. In contrast, total home range size in Washington differs between sexes, with male home

ranges significantly larger than those of females. Linders (2000) noted that seasonal variation in home range size is complex and reflects differences in resource use between males and females. During the breeding season females remained closer to the nest while males increased their movements (Linders 2000). Pregnant and lactating females often occupied oak cavities on open oak slopes distant from their central use areas, to which they returned to forage. Ingles (1947) described territorial defense by lactating females, where one-fourth to one-third of the home range is defended against squirrels of both sexes. During the mating period, males maximize their access to females, but may also move widely in search of dispersed foods. Females, however, make more intensive use of high quality habitat in their core areas. Females also had well-defined home ranges that remained stable in time (Linders 2000, Vander Haegen et al. 2005), whereas turnover of males resulted in unstable home range boundaries. Gregory (2005) reported that home ranges in Okanogan County were larger than those in Klickitat County (Table 2). Gregory (2005) noted that though the 95% home ranges (fixed kernel) in the Okanogan were larger than in Kickitat County, the 50% core areas of females were of similar size. She suggested that this may reflect females defending patchy resources such as large productive pines.

Table 2. Comparison of total ^a 95% fixed kernal home range estimates of western gray squirrels from Klickitat (Linders et al. 2000, Vander Haegen, pers.comm.), and Okanogan counties (Gregory 2005), Washington.

	Mean (ha) <u>+</u> SE	N	Home range model	Reference
Females				
Total (Klickitat)	21.9 <u>+</u> 2.7	12	$H_{\mathrm{ref}}^{}\mathrm{b}}$	Linders (2000)
Total (Klickitat)	17.7 <u>+</u> 1.5	31	$\rm H_{LSCV}{}^{c}$	Vander Haegen ^d
Total (Okanogan)	49.4 <u>+</u> 7.0	8	$\rm H_{LSCV}{}^{c}$	Gregory (2005)
Total (Okanogan)	75.2 <u>+</u> 11.2	8	$H_{ref}{}^{b}$	Gregory (2005)
Males				
Total (Klickitat)	73.9 <u>+</u> 16.9	9	$H_{ m ref}^{\ \ b}$	Linders (2000)
Total (Okanogan)	281.0 <u>+</u> 25.6	4	$\mathrm{H_{ref}}^{\mathrm{b}}$	Gregory (2005)
Total (Okanogan)	142.0 <u>+</u> 15.0	4	${ m H_{LSCV}}^{ m c}$	Gregory (2005)

^a Total home range was defined as including all movements for an individual squirrel.

The home ranges of western gray squirrels in Washington differ from those in Oregon and California in size, degree of overlap and the degree of size difference between sexes. Home range sizes in Washington were significantly larger than those in Oregon and California (Table 3), and are among the largest reported for a North American tree squirrel (Linders 2000, Gregory 2005). Home range size has been found to vary by location, but its estimation is sensitive to sample size and analysis methods. Most studies of western gray squirrels report small seasonal home ranges (<5 ha [12.4 ac]) based on a few individuals (Ingles 1947, Cross 1969, Asserson 1974, Barnum 1975, Gilman 1986, Foster 1992). Gilman (1986) found that mean within-sex overlap among western gray squirrel home ranges was 13% for females and 26.9% for males; average overlap among all animals was 24.1% (100% minimum convex polygon).

Washington females occupied nearly exclusive home ranges (Linders 2000, Gregory 2005). Within-sex home range overlap in Klickitat County was lower among females than among males (4.7% vs. 15.1%, 95% minimum convex polygon), and averaged 11% among all animals (Linders 2000, *in* Gregory 2005). Home range overlap was slightly higher in the Okanogan, averaging 15.8% for all animals; within-sex

 $^{^{\}mathrm{b}}H_{\mathrm{ref}} = 95\%$ fixed kernal home range with reference bandwidth smoothing parameter used in home range software.

^cH_{LSCV} = 95% fixed kernal home range with least-squires cross validation smoothing parameter.

^dVander Haegen (pers.comm.), in Gregory (2005).

overlap of female home ranges (7.0%) seemed to be lower than in males (16.5%), but the difference was not significant, possibly due to low sample sizes (Gregory 2005).

The large size of western gray squirrel home ranges in Washington compared to Oregon and California suggest poor habitat quality and low population density (Cross 1969, Don 1983). A large home range increases energy expenditure and exposure to risk, which can reduce fitness and survival (Wauters and Dhondt 1992). Cross (1969) reported larger home ranges in areas with more marginal and unsuitable habitat than in areas with higher quality habitat. Home range size also varies with age, with young animals generally using smaller home ranges than older ones (Cross 1969, Foster 1992, Linders 2000).

Table 3. Comparison of total ^a, winter, and summer 100% minimum convex polygon home range estimates of western gray squirrels from Klickitat (Linders et al. 2004), and Okanogan counties (Gregory

2005). Washington vs	s, those from (Oregon and California.

	W	ashington				
	Mean (l	Mean (ha) <u>+</u> SE		Mean (ha) <u>+</u> SE		P .c
Females						
Total	31.6 <u>+</u> 4.7	(Klickitat)	12	$9.1 \pm 3.3^{d, e}$	6	< 0.01
Total	51.8 <u>+</u> 9.5	(Okanogan)	8			
Winter	15.4 <u>+</u> 3.2	(Klickitat)	7	1.8 ± 0.5^{d}	4	< 0.01
Summer	19.5 <u>+</u> 2.8	(Klickitat)	11	$3.9 \pm 1.1^{d,f}$	7	< 0.001
Summer	35.5 <u>+</u> 8.0	(Okanogan)	7			
Males						
Total	115.9 <u>+</u> 25.8	(Klickitat)	9	14.8 ± 2.8^{d}	5	< 0.01
				$4.4 \pm 0.5^{\rm e}$	4	< 0.01
Total	255.5 <u>+</u> 32.1	(Okanogan)	4			
Winter	30.2 <u>+</u> 10.4	(Klickitat)	5	2.9 ± 0.3^{d}	3	0.07
Summer	37.8 <u>+</u> 6.6	(Klickitat)	6	4.8 ± 0.6^{d}	6	< 0.01
				2.9 ± 0.2^{f}	5	< 0.01
Summer	85.7 <u>+</u> 10.7	(Okanogan)	4			

^a Total home range was defined as including all movements for an individual squirrel.

Dispersal and Seasonal Movements

Squirrels may disperse permanently in search of a home range, or seasonally in search of good foraging or nesting sites. In Klickitat County, twenty percent of 30 radio-tagged juvenile squirrels dispersed off of the study area where they were captured in their first autumn (Vander Haegen et al. 2005). Mean dispersal distance was $2,862 \text{ m} \pm 213 \text{ (SD, N} = 6)$ although it was unclear if these measures represented final dispersal distances; 5 of the 6 dispersing animals died or disappeared (probable radio failure) within months of dispersing.

Western gray squirrels may shift their location in response to the seasonal availability of acorns, pine nuts and other foods or to take advantage of breeding opportunities (M. Linders, pers. obs.). An adult female squirrel in Klickitat County shifted her home range >600 m within 1 month of capture to an area which

^b Data are combined for females in Oregon and California but not for males due to significant differences in home range size between studies.

^c P-values from Mann-Whitney tests.

^d Cross (1969), Oregon.

e Foster (1992), Oregon.

f Gilman (1986), California.

had been vacated by another squirrel; a month later, she moved a similar distance before disappearing. She was relocated 6 months later in a patch of ponderosa pine at the bottom of a canyon 4 km (2.5 mi) away. The following spring she returned to the top of the canyon to raise a litter of young. In winter, she returned to the canyon bottom when radio contact was lost (M. Vander Haegen, pers. comm.).

Breeding females generally reduce their movements during the mating season to remain closer to the maternal nest, while males travel farther in search of females (Don 1983, Gurnell 1987, Linders 2000). In Klickitat County, females often established maternal dens on open oak slopes away from core areas, but returned to core areas to forage (Linders 2000). Males often traveled up to 1.7 km (1.1 mi) between successive locations, and sometimes moved >5 km a day in search of females (Cross 1969, Linders 2000.).

HABITAT REQUIREMENTS

Forest Types

The western gray squirrel inhabits mast-producing conifer-hardwood forest types throughout its range. In Washington, western gray squirrels are associated with transitional forests of mature Oregon white oak, ponderosa pine, Douglas-fir and various riparian tree species. While the majority of these habitats contain trees of the pine and oak genera, the presence of both is not essential. High tree species diversity is a common component of western gray squirrel habitat and contributes to habitat quality (Ryan and Carey 1995b, Linders 2000). Mixed deciduous-conifer habitat types are naturally fragmented by slope, aspect, and elevation, creating a mosaic of habitats that vary in their suitability as western gray squirrel habitat. Habitat quality in Washington is thought to be relatively poor compared to other parts of the species' range due to a lower number of large-seeded, mast-bearing tree species (Linders et al. 2004).

The specific composition and structure of habitat is distinct in each of the three geographic regions occupied by squirrels in Washington. In the Puget Trough, western gray squirrels occur in oak-conifer ecotones between upland Douglas-fir forests and prairies. These areas consist primarily of Oregon white oak and Douglas-fir, but may include Oregon ash (*Fraxinus latifolia*), bitter cherry (*Prunus emarginata*), cascara (*Rhamnus purshiana*), and bigleaf maple (*Acer macrophylum*). These ecotones are interspersed among forests of western hemlock (*Tsuga heterophylla*), lodgepole pine (*P. contorta*), and western white pine (*P. monticola*; Franklin and Dyrness 1988). Suppression of fires since European settlement has allowed the encroachment of Douglas-fir into oak savannah and many prairie areas and reduced the extent of pine forests, particularly around Fort Lewis (Foster 1997). Prominent shrub species include Indian plum (*Oemleria cerasiformes*), snowberry (*Symphoricarpos albus*), Oregon grape (*Berberis aquifolium*), and hazelnut (*Corylus cornuta*). Scot's broom (*Cytisus scoparius*) is an invasive exotic prominent in the Puget Trough that degrades habitat quality for western gray squirrels (Ryan and Carey 1995b).

In the Klickitat region, habitat for western gray squirrels occurs where oak woodlands and pine forests converge. Squirrels are associated with stands of Oregon white oak, ponderosa pine, Douglas-fir, and riparian areas that include bigleaf maple, Oregon ash, black cottonwood (*Populus trichocarpa*), quaking aspen (*Populus tremuloides*) and some introduced nut-bearing trees. Understory shrubs include hazelnut, vine maple (*Acer circinatum*), snowberry, oceanspray (*Holodiscus discolor*), poison oak (*Toxicodendron diversilobum*), and bitterbrush (*Purshia tridentata*).

Western gray squirrels in the Okanogan use stands of ponderosa pine and Douglas-fir black and adjacent riparian cottonwoods (Bartels 1995, Gregory 2005). Gregory (2005) studied western gray squirrels in

forest of ponderosa pine/bitterbrush (*Purshia tridentata*) and ponderosa pine/bitterbrush-snowbrush (*Ceonothus velutinus*) associations described by Franklin and Dyrness (1988). Common mast-producing species include Douglas maple (*Acer douglasii*), vine maple, bigleaf maple, hazelnut, oceanspray, blue elderberry (*Sambucus cerulea*), huckleberry (*Vaccinium* spp.), snowberry and serviceberry (*Amelanchier alnifolia*). Western gray squirrels also use English walnut (*Juglans* spp.) groves in some locations (Barnum 1975).

Stand Characteristics

Optimal western gray squirrel habitat consists of conifer-dominated stands of large diameter, mast-producing trees usually of pine and oak. Western gray squirrels have been found to select mixed conifer/deciduous stands that are conifer-dominated (55–77%) as measured by both canopy cover and stem density (Byrne 1979, Hall 1980, Gilman 1986, Ryan and Carey 1995b, Linders 2000, Gregory 2005). A diversity of tree species, and in most areas the presence of oak, were also important habitat components. To meet basic requirements, this habitat must provide nuts, seeds, and fungi, an interconnected canopy for arboreal travel and escape, and protected locations for nesting, foraging, and reproduction (Gilman 1986, Foster 1992, Ryan and Carey 1995b). In some cases these needs may be met by traveling between different stand types to take advantage of seasonally available foods.

In Washington, western gray squirrel stand characteristics have been studied in the Puget Trough (Ryan and Carey 1995a), Klickitat (Linders 2000), and Okanogan (Gregory 2005) regions. On the Fort Lewis Military Reservation in the Puget Trough, western gray squirrel presence was positively correlated with mixed oak-conifer stands >8 ha (19.8 ac) in size that were \leq 600 m from water. Squirrels favored mixed stands over pure oak stands and stands containing a greater abundance and diversity of food-bearing trees and shrubs (Ryan and Carey 1995a). High-use stands had significantly more basal area in Douglas-fir, more young oak trees, lower average ground cover, and more coarse woody debris. Bowles (1921) noted that western gray squirrel habitat in the Puget Trough was relatively free of shrubby undergrowth. Ryan and Carey (1995b) reported that high-use stands had lower average shrub cover than low-use stands (41.9 vs. 50%; n = 26), although differences were not significant.

In Klickitat County, western gray squirrels favored conifer-dominated stands over mixed oak-conifer and pure oak stands at the home range scale (Linders 2000). Site characteristics where western gray squirrels were observed typically had a pine overstory with an open understory. Vegetation descriptions were collected at 1,872 locations where both radio-collared and uncollared squirrels were observed in Klickitat County. Stands used most often by western gray squirrels were dominated by a multi-layered canopy of ponderosa pine that had an upper canopy layer taller than 14 m (46 ft) and a sparse understory of oak with little or no shrub cover or other ground vegetation. Pine was the most frequently used tree for nesting, foraging, and cover (Linders 2000).

Squirrels on the Klickitat study area selected for moderate conifer (25–75% canopy cover) at the home range scale and for moderate and dense (>75% canopy cover) conifer (>75% conifer) cover-types at the 80% core area scale. These cover types were favored over sparse conifer (<25% canopy cover), pure oak (>75% oak) and mixed oak-conifer cover-types at all levels of canopy cover (Linders 2000). Selection for the conifer cover-type differs from Ryan and Carey (1995b), and Gilman's (1986) California study in which western gray squirrels favored a mixed oak-conifer cover type (60% knobcone pine, 40% black oak). In Washington, ponderosa pine might provide a more reliable food supply and more complete cover than the lower-growing Oregon white oak (Linders 2000). Six pregnant and lactating females in Washington also showed heavy use of the moderate density oak cover type, where oak cavities provide good maternal nest sites (Linders 2000).

Stand characteristics in nest and core areas used by western gray squirrels in Klickitat County were nearly identical (Table 4). Core areas were defined by the 65% fixed kernel contour of their home range. Nest plots (n = 100) had larger diameter pines than core area plots (n = 88), while core plots had more small pines (Linders 2000). Sites with more large-diameter trees may be an important factor in improving reproductive fitness, because large trees provide more food and better cover than small trees (Patton et al. 1985, Dodd et al. 1998), and are more likely to provide nest cavities as well.

Table 4. Stand density and tree diameter (mean dbh^a \pm SE) on western gray squirrel nest plots and core area plots in Klickitat County, Washington, 1998–1999 (Linders 2000).

Stand characteristics	Nest plots $(n = 100)$	Core area ^b plots (n = 88)
Number of trees/ha ^c	474 <u>+</u> 21	583 <u>+</u> 24
Number of pines/had	330 <u>+</u> 22	406 <u>+</u> 25
Number of oaks/had	110 <u>+</u> 9	144 <u>+</u> 12
Number of firs/ha	34 <u>+</u> 8	33 <u>+</u> 8
Mean dbh (cm) ^e	24.2 ± 0.2	23.0 ± 0.2
Mean dbh pine (cm) ^e	25.6 <u>+</u> 0.3	24.3 <u>+</u> 0.2
Mean dbh oak (cm)	17.8 ± 0.3	17.4 <u>+</u> 0.3
Mean dbh fir (cm)	31.7 <u>+</u> 1.1	31.2 <u>+</u> 1.1

^aDbh = tree diameter at breast height.

Table 5. Basal area, tree density and proportion of trees by genera in stands used by western gray squirrels in California, Oregon, and Washington.

Habitat	Site	N^a	BA ^a m ² /ha	Trees /ha	Pine %	Oak %	D-fir %	Other %	Reference
GENERAL ^b									
Core areas	WA	88	26.3	583	69.6	23.2	7.2	0.0	Linders (2000)
High use	WA	18	27.0	244	0.0	34.1	53.3	12.6 ^c	Ryan & Carey (1995b)
Moderate use	WA	12	22.2	217	0.0	43.6	51.9	4.5	Ryan & Carey (1995b)
Low/no use ^d	WA	26	16.2	215	0.0	52.5	43.0	4.8	Ryan & Carey (1995b)
Mixed conifer	CA	10	34.0^{c}	349	26.4	25.2	34.4	14.0	Hall (1980)
Ponderosa pine	CA	10	34.0^{c}	403	85.1	7.9	5. 0	2.0	Hall (1980)
Knobcone pine	CA	10	85.0°	843	40.3	51.5	0.0	8.2	Hall (1980)
NESTING									
Nest sites	WA	100	23.8	474	69.6	24.7	5.7	0.0	Linders (2000)
Nest sites	WA	50	27.2						Gregory (2005)
Nest sites	OR	21	-	983	54.9	26.4	9.5	0.4	Foster(1992)

^a N is number of plots; BA is basal area.

^bCore area is defined by the 65% fixed kernel contour of their home range.

^cSignificantly different at P < 0.01.

^dSignificantly different at P < 0.05.

^eSignificantly different at P < 0.001.

^b General habitats from Hall (1980) are in order of decreasing habitat quality based on squirrel density; general habitats from Ryan and Carey (1995b) are in order of decreasing habitat quality based on squirrel sightings.

^c Includes western red cedar (*Thuja plicata*).

^d Western gray squirrels were not observed using these stands.

^e Basal area from Hall (1980) ± 1 percent.

f Includes 45.4% redwood (Sequoia sempervirens).

Mean basal area was 26.3 m²/ha in core areas and 23.8 m²/ha in nest sites in Klickitat County (Linders 2000). Higher basal area may be correlated with increasing habitat quality for western gray squirrels (Linders 2000), up to a point where competition reduces the health of trees and affects mast production. Nest site selection and the greater mast associated with larger trees suggest that the high basal area of high quality habitat would be made up primarily of large trees rather than a high density of small diameter trees. The average basal area reported from squirrel home ranges in Klickitat County were lower than those reported from California (Table 5).

Measures of canopy cover, ground cover, coarse woody debris, and stand density were similar between nest and core plots (Linders 2000). These were combined to form one set of values that characterize western gray squirrel "primary" areas, or those parts of the home range where squirrels spend the majority of their time foraging and nesting (Table 6). Linders (2000) found that the ground at squirrel sites in Klickitat County averaged >75% forest litter with little ground vegetation of any kind. Ground vegetation generally decreases with increasing canopy cover and an open understory may allow squirrels to better avoid danger while on the ground. Higher canopy cover is also positively associated with higher production of hypogeous fungi (Lehmkuhl et al. 2004), an important food of western gray squirrels. Gregory (2005) sampled habitat around nest sites in a 1,300 ha study area in the Black Canyon watershed in the Okanogan, where western gray squirrel populations exist beyond the range of Oregon white oak. The likelihood of a site being chosen for nesting increased with basal area, dbh, and increasing species diversity. The average basal area of 50 nest stands was 27 m²/ha, twice that of control stands, and mean canopy cover was 45% (Gregory 2005).

Table 6. Measures of canopy cover, ground cover, stand composition and coarse woody debris on western gray squirrel primary areas (combined nest and core area plots) in Klickitat County, Washington (Linders 2000).

Stand characteristics	Mean \pm SE (n = 302)
CANOPY COVER	
% Cover in pine	32 <u>+</u> 1.1
% Cover in oak	16 <u>+</u> 0.9
% Cover in fir	7 <u>+</u> 1.0
% Total cover	54 <u>+</u> 1.1
Average # crowns ^a	2.9 <u>+</u> 0.1
PERCENT GROUND COVER	
Litter	75.6 ± 1.0
Shrubs	7.5 <u>+</u> 0.6
Grass	6.8 <u>+</u> 0.7
Moss	3.9 <u>+</u> 0.4
Forbs, ferns, seedlings, rock, bare	5.1 ^b
STAND DENSITY AND DECAY	
Sapling density (#/ha)	126 <u>+</u> 7
Basal area (m²/ha)	25.4 ± 4.6
Coarse woody debris class I (tons/ha)	5.02 <u>+</u> 0.37
Coarse woody debris class II (tons/ha)	3.04 <u>+</u> 0.26

^a Average number of crowns interlocking random overstory trees.

 $^{^{\}rm b}$ Forbs, ferns, seedlings, rock, and bare ground have been combined; see Linders (2000) for % .

Nest trees

Western gray squirrels frequently nest in conifer trees that are >40 cm (15.8 in) in dbh, with dominant or codominant crowns, a marginal or interior stand position, (Byrne 1979, Foster 1992, Linders 2000, Gregory 2005). Cavities in oaks, cottonwoods, or alder are often used for natal nests when available (Bartels 2000, Linders 2000, Gregory 2005). Most nest trees have crowns that interlock with a few surrounding trees providing means of arboreal travel. Nest tree characteristics are similar across the range of the western gray squirrel (Byrne 1979, Gilman 1986, Foster 1992)

In Klickitat County, western gray squirrels nested in large conifers more often than expected based on the size and composition of trees in surrounding stands. Of 263 active nest trees, 72% were pine, 16% were fir and 12% were oak (Linders 2000). Nest trees did not reflect the composition of the surrounding canopies. Pine and fir were used more than expected for nesting, while oak was used less than expected. The mean dbh of 110 nest trees measured was 40.3 + 1.3 cm for pine (range = 15.6 - 77.7; n = 79); 46.3 +4.1 cm for oak (range = 24.5–65.3; n = 11; cavities only); and 47.7 ± 2.8 cm for fir (range = 19.1–62.4; n = 20) [means: pine = 15.9 in; oak = 18.2 in; fir = 18.8 in]. All species of nest trees had significantly larger mean stem diameters than trees in surrounding plots. Most nest trees (103 of 112) had crowns that were codominant (73%), or dominant (19%) in the nest stand. None of the 112 nests had crowns that were isolated. Squirrels selected trees in the interior (56%) or at the edge (26%) of a stand. Twenty nest trees had an isolated stand position (i.e. were open grown), but still had crowns that connected with other trees. Of the 20, six were oaks with cavities used as maternal dens; the 14 remaining trees were a mix of species, and 10 were used by females believed to be pregnant or lactating at the time (Linders 2000). The mean number of tree crowns interlocking with nest trees was 4.1 ± 0.2 and was significantly greater than found at random trees in surrounding plots (2.9 ± 0.1) . Only 29% of nest trees had a structural deformity at the nest; these were most often broken or dead tops of conifers or cavities in oaks.

In Okanogan County, most of 64 active nests were in ponderosa pine (81%) or Douglas-fir (16%) (Gregory 2005). Of 89 nests found by Bartels (2000), 63% were in Douglas-fir, 31% were in ponderosa pine, and 3% were in black cottonwood. Gregory (2005) reported that the mean number of crowns interlocking with nest trees was 2.7, and the mean dbh was 45 ± 1.8 cm (range 22-84, n = 50). Nest trees had greater dbh and connectivity values than control trees, and half (25/50) exhibited brooms associated with mistletoe infections, compared to 7% for control trees. Nest trees exhibited less connectivity than in Klickitat County; many nest trees were too far from surrounding trees to allow arboreal travel, and individuals were observed traveling on the ground. Of 11 natal nests, 3 had no canopy connection with surrounding trees, and 3 connected with only 1 other tree (Gregory 2005).

Proximity to water. Western gray squirrels may prefer to have a year-round source of fresh drinking water (Foster 1992). In the Puget Trough, this species has been found to select forested stands within 600 m of permanent water (Ryan and Carey 1995b). In Okanogan County Gregory (2005) reported that nests were an average of 582 m (range 20-1,230) from perennial water, and it did not seem to be an important variable. In Wasco County, Oregon, Foster (1992) found that nest trees were usually within 180 m of water. While the literature suggests that squirrels may have the ability to exist for long periods without water (Keith 1965), this has not been studied for the western gray squirrel. Most radio-collared squirrels in Klickitat County very rarely visited a water source (M. Linders, pers. obs.).

Foraging habitat and factors affecting food availability

Food supply is the most important factor regulating tree squirrel populations (Gurnell 1987), so optimal habitat for western grays squirrels would provide an abundance of acorns, pine seeds, and hypogeous fungi. The presence of a diversity of other seeds and fruits, such as maples, hazelnuts, Oregon ash, serviceberry, and Indian plum, may help to provide a more stable food supply over time. Large diameter trees generally produce more seeds or acorns, while an interconnected canopy provides for arboreal travel and security for squirrels. Factors affecting fungi, acorn, and seed production include stand density, understory competition, soil moisture and fertility, and fire.

Oregon white oaks do not produce large acorn crops every year, but productive acorn years benefit squirrel populations, and acorns are an important resource for most populations. Anecdotal information suggests that years with heavy acorn crops are followed by one or more poor years, and that productivity is somewhat synchronized across the region (Peter and Harrington 2002). Acorn production is affected by competition, moisture, tree age, and fire history. Oregon white oaks are extremely slow-growing and do not produce acorns until at least 20 years old and maximum productivity is not achieved until 80 years of age (Peter and Harrington 2002). Oregon white oak produce acorns mostly on branch tips exposed to full sun. Peter and Harrington (2002) noted that higher basal area and percent crown contact reduced acorn production. Open-grown trees are better acorn producers than crowded trees, but it is not known what level of stand density would produce the most acorns per unit area (Peter and Harrington 2002). However, higher canopy cover is positively associated with higher production of hypogeous fungi (Lehmkuhl et al. 2004), another important food of western gray squirrels. Ideal foraging habitat for western gray squirrels in mixed oak-conifer may reflect a balance between open conditions that create productive trees, while providing enough crown contact to allow arboreal travel and high enough canopy closure for some security from avian predators.

Pine seeds may be the most reliable food for squirrel populations in the Klickitat and Okanogan regions. Tree diameter is positively associated with the frequency and size of cone crops in ponderosa pine and it is considered the most important determinant at the level of the individual tree (Krannitz and Duralia 2004). In a 16-year California study, all ponderosa pines over 26 in dbh (66 cm; dbh = diameter at breast height) produced at least some cones, whereas only 13% of trees in the 3.6–7.9 in (9.1–19.1 cm) range produced cones during that period. Most trees \geq 20 in dbh (>90%) produced cones at least once during the study and only trees \geq 20 in (51 cm) produced crops of \geq 500 cones (Fowells and Schubert 1956). In general, each 10-in (25 cm) increase in diameter resulted in a doubling of the cone crop, with 38-in (97-cm) trees producing an average of 200 cones per tree (Fowells and Schubert 1956). The frequency of cone production increased with tree diameter up to around 32 in (80 cm), where it leveled off (Krannitz and Duralia 2004).

Crown dominance also plays a role in seed production of ponderosa pine (Krannitz and Duralia 2004). In California, ponderosa pines with a dominant crown position produced 99% of the cones over a 16-yr period (Fowells and Schubert 1956), a relationship attributed to increased leaf mass (Krannitz and Duralia 2004). Not all dominant trees were good producers, however, and a relationship between cone production, crown size and vigor did not emerge until analysis was restricted to trees that produced at least 500 cones. On average, dominant trees with diameters between 7.6 and 11.5 in (19.3–29.2 cm) produced cones only once, but trees >24 in (61 cm) produced cones 10 times (Fowells and Schubert 1956). In general, basal area and stem density are negatively associated with seed production (Krannitz and Duralia 2004); "open" stands produced nearly 3 times as many cones per tree as "dense" stands (Pearson 1912). No data are available on the relationship between numbers of cones per acre for dense

stands vs. open stands, but Fowells and Schubert (1956) found a linear relationship between number of seeds per acre and volume of trees having isolated or dominant crowns comprising at least 65% of total tree height, and good to moderate vigor. Understory competition affects cone production by reducing diameter growth and vigor of trees (Krannitz and Duralia 2004).

POPULATION STATUS

California

Western gray squirrel numbers in California have varied dramatically over the past 150 years. In the mid-1800s, unregulated market hunting significantly impacted squirrel populations (CDFG 2000). Hunting seasons became regulated locally in the late 1800s, but did not come under state control until 1895. The western gray squirrel was removed from the list of game animals in 1923 due to extreme reductions in its numbers and hunting seasons remained closed until 1946 (Ingles 1947). The number of western gray squirrels taken annually by hunters increased from 40,300 in 1954 to 251,000 in 1971 (Asserson 1974). Hunting mortality for western gray squirrels in 1998 was estimated at 72,558 squirrels including crippling loss (CDFG 2000).

In the past, biologists from the California Department of Fish and Game conducted line transect surveys for tree squirrels in the summer, and hunter bag checks in the fall to estimate squirrel abundance and assess overall health. No formal western gray squirrel surveys or hunter bag checks are currently conducted in California (P. Lauridson, pers. comm.). The spring breeding population of western gray squirrels was estimated at 18 million (range 6–30 million) in 1999 (CDFG 2000).

Oregon

The western gray squirrel is more common in Oregon than in Washington, but has shown signs of decline in recent decades, particularly in the northern portion of the state. A 1969 report estimated that 5,400 hunters of big game or game birds killed 21,760 squirrels that year (Oregon Game Division Annual Report 1969, *in* Verts and Carraway 1998). Oregon State Game Commission data showed that by 1981 hunter numbers had more than doubled and hunter take had increased to 50,524, while the area thought to be occupied by western gray squirrels declined by >28% (Verts and Carraway 1998). As in California, the Oregon Department of Fish and Wildlife does not conduct surveys to monitor population trends of western gray squirrels. A study of western gray squirrels in the Columbia River Gorge area of Oregon opposite Klickitat County, Washington documented a population decline between 1983 and 1987 (Foster 1992). Squirrel sighting data collected during annual spring deer surveys over the past 40 years suggest that western gray squirrels in southern Oregon have been declining gradually over time (M. Wolfer, pers. comm.).

Washington: Past

Little information is available on historical population levels of the western gray squirrel in Washington. In 1805, Lewis and Clark noted that robes made from western gray squirrel pelts were worn by indigenous people in the Columbia River Gorge (Thwaites 1904), suggesting that squirrels occurred in reasonable numbers.

Western gray squirrels in the southern Puget Trough were considered uncommon during the late 1800s due to hunting pressure (Bowles 1921). Until 1933, county governments regulated hunting, and seasons

were often long and bag limits were rarely set (Appendix B). Changes in the location and timing of hunting seasons suggest that tree squirrel populations were not very stable. Bowles (1921) described an immense increase in western gray squirrels in Pierce County, Washington, between 1896 and 1920 that he attributed to reduced hunting pressure and an expansion of forests into Puget Sound prairies. Both Bowles (1921) and Couch (1926) described the species as common in the Pierce County area, and bark stripping by squirrels for food resulted in significant damage to trees. Western gray squirrels were frequently seen in Tacoma in 1941 (Flahaut 1941), and were more common in Pierce County than in the Klickitat (Booth 1947).

Okanogan County opened a hunting season for gray squirrels in 1928. However, western gray squirrels apparently were not abundant because the season was closed in 1929. J. Patterson (*in* Stream 1993) indicated that the western gray squirrel expanded its range north along the Okanogan River during the 1940s, when walnut trees planted by settlers between 1915 and 1920 came of age. Hard winters and indiscriminate shooting may have prevented the population from increasing during the 1960s (Stream 1993; WDFW files).

In 1938, western gray squirrels were common in the oaks along Highway 12 in Yakima County (Scheffer 1957). Booth (1947) described them as uncommon in the southern Cascade Mountains. Squirrels were frequently sighted near Ahtanum and Cowiche Creeks, and less commonly along Oak Creek in Yakima County. An outbreak of mange decimated squirrels in this area by 1950 and they never recovered (Gaulke and Gaulke 1984, Stream 1993).

In 1939, H. Orcutt reported that past hunting had "reduced numbers severely" in the area around Dryden, southeast of Leavenworth, Chelan County (Scheffer 1957), and eastside hunting was restricted to Klickitat County. Lauckart (1970) mentions a severe die-off in the early 1940s that he attributed to mange. By the late 1940s, western gray squirrels had again become scarce and were seldom seen across much of their Washington range (Booth 1947). Fall seasons were permitted intermittently until 1943 and have remained closed since that time, except for a localized control hunt in Pierce and Thurston counties in 1949 and 1950 (Appendix B).

In 1970, the species was described as most numerous in oak woods, but spotty and scarce elsewhere in its range (Larrison 1970). It was also included in a brochure on rare mammals of Washington, where its changing status is briefly described (Lauckhart 1970). D. Morrison (pers. comm.) remembers seeing western gray squirrels on the Klickitat Wildlife Area when he started work there in 1973. He considered them uncommon and felt numbers had remained stable on the Wildlife Area since that time. Records indicate that this species was still relatively widely distributed in the southern Puget Trough through the 1970s (Barnum 1975; WDFW data system). Barnum (1975) conducted a limited study on the status and distribution of the western gray squirrel in Washington. During 135 hours of surveys, Barnum visited sites near Twisp, Chelan, Yakima, Goldendale, Vancouver, and the southern Puget Trough, but he did not conduct systematic surveys. He observed only 1 squirrel in the southern Puget Sound area, with all remaining observations located near Goldendale in Klickitat County. Barnum (1975) concluded that western gray squirrels had become increasingly rare, and remaining populations were isolated relicts restricted to a few locations in the State. Western gray squirrels were last observed in southern Thurston County in the late 1970s (WDW 1993).

Rodrick (1986) conducted surveys using baited track stations in the Puget Trough in 1985–1986, and found western gray squirrel sign on just 4 of 26 sites (15%); Fort Lewis appeared to harbor the last remaining squirrels in the Puget Trough. Of 10 historical sites surveyed by Rodrick (1986) in Klickitat County in 1985–1986, only 3 had western gray squirrel sign.

The Washington Department of Game (WDFW) reintroduced 10 western gray squirrels from Oregon to the WDFW Oak Creek Wildlife Area in 1970–1971. In 1984, Gaulke and Gaulke (1984) conducted a population census at Oak Creek. In 125 hours, 39 squirrel sightings were recorded along a two-mile stretch of road and were thought to represent about 10 individuals. No active nest sites were found. This population was believed to be very small and isolated. Western gray squirrels were last observed in the Oak Creek area in 1989 (Stream 1993).

Washington: Present

Surveys conducted from 1994-2004, incidental records, and cumulative negative data indicate that the majority of western gray squirrels currently known in the state are in Klickitat County. Smaller numbers of squirrels are known to occur in Yakima, Chelan, and Okanogan counties and a small remnant population occurs in Pierce County (Fig. 5). The Pierce County population is very small and has declined significantly in the last 10 years. In the Okanogan, western gray squirrels are found around Lake Chelan in Chelan County and in southwestern Okanogan County; their numbers appear to be relatively small, though additional surveys are needed. Some squirrels are known to occur on the Yakama Reservation in Yakima County.

Several historic locations, such as Thurston County, Grays Harbor County, northern Yakima County and central Chelan County, appear to no longer have squirrel populations (Fig. 5, WDFW data system). Evidence of squirrel absence in portions of their historic range is the product of both surveys and the absence of incidental observations. Older squirrel records, in particular, were the result of incidental sightings by staff and other biologists and road kills. There is an absence of incidental records in the last 10 years outside of the 3 known population areas, despite the collective number of people in the field. While difficult to quantify, there are 1000s of staff-days in the field in all parts of the state by hundreds of

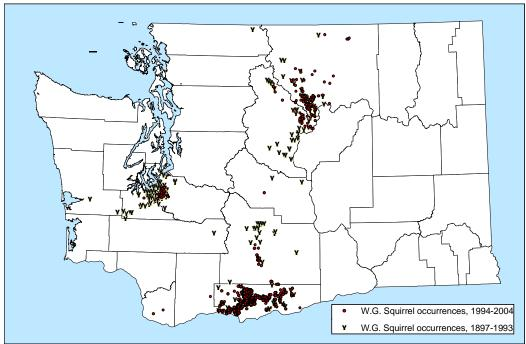


Figure 5. Western gray squirrel occurrences (nests and squirrels) in Washington before 1994, and 1994-2004.

agency staff, foresters, and knowledgeable people each year. Biologists from WDFW, tribal agencies, and non-governmental organizations evaluate forest practice applications throughout the state and most would report sightings of western gray squirrels both inside, and particularly outside, the 3 population areas. Though there are certain areas that deserve additional survey efforts, and pockets of habitat that may contain western gray squirrels, it is likely that the current distribution maps account for the vast majority of western gray squirrels in Washington.

Surveys. Limited surveys conducted prior to the 1990s relied on observation (Barnum 1974), trapping (Barnum 1974, Foster 1992) and baited track plates (Rodrick 1986) and were generally conducted in areas where squirrels were known to occur historically. Western gray squirrels are difficult to observe because of their reclusive nature and limited vocalization and trapping and track plate techniques are not efficient methods in areas with low squirrel density. S. Foster (pers. comm.) developed another technique that could be used over large areas. She determined that, in addition to observations, western gray squirrels could be effectively surveyed by looking for signs of foraging, nest-building, and multiple stick nests concentrated within several acres.

Surveys initiated in the early 1990s represented the first extensive survey and habitat mapping effort for western gray squirrels in Washington. These began with intensive surveys conducted on Fort Lewis in 1992–1993 (Ryan and Carey 1995b) and McChord AFB in Pierce County (TNC & WNHP 1996). Surveys in 1994–1997 focused on western gray squirrel populations in Klickitat County and the Okanogan. The 1992–1997 survey efforts were supplemented in subsequent years by additional surveys on Fort Lewis in 1998–1999 and 2004 (Bayrakci et al. 2001, Fimbel 2004b), and in Okanogan County in 2000 (Bartels 1995, 2000). Numerous sites in Klickitat and adjacent parts of Skamania County were surveyed in response to forest practice applications for logging activities, and in search of study sites from 1998–2003.

During >12,000 hours of surveys in 1994–2002 there were a total of 2,153 detections of squirrels (281) or nests (1,872) (Table 7). Of all detections statewide, 87% occurred in Klickitat County, 12% were in the Okanogan and 1% were in the Puget Trough.

Table 7. Survey effort, survey area, and number of western gray squirrel occurrences (squirrels and nests) in 3 regions of Washington, 1994 to 2002.

Region	Survey hrs ^a	Area (ha)		Occurrence	S		
			Squirrels	Tota	Total		
					n	%	
Klickitat	7,300	25,383 ^b	131	1,734	1,865°	87	
Okanogan	500	10,603	125	136	261	12	
Puget Trough	4,400	[439] ^d	25	2^{e}	27	1^{d}	
Statewide	12,200	36,539	281	1,872	2,153		

^a Minimum estimate; additional surveys occurred in each case but no records are available of the time invested.

Klickitat surveys. Intensive, widespread surveys conducted on both public and private lands between 1994 and 1996 greatly expanded existing knowledge of western gray squirrel distribution in Klickitat County (Rodrick 1999). The 1994 – 96 survey effort had three objectives: (1) to complete oak woodland mapping in Klickitat, Pierce and Yakima counties; (2) develop a suitable habitat landscape model for planning surveys; and (3) to conduct surveys of occupied habitat and suitable habitat of unknown

^bNo area estimate available for Yakima County.

^c Including 19 occurrences in Skamania County and 64 in Yakima County.

^dNo data available on the amount of habitat surveyed on the military bases in Puget Trough.

^eResults between regions are not directly comparable because nests were not systematically recorded by most researchers in the Puget Trough due to potential confusion with eastern gray squirrels; this was not a problem for surveys in the Klickitat and Okanogan areas.

occupancy for the presence of western gray squirrels. The suitable habitat map was developed from 1:12,000 scale aerial photos, taken between 1984 and 1990, using 3 habitat variables: forest cover type, canopy closure, and distance to water. Types mapped for the suitable habitat map were mixed hardwood-conifer stands, oak-dominant and conifer dominant stands that were adjacent to each other, all with >25% canopy cover and within 0.8 km (0.5 mi) of water. The stand scale habitat characteristics were based on a western gray squirrel study in north-central Oregon (Foster 1992), directly south of Klickitat County across the Columbia River. When the pre-1994 western gray squirrel locations were plotted on the Klickitat County suitable habitat map, 95% of the locations fell within the suitable habitat polygon. This supported the use of the map for selecting areas to survey for western gray squirrels.

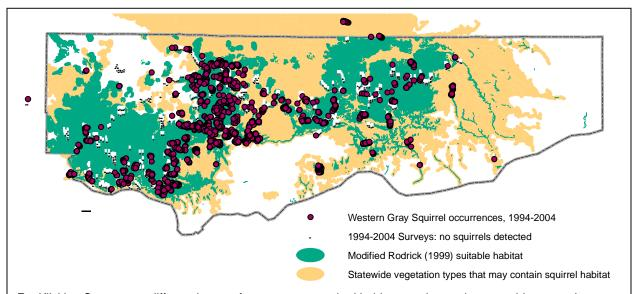
Survey areas in Klickitat County were selected from the suitable habitat map and previous western gray squirrel records. Year one surveys (1994) focused on previously occupied sites, year two on habitat upstream or downstream from occupied sites, and year three on suitable habitat in watersheds that had no known occurrence of western gray squirrels (Rodrick 1999). Surveys were conducted from August through November when foraging, food caching, and nest construction activities produce an abundance of sign (chewed cones, small holes, and green or brown branch clippings), and young-of-the-year attain their independence and move about in search of unoccupied habitat.

Previously occupied areas were surveyed by walking transects through suitable habitat. Transects were parallel to streams and extended up to 1 mile linear distance on either side of a squirrel location if the habitat appeared to be suitable. Parallel transects were walked 300 ft (90 m) apart and out to 1,000 ft (305 m) if suitable habitat extended that far from the stream. In 1995–1996, areas of habitat with unknown squirrel use were surveyed and reported by 1/4 1/4 section (16 ha, 40 acre) blocks (Rodrick 1999). This size was comparable to a squirrel's average annual home range known at the time (Cross 1969). All survey efforts were combined and reported by 1/4 1/4 section.

Agency and industry personnel and volunteers from non-governmental organizations conducted surveys (Figure 6). Cooperators included The Nature Conservancy, the Columbia Gorge Chapter of the Audubon Society, Champion International, Inc., Boise Cascade Corporation, the Washington Department of Natural Resources, and the Yakama Nation. The 1994-96 surveys found western gray squirrels and/or signs of their presence in 22 watershed administrative units, up from 12 known previously. In limited surveys prior to 1994, squirrels had been recorded in 68 1/4 1/4 sections; after the 1994–1996 surveys, squirrels were known to occur in 476 1/4 1/4 sections, a 7-fold increase in known occupied area (Rodrick 1999).

Even though some specific historic sites were no longer occupied, all watersheds known to be occupied prior to 1994 were still occupied by western gray squirrels during 1994–1996. More limited surveys continued from 1998 through 2002 as part of research activities and in response to forest practice applications. A total of 712 western gray squirrel surveys were conducted in Klickitat County and adjacent parts of Skamania County from 1994 to 2002 (WDFW data system). In 2002–2003, 11 sites in Klickitat County that were occupied by squirrels between 1995 and 1998 were resurveyed to determine if squirrels were still present. All sites continued to be occupied, but with some changes in the number of active or total number of nests. The number of active nests increased at 8 sites, decreased at 2 and remained the same at one. The number of total nests increased at three sites, decreased at seven, and remained the same at one. The number of nests present can be affected by changes in population size and severe winter weather.

These surveys helped to delineate a more complete picture of western gray squirrel distribution in Klickitat County (Fig. 6). Western gray squirrels occur in small, scattered groups on the Yakama



For Klickitat County, two different layers of western gray squirrel habitat are shown: the statewide vegetation types that may contain squirrel habitat (light shading), and a finer resolution of suitable habitat (dark shading) that was developed specifically for Klickitat County survey planning. The map of suitable western grays squirrel habitat created for 1994-96 squirrel surveys (Rodrick 1999), was modified in 2002 based on new information and data layers. The revision omitted an association with water and excluded sparse forest cover types (≤25% canopy cover), and used data from the Washington GAP analysis (Cassidy 1997) to exclude forest types with minimal amounts of ponderosa pine (Grand Fir and Subalpine Fir vegetation zones and land cover coded as mixed-seral or early-seral Douglas-fir).

Figure 6. Results of western gray squirrel surveys in Klickitat County, 1994-2004.

Reservation in Yakima County. Surveys conducted in 1995 and 1998 found squirrels and/or nests on at least 10 sites in canyons and riparian areas in the central portion of the Reservation.

Okanogan. A total of 261 occurrences (125 squirrels and 136 nests) were reported in the Okanogan from 1994-2004 (Table 6, Fig. 7). Many occurred on the north shore of Lake Chelan and in southwestern Okanogan County, particularly along French Creek, McFarland Creek, Squaw Creek, Black Canyon Creek, and Alta Lake. During 1995–1996, apparently suitable western gray squirrel habitat was sampled in a total of 69 sections with positive observations in 32 sections (46%) and negative results in 37 sections (54%). Survey areas were selected based on a search image of occupied western gray squirrel habitat that typically included riparian draws with mixed hardwoods including black cottonwood, aspen, Douglas maple, mountain ash, and ponderosa pine (P. Bartels pers. comm., in Rodrick 1999). The limited survey effort in 1995–1996 resulted in a 50% increase in 1/4 1/4 sections known to have western gray squirrels, including 2 new watersheds. One watershed where western gray squirrels had been found prior to 1994 was not surveyed during 1995-1996. From 1995 to 1997, 380 hours of surveys were conducted in the Methow Valley (Bartels 1995, WDFW data). Prior to 1995, no systematic surveys were conducted in the Okanogan and squirrels had been recorded in 20 sections in Okanogan County. Ninety-five nests and 41 squirrels were observed, including 3 road-killed squirrels. Interviews with residents in 1995 found that those in the upper Methow Valley believed that western gray squirrels were in decline, while residents of the lower Methow Valley thought the population had been stable over the previous 15 to 30 years (Bartels 1995).

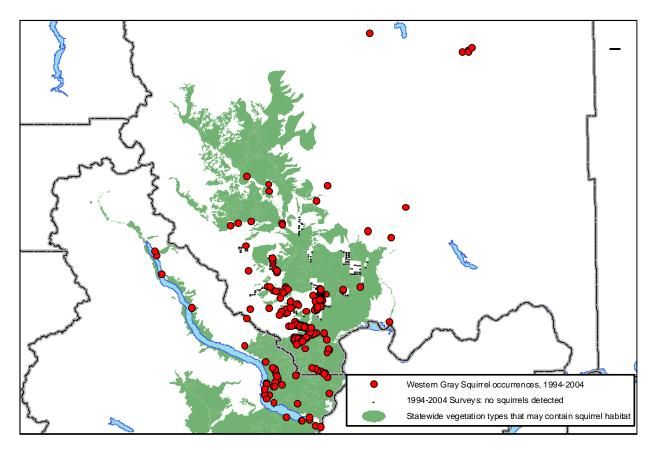


Figure 7. Results of western gray squirrel surveys in Okanogan and Chelan counties, 1994-2004

In the fall of 2000, additional surveys were conducted in Okanogan and Chelan counties. About 80 hours were spent revisiting 8 sites in Okanogan County where 89 nests were recorded in 1995 (Bartels 2000, P. Bartels, pers. comm.). Twenty-three nests, 3 squirrels and 1 road-killed squirrel were observed. Changes in the total number of nests have been correlated with changes in squirrel numbers elsewhere, so the reduction in nests observed in the Okanogan could indicate a decline in this population. Peggy Bartels (pers. comm.) speculated that this might have resulted from a deep and extended snowpack during the severe winter of 1996–1997. However, where detailed descriptions or permanent marking of nest trees is lacking, relocating individual nests can be difficult (Vander Haegen et al. 2003). Chelan County was first surveyed in 2000, when 20 hours of field effort located 7 nests and 4 western gray squirrels, including 1 skin (Bartels 2000) which may have resulted from a raptor kill or illegal shooting (M. Vander Haegen, pers. comm.). Bartels (2000) interviewed 21 residents; several individuals noted an apparent decline in squirrels that year. Gregory (2005) recorded 65 nests and radio collared 12 squirrels in Black Canyon Creek watershed in 2003-2004. National Park Service personnel conducted surveys in the vicinity of Stehekin at the northern end of Lake Chelan in fall 2004. They observed 8 squirrels and 28 nests (R. Kuntz, pers. comm.).

Puget Trough. The Puget Trough western gray squirrel population is now centered on Fort Lewis in Pierce County (Fig. 8), but ranges north into oak-conifer communities on McChord Air Force Base (AFB) (Rolph and Houck 1996, WDFW data system). While western gray squirrels were previously found on adjacent private lands and in Thurston County, only one squirrel sighting has been reported outside the

military bases since 1990 (WDFW data system). WDFW surveys in Thurston County in 1996 failed to identify sign of western gray squirrels during 36 hours of search effort (E. Rodrick, pers. comm.).

Ryan and Carey (1995b) reported 156 western gray squirrel observations during surveys conducted from 1992–1993 on 169 sites on Fort Lewis. Sites were surveyed if they were: >0.1 ha (0.25 ac), had >5 oaks, were outside of developed areas or artillery impact areas, and were <500 m (547 yd) from adjacent conifers. Each stand was completely surveyed three times. Forty-six observations representing at least 38 individuals were made during 328 hours of survey at 30 sites. Fort Lewis personnel made 110 incidental observations, from which researchers estimated an additional 43 squirrels at 14 sites. In total, Ryan and Carey (1995b) reported 81 individual western gray squirrels at 44 oak-conifer sites. This number was low relative to historic, anecdotal accounts (Bowles 1921, Couch 1926). Researchers believed the decline was linked to habitat loss and mortality from motor vehicles (Ryan and Carey 1995b).

Survey efforts on Fort Lewis in 1998–1999 indicated a marked decline from the number of squirrels reported in 1992–1993 (Bayrakçi et al. 2001). A. Stanley (pers. comm.) initiated a behavior study on Fort Lewis, but aborted the study because she was only able to capture 4 squirrels and observe another 6. Bayrakçi et al. (2001) located 5 western gray squirrels during 585 hours of foot surveys in 133 oak-conifer stands in 1998, and no squirrels during 155 hours of foot surveys and 35 hours of simulated squirrel call surveys in 1999. Additionally, western gray squirrels were not observed or captured during 8,002 trap-nights of intensive effort, 259 hours of live-trapping for flying squirrels and 108 hours of visual surveys conducted while trapping other small mammals. Nest locations were not recorded because of the potential for confusion with nests of eastern gray squirrels. Bait stations equipped with motion-sensitive cameras were set for 140 camera days. One western gray squirrel was photographed at a bait station in a ponderosa pine stand adjacent to oaks, bringing the total to 6 squirrels in over 4,000 hours of survey effort. Squirrels were found in less than 4% (5 of 133) of stands surveyed. These results led researchers to believe that the population on Fort Lewis was dangerously low and at high risk of

extinction (Bayrakçi et al. 2001). Nine western gray squirrel sightings were reported in 2002, several of which occurred in areas where habitat enhancements had taken place (D. Clouse, pers. comm.).

In February 2004, personnel from Fort Lewis and The Nature Conservancy (TNC) began monitoring western gray squirrels using hair snag tubes that collect dorsal guard hairs (Fimbel 2004b). Western gray squirrel hair can be readily distinguished from that of other squirrels by its distinct white and dark gray banding pattern. Sixty tubes were placed in oak

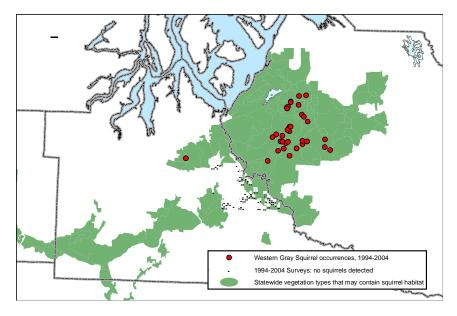


Figure 8. Results of western gray squirrel surveys in the south Puget Sound region, 1994-2004 (does not include survey sites with no detections on Fort Lewis).

conifer woodlands and associated ponderosa pine stands, yielding 20 samples of western gray squirrel hair in 13 different tubes. Thirty-one samples of eastern gray or Douglas' squirrel hair were captured in 21 tubes, one of which also contained western gray squirrel hair.

The number of western gray squirrels remaining on McChord AFB is unknown. TNC conducted surveys in the fall of 1993, with limited efforts in 1994 and 1995 (Rolph and Houck 1996); personnel from McChord AFB surveyed in the fall of 1994. Thirteen western gray squirrels were observed at six sites in 1993. No squirrels were observed in 1994, but two squirrels were observed in 1995 during unrelated fieldwork by TNC staff. Researchers speculated that squirrels were dispersing seasonally from Fort Lewis to McChord AFB to utilize the acorn crops (Rolph and Houck 1996). In July 1999, a western gray squirrel was reported to be occupying a nest box erected for kestrels on McChord AFB (Bayrakci 1999). In 2005, 2 western gray squirrels were observed in Training Area 7 on Fort Lewis, adjacent to McChord AFB; TNC is continuing detection efforts on McChord using hair snag tubes.

A very small population of western gray squirrels may exist in rural Clark County. Tracy Fleming (pers. comm.) reported that western gray squirrels were visiting a feeder near Battle Ground and he indicated that other homeowners had photographed what appeared to be western gray squirrels in the area from Battle Ground, north to Amboy and Chelatchie. These reports may warrant surveys to determine if a population exists, and how many squirrels are present. WDFW biologists were unable to confirm a similar report near Vancouver in 2000 (J. Lewis, pers. comm.).

Statewide population estimate. There are no previous statewide population estimates for western gray squirrels in Washington. Western gray squirrels in Washington are sparsely distributed, secretive and spread over large geographic areas, so it is difficult to accurately estimate their numbers. However, recent research has contributed to the understanding of home range sizes and population structure and provides some basis for calculating a hypothetical estimate. Gregory (2005:38) compared the 95% fixed kernel home range home range estimates between her Okanogan study area and those reported by Linders (2000) in Klickitat County. In Klickitat County, the home range estimate was 74 ha for males and 17 ha for females, and the average non-breeding season overlap between squirrels was about 11%, assuming all squirrels in the area were caught. It may, therefore, require approximately 40 ha to accommodate 1 squirrel through the non-breeding season in the Klickitat region (74 + 17 ha = 91 ha/2 = 45 – 11% overlap). Home ranges in the Okanogan are larger: 142 ha for males and 49.4 ha for females (Gregory 2005). An approximate average, assuming equal sex ratios, would be 95 h; therefore, we assumed that 80 ha is needed to support an adult squirrel in the Okanogan (142 ha + 49 ha/ 2 = 95 - 16% overlap = 80 ha).

The adult population can be roughly estimated if the amount of occupied habitat is known. The amount of occupied habitat in each region was estimated using western gray squirrel occurrences (both nests and squirrels) recorded from 1994–2005, and applying a buffer (45 ha area for the Klickitat and Puget Sound regions; 95 ha for the Okanogan)(Table 8). The breeding populations were estimated by dividing the estimate of occupied habitat by the approximate area required to support 1 squirrel (40 ha for Klickitat and Puget Sound, 80 ha in the Okanogan).

The hypothetical population estimate is affected by several factors, which may bias it high or low. Some factors bias the estimate high. The estimate of occupied habitat was based on a cumulative number of squirrel occurrences 1994–2005. Some of the 'occupied habitat' may be currently, or was recently, vacant due to outbreaks of mange in Klickitat County and the problems experienced by the Puget Trough population. Also, many of the surveys in Klickitat County, particularly during 1998-2005, were done in response to forest practice applications; the habitat has since been logged, with unknown impacts to the squirrels.

Table 8. Hypothetical estimate of the statewide population of adult western gray squirrels based on home range sizes and occurrences, 1994–2005.

Geographic region	Known occupied	Hypothetical breeding population
	habitat (ha)	estimate
Puget Trough	1,349 ^a	34
Okanogan	12,701 ^b	159
Klickitat	22,587 ^a	565
Total	36,638	758°

^aOccupied habitat in Kickitat and Puget Sound was estimated by applying a 45 ha buffer to each occurrence; the Klickitat habitat estimate includes squirrel occurrences in Yakima and Skamania counties.

Some factors may have biased the estimate low. The estimate is for adults that hold territories; the number would be higher if young of the year were included. The estimates of home range overlap from Linders (2000) and Gregory (2005) assumed that all the squirrels in their study areas were captured. No assumption was made about the proportion of unsurveyed areas that may contain squirrels, but most of the best habitat has been surveyed. Large portions of the unsurveyed habitat in Klickitat County are Douglas-fir types; these include higher elevations around Satus Pass and the White Salmon watershed in western part of the county where detection rates were very low. The accuracy of the estimate of occupied habitat for the Okanogan may be affected by the limited survey work done there and fires that destroyed significant areas of habitat that was occupied in the early 1990s. Portions of the vegetation types that may contain suitable habitat in the Okanogan (Fig. 7) may be marginal or unsuitable for squirrels. Additional survey work is needed to determine the amount and occupancy of suitable habitat in the Okanogan region. The Puget Trough population seems to have declined markedly in the last 10 years, and based on recent surveys, sightings, and hair snag tubes, it may have <25 animals (D. Clouse, pers. comm.). There are no home range data for the Puget Trough.

The statewide population estimate was derived from data gathered over a 10-year period and the population may have fluctuated dramatically during that time due to mange and perhaps to variation in mast production. The true current spring statewide population remains unknown, but it is likely between 379 and 1,137 squirrels ($758 \pm 50\%$).

HABITAT STATUS

Past and Present

Oregon white oak expanded its range into Washington during the late Tertiary Period (1.8 million years ago; Taylor and Boss 1975). A more recent shift toward a moister climate in the last 5,000 years favored conifers and reduced the range of oak (Hansen 1947). At the time of Euro-American settlement, oak woodlands still remained throughout the Puget Trough, south into Clark County, along the Columbia River Gorge and north into Yakima County (Lang 1961, Kertis 1986). Native Americans affected the landscape both by setting fires to clear undergrowth (Thilenius 1968) and possibly by planting acorns, thereby influencing oak woodland distribution (Taylor and Boss 1975).

Oak and conifer communities in the state have been altered significantly since the 19th century when Euro-Americans first settled in Washington. Post-settlement oak woodlands were subjected to logging,

^bOccupied habitat in the Okanogan was estimated by applying a 95 ha buffer to all occurrences.

This estimate is considered hypothetical due to wide variation in home range size and overlap, and uncertainty about the extent of squirrel occurrences in unsurveyed habitat, and the use of cumulative squirrel locations for a 10-year period.

farming and conversion to other land uses. Fire suppression, grazing and removal of oak for firewood also reduced the quality and quantity of these woodlands (Lang 1961, Thilenius 1968, Kertis 1986, Franklin and Dyrness 1988). In settled areas, fire suppression permitted Douglas-fir encroachment into oak woodlands resulting in the overtopping and death of oaks from competition (Kertis 1986, Agee 1993). Fire suppression also has allowed Scot's broom and other shrubs to invade the understory and compete with seedlings. The cumulative effects of land conversion, fire suppression and overgrazing have caused a severe decline in oak woodlands throughout Washington (Andelman and Stock 1994, Larsen and Morgan 1998). Consequently, oak woodlands are listed as one of the highest priorities for habitat conservation by state and federal agencies (Larsen and Morgan 1998, Cassidy et al. 2001).

Ponderosa pine forests, characterized as open and park-like by early authors, have been greatly altered in structure and composition as a result of multiple and cumulative disturbance factors since European settlement; in many cases the normal processes of these ecosystems have been degraded or lost (Cooper 1960, Weaver 1961, Harrod et al. 1999). Logging in both eastern and western Washington altered the structure of pine forests by removing the largest trees and eliminating the open stands of mature and old growth pine (Noss et al. 1995). In south Puget Sound along the lower Nisqually River, timber cutting began around 1890; by 1917, when Fort Lewis was established, most of the forests had been cut (Foster 1997). Between 1934 and 1952 the Army resumed clearcutting, so that by 1964, 90% of the forests on Fort Lewis were less than 70 years old. Most of the remaining ponderosa pine on Fort Lewis occurs in a 500-ha forest that has been degraded by past management and fire suppression that allowed invasion by Douglas-fir, Scot's broom and exotic grasses. Portions of the area were lost to the construction of roads and training areas. Pine regeneration may be inhibited by a paucity of seed; ponderosa pine <50 cm in diameter often do not bear cones, and trees exceeding this size are uncommon (Foster 1997).

On the east slopes of the Cascade Range, settlers brought tens of thousands of sheep into the pine forests and cleared land for agriculture (Weaver 1961). Extensive over-grazing caused a shift in the understory from grasses and forbs toward woody species, which reduced the frequency and increased the severity of ground fires (Agee 1993:333-334). By 1900, millions of pine seedlings became established in mineral soils made bare by trampling and grazing. A pine butterfly (Neophasia menapia) epidemic defoliated trees in the Klickitat River valley in 1893–1895. The pines appeared white and streams were choked with dead butterflies; horses and men traveling through the country were completely covered with webs of the larvae (Weaver 1961). Weakened trees were prime for attack by western pine beetles (Dendroctonus brevicomis). Most of the larger trees died and others were harvested. As fire control became more effective, exceedingly dense stands of young trees developed in openings and abandoned fields and filled in mature stands. Higher elevations and north slopes were invaded by fir that competed with mature overstory pines, feeding the cycle of excessive fuel loading, over-stressed trees, insect attacks and standreplacing wildfires that now threaten the existence of many ponderosa pine forests in the state (Cooper 1960, Weaver 1961, Everett et al. 2000). Wildfires have destroyed large tracts of habitat in the Okanogan and parts of Klickitat County over the past 30 years, and likely have contributed to the loss of western gray squirrel colonies in the Okanogan (Stream 1993, S. Van Leuven, pers. comm.). Collectively, these events greatly altered the structure and composition of these forests from that which existed in the 1800s.

Current Ownership and Land Use

The majority of occupied habitat (64%) is located on private lands, 13% is on state lands, and 18.7% is on federal lands (Table 9). Each of the three regional populations of western gray squirrels in Washington faces a unique set of management conditions due to differences in ownership. Most squirrels in the Puget Trough currently exist on Fort Lewis and McChord Air Force Base, which manage their land holdings under federal guidelines. Lands in the Klickitat, where the largest population of squirrels resides, are

owned primarily by large commercial timber companies and small private landowners, the Yakama Nation, and the Washington Department of Natural Resources (WDNR) (Table 9). In the Okanogan, major landowners are the US Forest Service (USFS) and the WDNR, although small private lands dominate important low elevation sites.

Klickitat. Most (77%) occupied western gray squirrel habitat in the Klickitat region is privately owned, primarily by large timber companies (Table 9). The timber companies, along with numerous small landowners, harvest trees at irregular, market-driven intervals. WDNR (8%) and WDFW (8%) are the largest government landowners of occupied western gray squirrel habitat in Klickitat County. Approximately 8% of the occupied habitat in the Klickitat region would be classified as Conservation Status 1 or 2 (Cassidy et al. 2001); most is in WDFW's Klickitat Wildlife Area. Conservation Status 1 are those maintained primarily in a natural state like National Parks and Wilderness Areas; status 2 lands are maintained mostly in a natural state but with some extractive use, such as national wildlife refuges and state wildlife areas (Cassidy et al. 2001).

Table 9. Ownership of occupied western gray squirrel habitat^a in 3 regions of Washington.

	Total		Klickita	Klickitat		Okanogan		Puget Trough	
Landowner	На	%	На	%	На	%	Ha	%	
Private	23,724	65	18,158	77	6,518	51	49	4	
WDNR	2,951	8	1,897	8	1,053	8	0	-	
U.S. Forest Service	4,493	12	45	0	4,447	35	0	-	
WDFW	1,828	5	1,789	8	40	0	0	-	
Dept. of Defense	1,300	4	0	-	0	-	1,300	96	
Tribes	1,240	3	1,151	5	89	1	0	-	
Bureau of Land Management	892	2	492	2	400	3	0	-	
National Park Service	103	0	0	-	1,030	1	0	-	
U.S. Fish and Wildlife	56	0	56	0	0	-	0	-	
Washington State Parks	51	0	0	-	51	0	0	-	
TOTAL	36,638	100	23,588	100	12,701	100	1,349	100	

^a Based on circular buffer of western gray squirrel and nest locations of 45 ha for Klickitat and Puget Trough, 95 ha for Okanogan, 1994—2005 (excluded 2 records from Clark,1 from Kittitas, and 1 in Thurston counties).

Management plans for WDFW's Klickitat (WDFW 1994) and Oak Creek wildlife areas (WDFW 1995) identify protection of western gray squirrels and oak woodlands as management objectives, though both areas are important for deer and elk management. Oak Creek Wildlife Area has high winter concentrations of elk. General management objectives are to increase the diversity of mast bearing trees and shrubs, reduce human disturbance by ensuring that roads and trails are >0.25 mi from squirrel habitat, improve access to water, educate the public to minimize incidental mortality and reintroduce western gray squirrels into areas where they have been lost. These management plans are currently being rewritten.

Okanogan. Most occupied western gray squirrel habitat in the Okanogan is in private (51%) and U.S. Forest Service (35%) ownership, followed by WDNR (8%) and BLM (3%). A vertical gradient of ownership exists: the lowlands that contain most of the riparian areas are in private ownership and the higher elevation sites are in federal ownership. Although some residents value the squirrels and feed them each winter, private lands are at risk from development and incompatible timber cutting. The Forest Service, the primary federal landowner in the Okanogan, has recently adopted a "dry forest strategy" for managing sites in the ponderosa pine zone (USFS 2000). The objective of this effort is to maintain, protect, and enhance the health of dry forest environments while reducing the risk of catastrophic wildfire through fuel treatments. This strategy could benefit western gray squirrels over time by increasing the

production of pine seed, but little is known about how the strategy will be implemented or what short-term risks might be incurred. Short-term risks could include displacement of animals, reduction of seed supplies and hypogeous fungi, and other indirect effects related to the scale and location of implementation. A small part of the habitat on Forest Service lands is in wilderness area.

Four WDFW wildlife areas in the Okanogan region (Entiat, Chelan Butte, Sinlahekin, L.T. Murray) contain small amounts of occupied squirrel habitat and some additional unoccupied habitat that may be suitable. The management objectives for the Entiat and Chelan Butte wildlife areas in Chelan County include protection and enhancement of western gray squirrel habitat as management objectives (WDFW 1997). Target conditions include improving the structure and complexity of habitat for western gray squirrels, conducting inventories and reintroducing western gray squirrels into formerly occupied areas. Currently, the habitat is in poor condition as a result of previous stand-replacing wildfires, which have reduced large areas to grassland or shrubland with small trees (WDFW 1997a, M. Linders, pers. obs.). The Sinlahekin Wildlife Area, in central Okanogan County does not have a current management plan. The L.T. Murray Wildlife Area on the east slope of the Cascades in Kittitas County contains large areas of vegetation types that may contain suitable habitat and a single possible western gray squirrel nest was reported there in 2000. Western gray squirrel habitat was not specifically mentioned as a management priority in the management plan (WDFW 1997b). The WDFW is revising all wildlife area management plans in 2005-2006.

Puget Trough. Approximately 96% of the occupied habitat in the Puget Trough occurs on Department of Defense lands and the remaining 4% is in private ownership (Table 8). Fort Lewis owns and manages a total of 22,160 ha (54,757 ac) of wooded land, of which 65% is dominated by Douglas-fir, approximately 1,400 ha (3,459 ac) is oak woodland and 775 ha (1,915 ac) is ponderosa pine woodland (Foster 1997, Bayrakçi 1999). Possible habitat outside Fort Lewis includes about 4,250 ha (10,500 ac) of oak woodland amid urban and suburban landscapes (Ryan and Carey 1995a), though most of this is probably not suitable to western grays squirrels due to small patch size, the density of roads, development, and the shortage of large oaks and conifers. The oak woodland is a mixture of public and private ownership, with some present in WDFW's Scatter Creek Wildlife Area and some in the Black River-Mima Prairie Glacial Heritage Preserve owned by Thurston County.

Historically, frequent fires in oak-conifer sites produced stands composed primarily of mature trees (Agee 1993, Hanna and Dunn 1997). Encroachment by Douglas-fir and Scot's broom in the absence of fire has resulted in high tree density which inhibits seed production, weakens trees, reduces habitat diversity and reduces the number of healthy, mast-producing oaks and pines (Foster 1997, Peter and Harrington 2002, 2004). Western gray squirrel habitat can be highly varied in structural complexity and plant species composition, but many of the Fort Lewis oak stands contain few mast-producing tree species other than oak (Ryan and Carey 1995b). In addition, ground-truthing has found that many of the stands identified as containing oaks on maps of Fort Lewis actually contain few oak trees, suggesting that many of the communities identified as "oak-conifer" may provide poor habitat for the western gray squirrel (Bayrakçi 1999).

Forests on Fort Lewis are managed for a variety of uses that include protection of wildlife habitat as well as troop training. Much of the area is designated by the U.S. Fish and Wildlife Service as critical habitat for the spotted owl, and consequently, "production" forests are primarily managed with the objective of promoting late-successional forest (Foster 1997). A Forest Management Strategy has been developed for Fort Lewis; the goals include maintaining and restoring native biological diversity and unique habitats that include ponderosa pine and Oregon white oak plant communities, among others (DOD 2001). Fort Lewis is the first specific U.S. federal ownership to be certified by the Forest Stewardship Council for

practicing sustainable forestry (DOD 2001). Current management practices are specifically designed to improve habitat conditions for western gray squirrels by releasing oaks, reducing understory competition to improve acorn yields and lower risk of predation. Timber sales are also timed to avoid impacts to squirrels during the breeding season.

The efforts on Fort Lewis have been unsuccessful in maintaining western gray squirrel population levels (Bayrakçi 1999), but Fort Lewis personnel continue their proactive approach. As part of an ongoing commitment to sustainability, outlined in *Sustainability Implementation Plan for FY03-07* (DOA 2003), Fort Lewis will work to recover all federally listed and candidate species by 2025 and work to attain healthy, resilient Fort Lewis and regional lands that support ecosystem and other values (DOA 2003). As part of these efforts, two plans have been drafted that address oak habitat restoration and western gray squirrel management. The oak plan, *A Management Strategy for Oak Woodlands of Fort Lewis*, *Washington* (GBA Forestry 2002), is a guide to management of oak ecotones for the benefit of western gray squirrels and other oak-associates. In addition, *Strategies for enhancing western gray squirrels on Fort Lewis* (Fimbel 2004a), identifies threats to western gray squirrels and offers means of reducing or eliminating these threats.

No comprehensive plan currently exists specifically for management or restoration of western gray squirrel habitat outside Fort Lewis. Occupied western gray squirrel habitat and oak woodlands off Fort Lewis in Pierce and Thurston counties would receive some protection from county critical area ordinances, but might still end up degraded and isolated. Oak trees and woodlands are considered a "Habitat of Local Importance" in Pierce County; oak woodland and occupied squirrel habitat would be considered high priority for open space protection, acquisition, or tax relief (Pierce County Comprehensive Plan, Title 19D; County Code Title 18E).

CONSERVATION STATUS

Federal

The U.S. Fish and Wildlife Service conducted a status review of the Washington population of western gray squirrels in response to a petition received in 2000 to list the population under the Endangered Species Act. In the 12-month finding, the Service concluded that the Washington population did not represent a distinct population segment and therefore was not a listable entity, and that the population did not constitute a significant portion of the subspecies or its range (USFWS 2003). In September 2004, the U.S. Fish and Wildlife Service issued a 90-day finding on a petition letter that was filed in response to the 2002 90-day finding. The Service stated that there was not substantial information either in the petition or in their files to list the Washington population, the species, or any subspecies of western gray squirrel (USFWS 2004). They recognize the western gray squirrel as a "species of concern" in the Western Washington Ecoregion. The U.S. Forest Service recognizes the western gray squirrel as "sensitive" and has identified it as a "management indicator species" for oak-pine communities in the Columbia River Gorge National Scenic Area, and in the Mt. Hood National Forest in Oregon. It is not listed as a sensitive species or management indicator species in the Okanogan-Wenatchee National Forest, or other national forests in Washington. In its Sustainability Plan (DOA 2003), Fort Lewis has committed to help recover state-listed species in the south Puget Sound region.

California and Oregon

The western gray squirrel is classified as a small game mammal in California (CDFG 2000) and Oregon. Hunting is closed in the southern third of California, but the California Department of Fish and Game is currently considering whether to open this area (T. Blankinship, pers. comm.). The western gray squirrel is included on the Oregon Department of Fish and Wildlife Sensitive Species List with an "undetermined" status, due to the potential for severe population declines (ODFW 1997); however it is still legally hunted in Oregon.

Washington

The western gray squirrel has been recognized as uncommon to rare in Washington for years (Appendix C). In 1926, the western gray squirrel was classified as a game animal, with hunting seasons managed at the county level. From 1933 to 1954, the Washington Department of Game regulated squirrel hunting; a single hunting season for both "gray and black squirrels" existed, with timing and location variable from year to year (Appendix B.). While the season included both western gray and Douglas' squirrels, some years the season was only open in a subset of counties (e.g. Pierce, Thurston, and Klickitat Counties in 1931–1934) suggesting that gray squirrels, which are much larger than Douglas' ("black") squirrels, were the primary interest of this season. After 1954, squirrels were no longer listed in the hunting pamphlets, and they became a protected species. In 1980, the western gray squirrel was placed on the Washington Department of Game (now the WDFW) species of concern list.

In 1993, the Washington Fish and Wildlife Commission designated the western gray squirrel a state threatened species (WAC 232-12-011) based on a WDFW status report (WDW 1993). A state threatened species is defined as "any wildlife species native to the state of Washington that is likely to become an endangered species within the foreseeable future throughout a significant portion of its range within the state without cooperative management or removal of threats" (WAC 232-12-297, Section 2.5).

MANAGEMENT ACTIVITIES

Habitat Protection and Restoration

WDFW Priority Habitats and Species (PHS) Management Recommendations for western gray squirrel were first published in 1991 (Rodrick and Milner 1991). These provide guidance to landowners, county planners, and agency personnel for protecting western gray squirrel habitat values during logging, development, or other land use activities. The management recommendations are currently being updated and revised. Area Habitat Biologists work with landowners, other agencies and jurisdictions, especially Klickitat County and WDNR, in efforts to protect western gray squirrel habitat values (B. Weiler, C. Dugger, pers. comm.).

Habitat restoration to benefit western gray squirrels is occurring on Fort Lewis and WDFW lands. Restoration efforts have some potential to adversely impact small populations of squirrels in the short-term; however, if conducted carefully, the benefits of restoring oak and pine ecosystems likely outweigh the risks. For example, prescribed burns conducted in the spring could reduce food availability when females are pregnant or lactating and smoke could affect juveniles still in the nest. If nest searches are not conducted prior to timber harvest, nest trees may inadvertently be cut or damaged by the felling of nearby trees. Changes in habitat structure and composition also have the potential to allow invasion by exotic species, including eastern gray squirrels and Scot's broom.

Fort Lewis. In 1984, Fort Lewis personnel recognized that western gray squirrel habitat was in need of enhancement. They initially erected nest boxes, but these failed to attract western gray squirrels. In 1998, the military adopted management recommendations by Ryan and Carey (1995a) that called for more research on habitat requirements for western gray squirrels and methods for habitat enhancement. Currently, researchers at the USDA Forest Service Pacific Northwest Research Station are studying seedling and tree response of Oregon white oak to canopy thinning and controlled fire on Fort Lewis (Peter and Harrington 2004). In addition, Fort Lewis and The Nature Conservancy (TNC) have also begun restoration work in both the oak and pine communities to reduce fire hazard, restore native plant communities and enable troops to move more easily through the understory (Foster 1997, Bayrakçi 1999). These treatments involve mowing, under-burning and the removal of substantial amounts of Douglas-fir and Scot's broom (P. Dunn, pers. comm.); efforts to document habitat response to these treatments began in the fall of 2004. There is also an interest in documenting responses of both eastern and western gray squirrels to the treatments (D. Grosboll, pers. comm.). In cooperation with TNC, Fort Lewis personnel are identifying stands for oak restoration.

WDFW Wildlife Areas. Oak habitat restoration has been conducted on Scatter Creek Wildlife Area in Thurston County. This included creating snags out of firs that were encroaching on oaks and removal of extensive areas of Scot's broom in prairie and oak habitat. Habitat improvement on the Klickitat Wildlife Area has included a prescribed burn that was primarily aimed at improving habitat for mule deer. The burn may have improved habitat somewhat for squirrels as well, but conditions were not ideal during the burn; it was not as effective for clearing underbrush as was hoped. A set of exclosures was recently established to investigate the potential impact of livestock and deer browsing on oak regeneration. Plans for underburns and thinning operations on the Klickitat Wildlife Area are being developed.

Surveys

WDFW initiated intensive western gray squirrel surveys in Washington in 1994, as discussed in detail under Population Status. Intensive field surveys were conducted in Klickitat County from 1994 to 1996 by public agencies, the private sector and the Yakama Nation (Rodrick 1999) and subsequent surveys were conducted from 1998–2004. Currently, agency and industry personnel conduct surveys on proposed forest practices sites, potential sites, and historically occupied sites. Survey efforts in the Okanogan were reported in Bartels (1995 and 2000) and Rodrick (1999). The National Park Service conducted surveys at Stehekin, on the north end of Lake Chelan in fall 2004 (R. Kuntz, pers. comm.). Results of surveys conducted on McChord AFB by TNC were reported by Rolph and Houck (1996). Survey results from Fort Lewis were reported by Ryan and Carey (1995b) and Bayrakçi et al. (2001). Monitoring of the squirrel population on Fort Lewis began in February 2004, when hair snag tubes were placed on the ground and in trees in oak-conifer and pine woodlands (Fimbel 2004b).

Research

Ecology. Several studies on the ecology of the western gray squirrel have been conducted in Washington. Barnum (1975) collected data on home range, habitat requirements, diurnal activity patterns and behavior by observing eight color-tagged squirrels in a canyon east of Goldendale in Klickitat County. A survey of historic habitats in the Puget Trough and Klickitat County was conducted in 1985–1986 using baited track plates (Rodrick 1986).

Two studies were conducted on the western gray squirrel population at Fort Lewis to describe distribution, abundance, habitat, behavior and limiting factors and to provide recommendations for future

management (Ryan and Carey 1995a,b, Bayrakçi 1999, Bayrakçi et al. 2001). Bayrakçi's (1999, 2001) work included a comparison of survey effort between studies and documented a population decline.

In 1998–1999, a study on home range and habitat use by western gray squirrels was conducted on the Klickitat Wildlife Area in Klickitat County (Linders 2000, Linders et al. 2004). Data collected from 25 radio-collared squirrels were used to determine home ranges, movement patterns, and habitat preferences of this species on the Klickitat Wildlife Area.

In the fall of 2000, WDFW began a second phase of the squirrel study on the Klickitat Wildlife Area. This area was chosen for study because it appears to host the highest density of squirrels found on public land in Washington. From 2000–2004, 149 individual squirrels were captured and ear-tagged or equipped with radio transmitters. Radio-tracked squirrels were used to evaluate reproductive success, home range, movement, juvenile dispersal and survivorship. Mark-recapture methods on a 78—ha grid were used to estimate population densities (Vander Haegen et al. 2005).

Limited research evaluating the effects of timber management on western gray squirrels in Klickitat County was conducted by WDFW in 1999–2000 (Vander Haegen et al. 2004). The study was inconclusive, in part because a widespread increase in nests on both harvested and control sites appeared to have swamped the results. Additionally, the relationship between numbers of nests and squirrel populations has not been established. One conclusion was that compliance with the harvest guidelines was an important factor affecting continued presence of squirrel nests. The authors emphasized the need for additional research on the effect of timber harvest on squirrels.

In spring 2003, a cooperative western gray squirrel study by WDFW, the University of Washington and the U.S. Forest Service was initiated in Okanogan County. Gregory (2005) radio-tracked 12 western gray squirrels to determine home range, movements and nest site selection parameters in the Okanogan.

The USDA Forest Service Pacific Northwest Research Station, in cooperation with the Fort Lewis Forestry Program, initiated a study of the response of Oregon white oak to release from overtopping by Douglas-fir and to different methods of planting oaks (Devine and Harrington 2004). Preliminary results suggested that full release of oaks rather than an incremental release may be more beneficial for oaks in the Puget Sound region (Devine and Harrington 2004). In addition, the PNW Research Station has been conducting research on the factors affecting acorn production (Peter and Harrington 2002, 2004). These studies may help in improving methods of habitat enhancement for western grays squirrels.

Genetics. Research on western gray squirrel genetics is limited to 3 recent studies, which looked at genetic relatedness among squirrel populations in Washington and between squirrels in Washington and in other states. Parametrix (1999) conducted a study to determine the degree of genetic relatedness between 3 Washington and 2 Oregon populations of squirrels. Based on sampling mitochondrial DNA from a total of 6–10 squirrels, Parametrix (1999) concluded that there was little evidence for genetic divergence between these populations.

In 2003, the Washington Department of Fish and Wildlife initiated a study on the levels of genetic diversity and differentiation within and among populations of western gray squirrels in Washington, Oregon, and California using microsatellite DNA analysis (Warheit 2003). Samples from 128 squirrels included tissue from museum collections, museum skins, ear punches from live-trapped squirrels, and road-killed squirrels. Genetic diversity refers to the total number of alleles present in a population, while genetic differentiation refers to the frequency of genotypes in a population. Genes may have 1 or more pairs of alleles, which provide the genetic coding for physical traits. Populations in Washington

displayed significantly lower levels of genetic diversity based on the number of alleles present. Observed and expected heterozygosities in Washington were reported to be half those in Oregon, even though the Washington sample size was > 4 times higher (Warheit 2003). This means that more individuals had matching pairs of alleles rather than 2 different alleles at the same gene locus. The study suggests significant genetic differentiation between the populations in Washington and those south of the Columbia River, based on the distribution of genotypes in each population (Warheit 2003). There are significant genetic differences among the 3 Washington populations but they are more closely related to each other than to any population south of the Columbia River. Washington populations seem to be functioning as 3 separate, isolated populations. The results are in contrast to those reported by Parametrix (1999); however, Ken Warheit (pers. comm.) suggested this may be explained by the small sample size in the Parametrix study.

Researchers at the University of Washington's Burke Museum used mitochondrial DNA control region sequencing to determine the level of relatedness between western gray squirrels from Washington and those from Oregon and California. Preliminary results revealed only three haplotypes (groups of closely-related genes) from Washington squirrels (n = 40), whereas 14 haplotypes were identified from Oregon and California squirrels (n = 27 combined) (Warheit 2003). No haplotype was shared across the Columbia River. Haplotypic differentiation was highly significant between Washington, Oregon, and California. These populations seem to have diverged from one another a long time ago. Calculating divergence dates was somewhat problematic due to a lack of comparable data for closely related species, but divergence dates between each pair of populations were estimated to be about 12,000 to 126,000 years ago based on rates used for mice and rats (Warheit 2003).

Outreach and Education

WDFW produced a pamphlet to aid in the identification of western gray squirrels entitled, *The Western Gray Squirrel and Other Squirrels in Washington*. The pamphlet contains photos and descriptive information for 7 species of native and introduced tree squirrels and the California ground squirrel to help minimize incidental shooting mortality due to mistaken identity and to facilitate more accurate sighting data. The pamphlet was first produced in the early 1990s and was revised in 2003; a web version is available at: http://wdfw.wa.gov/wlm/diversty/soc/wgraysquirrels/. In 2003, WDFW sponsored an Oregon White Oak conference that was attended by 150 people (B. Weiler, pers.comm.).

FACTORS THAT MAY AFFECT CONTINUED EXISTENCE

Adequacy of Existing Regulatory Mechanisms

Federal. The western gray squirrel is recognized as a "species of concern" by the U.S. Fish and Wildlife Service, and a "sensitive species" and "management indicator species" by the U.S. Forest Service; however, these classifications provide no species protection and little protection to western gray squirrel habitat. Such species may receive some consideration in federal plans, but there is no requirement to avoid or minimize direct or indirect impacts to the species habitat.

Department of Defense funding for management of individual species is prioritized based on potential impacts to training and/or potential violations of the Endangered Species Act. Policy for the management of natural resources on military installations is contained in Army Regulation 200-3 and the SIKES Act (D. Clouse, pers. comm.). Policy or guidelines for the management of specific species, including the western gray squirrel, is contained in the *Fort Lewis Fish and Wildlife Management Plan* (DOA 1998)

and *Integrated Natural Resources Management Plan* (DOA 2000). Although no training restrictions are in place within areas occupied by western gray squirrels, Fort Lewis Range Regulations prohibit the intentional harassment of all wildlife species and Fort Lewis has been a proactive leader in western gray squirrel conservation.

Habitat conservation plans (HCPs) are agreements between a landowner and the U.S. Fish and Wildlife Service designed to provide habitat protection for wildlife species of concern in exchange for the freedom to conduct management actions (e.g. harvesting trees) as agreed to in the plan (USFWS 1999). The plan results in an incidental take permit, which allows the loss of a certain number of individuals, should a federal listed species be harmed in the process of carrying out the designated management actions (USFWS 1999). A Washington Department of Natural Resources (DNR) HCP protects some aspects of oak woodland habitat (e.g., trees >20 inches in diameter and maintenance of 25–50% canopy cover) in west-side planning units, but no special protections are provided for western gray squirrels. Neither oak woodlands nor western gray squirrels east of the Cascade Mountains receive special protection under the DNR HCP.

State. The western gray squirrel is classified as a threatened species by the Washington Fish and Wildlife Commission (WAC 232-12-011). It is protected from killing and destruction of nests under RCW 77.15.130. State laws regulating timber harvest activities on state and private land do not provide specific protection for western gray squirrel habitat. Forest Practice Critical Habitat Rules (WAC 222-16-080 and 222-10-040) under the State Forest Practices Act (RCW 76.09) apply to forest practices on state and private land that may impact state and federal listed species. The Forest Practices Board may consider adopting a critical habitat rule for species following listing. New state "Forest and Fish" Forest Practice Rules (FFR; WAC 222) are designed to protect habitat for fish and some stream amphibians, and may provide very little benefit to western gray squirrels. After state listing of the western gray squirrel in 1993, the board considered options for a critical habitat rule in 1996, but decided not to adopt a rule for the western gray squirrel (WDNR 1996). Instead, a set of guidelines (Appendix D) was developed for forest practices occurring in western gray squirrel habitat on state and private land. The key provisions of the harvest guidelines are maintaining a 50 ft. no-cut buffer and at least 50% canopy closure within 350 ft of nest trees (Appendix D). As practiced in Klickitat County, the guidelines have been somewhat flexible, for example, allowing occasional entry into the buffer. The intent was to give the agencies and landowner flexibility to tailor a plan that protected essential habitat components based on site-specific conditions (WDNR 1996). When a forest practice is proposed in an area identified as squirrel habitat, but not known to contain squirrel nests, the DNR forester will add the following language to the application:

"this proposal contains components of western gray squirrel habitat. Whenever possible, clumps of Oregon oak should be protected during falling and skidding operations from unnecessary damage. Should a squirrel and/or nest be found, the nest tree shall be protected and notify [WDFW]." (T. Bates, pers. comm.)

When a forest practice is proposed in an occupied site, the WDFW Area Habitat Biologist develops a harvest plan based on the guidelines. DNR is notified if the landowner agrees to conduct operations consistent with the plan. The guidelines are considered voluntary because they are enforceable only to the extent that DNR places specific conditions on the Forest Practices Application. Generally, DNR will condition applications to prevent "material damage" if an agreement is not reached and WDFW sends a letter to DNR stating that the harvest as proposed is likely to harm western gray squirrels.

Habitat and complete squirrel occurrence maps are not available for the Okanogan, so some forest practices affect squirrels and habitat without input from WDFW. Where squirrels are known to occur, the

state guidelines are used as a starting point for negotiating a squirrel protection plan for the forest practice (L. Hoffman, pers. comm.).

A preliminary study of the effectiveness of the western gray squirrel nest protection guidelines at protecting nests was conducted in Klickitat County in 1999–2000. The study included 20 sites, each of which had >10 active nests in original surveys. Ten of the sites were logged and 10 were unharvested control sites. Some of the results were unclear or appear contradictary. The number of nests found during re-surveys was higher for both harvested (47%) and control (46%) sites, possibly reflecting both a population change in the area and more thorough search effort in resurveys (Vander Haegen et al. 2004). There was no significant difference between the increase in total nest numbers on harvest sites vs. control sites, but the increase in active nests was significantly greater on harvest sites vs. control sites. The magnitude and direction of change in nest numbers varied greatly among individual sites, both for harvest and control sites.

Nest protection and consistency with the guidelines were also evaluated. Harvest units were rated on a scale of 1 to 3 based on overall percent of nest trees that were protected according to the guidelines (1= >90%, 2=75-89%, 3= <75%). Nests receiving "good" protection (50-ft no cut buffer and retention of canopy cover in the surrounding area) were more likely to have active nests than sites that received "poor" protection. Six of nine harvest units earned a '3' (poorest) rating for nest protection, with an average rating of 43% (range 14-67%). Operators sometimes failed to follow the guidelines specified in forest practice permits by removing large pines in close proximity to the nest, damaging the nest tree, or thinning of young trees in the no cut buffer (Vander Haegen et al. 2004). Of the 5 harvest units where the active nests declined between surveys, 4 earned a rating of '3' and the fifth earned a '2.' However, 2 units that earned a rating of '3' had an increase in active nests. Both sites that earned a '1' (best) showed no decline in the number of active nests; one of these was helicopter logged. Where the 50 ft nest buffer was entered during harvest, the nest was half as likely to remain active as where the buffer was not disturbed (Vander Haegen et al. 2004). The authors cautioned that the study was preliminary; counting nests provides an index of squirrel abundance, but does not provide information about the age or reproductive status of the individuals on the site. They stressed the need for an experimental study that evaluated squirrel demography on the site as a function of harvest. Linders (2000) noted that there may be potential for moderating harvest guidelines around nests used for resting vs. primary nests used by reproductive adults; this would require developing criteria for identifying the different nest types.

Counties. County and city regulations can also provide important protections for the habitat of listed species. Under Washington's Growth Management Act, counties and cities are required to develop critical area ordinances that identify critical wildlife habitats and regulate development that would impact those habitats (RCW 36.70A.050). Counties vary in critical area definitions and implementation, but generally development proposals that would impact the habitat of a listed or candidate species can be conditioned to avoid, minimize and mitigate impacts. Where projects involve cutting of large oak trees effective mitigation is difficult because of the species slow growth and the long time needed before trees produce acorns in significant numbers and develop cavities suitable for natal squirrel nest sites.

As a state threatened species, the western gray squirrel is covered by the critical area ordinances in Pierce, Thurston, Okanogan, Chelan, and Klickitat counties. In 2004, Klickitat County passed a critical area ordinance that defines the habitat of federal or state listed species as Critical Wildlife Habitat Conservation Areas. The ordinance requires that land grading/clearing and development activities in these areas must avoid, minimize or mitigate impacts to the wildlife habitat values. The Pierce County Critical Area Ordinance (Title 18E.40) regulates development activities that impact occupied western gray squirrel habitat as well as Oregon white oak trees and woodlands. Oak woodlands are designated as

a "Habitat of Local Importance." When a proposed regulated activity is located within a fish and wildlife habitat area, the county requires the submittal of a fish and wildlife application and habitat assessment. The proposal must avoid and minimize impacts to the habitats as much as possible. Where encroachment on the regulated habitat cannot be avoided, mitigation must achieve "equivalent or greater biological function" lost by the project (Title 18E.40.050). Thurston County includes habitat of western gray squirrels as "Important Habitats and Species"; woodland that contains \geq 20% oak is regulated, but it must be >5 ac in extent. Yakima County protects only state listed species that are associated with wetlands, but it is required to update its critical area ordinance by December 2006. The county has also initiated a non-regulatory, incentive-based program for natural resource protection. Chelan and Okanogan counties identify state threatened and endangered species for protection in their critical area ordinances, which would help protect occupied western gray squirrel habitat.

Habitat Destruction and Degradation

Oak-conifer communities and late-successional forests have changed dramatically in the past century (Detling 1968, Taylor and Boss 1975, Kertis 1986, Ruggiero et al. 1991, Agee 1993), and these habitats continue to decline in extent (Andelman and Stock 1994, WDNR 1996). Threats to habitats used by western gray squirrels include development, road building, logging, wildfire and fire suppression.

Development. Development patterns on the east slope of the Cascade Mountains may cause fragmentation and decline of western gray squirrel populations. Ecological assessments in the Okanogan found that riparian vegetation was fragmented and reduced in extent, with significant declines of cottonwood, aspen and other riparian-associated species (USDA and USDI 1996). In these areas, mountainous terrain concentrates building, farming, roads, and railroads into narrow riparian corridors and floodplains. Many western gray squirrel nests in the Okanogan and Klickitat are located in narrow riparian areas on private lands. Development in these areas effectively reduces habitat quantity and quality and increases fragmentation and exposure to mortality factors like predation and automobiles. In Klickitat County, large tracts of pine and oak woodland are being subdivided into 5, 10, and 20-acre parcels (C. Dugger, B. Weiler, pers. comm.). Although low density development probably can be compatible with western gray squirrel occupancy, land use activities associated with these subdivisions typically include land clearing, livestock grazing and home and outbuilding construction that further fragments and degrades habitat.

Recreation is particularly important to the economies of Chelan and Okanogan counties, and expansion of recreational facilities can be a potential threat to western gray squirrels. For example, a snowmobile recreation area containing western gray squirrel nest areas was located on National Forest land in Black Creek Canyon. The site, which provided parking space for ten vehicles and two picnic tables in 1995, was enlarged to accommodate 100 vehicles, six campsites, and improved trails in 2000 (Bartels 2000). Shrubs and trees were removed from around western gray squirrel nest sites, and 7 nests observed in 1995 were gone in 2000.

Urban development poses a significant threat to the last remaining western gray squirrel habitat in the Puget Trough (Kessler 1990). Although significant destruction and fragmentation of oak woodlands has been ongoing since the early 1950s (Rodrick 1986), the conversion rate of oak—conifer communities into housing developments is increasing (Kessler 1990). Kessler (1990) estimated that there were about 10,200 ac of oak woodland in Thurston County in 1990. About 7,700 ac of this is on private lands (Kessler 1990, Ryan and Carey 1995a) and either exists in a matrix of suburban development where its habitat value is severely compromised, or it is at risk of development.

Oaks are sensitive to surface disturbance such as grading and trenching because they have most of their roots within the top 2 feet of the soil surface (Ryan and Carey 1995a). These activities can compact the soil, killing roots through oxygen deprivation (Guisti 1993). Efforts to retain individual oaks after development are often unsuccessful because of disturbance to root systems or fungal diseases associated with watering (Rush 1989). Oaks that survive the development process do not appear to provide suitable western gray squirrel habitat, due in part to the squirrel's tendency to avoid humans and developed areas (Byrne 1979, WDW 1993). As human populations continue to increase in the Puget Trough, development, land clearing and logging will further reduce remaining western gray squirrel habitat. Developments may also reduce available habitat for western gray squirrels on federal lands in the Puget Trough. A proposed southern extension of the runway on McChord AFB and an industrial park on Fort Lewis could eliminate 254 acres of oak and conifer woodlands (FHWA 2003). These military lands contain the largest tracts of publicly-owned oak woodlands in the Puget Trough region (Ryan and Carey 1995b); their destruction reduces the habitat available for western gray squirrel recovery in western Washington.

Roads. In both urban and rural areas, vehicles contribute notably to western gray squirrel mortality, especially when juveniles are dispersing (Ingles 1947, Gilman 1986, Verts and Carraway 1998). With the continued expansion of human populations in the Pacific Northwest, both road density and traffic volumes can be expected to increase across the landscape; this likely translates to an increased risk of death to squirrels on roads. The cumulative impacts of roads and associated development have a significant adverse impact on populations and increase the risk of extinction. Death by motor vehicle was a significant problem for the Puget Trough western gray squirrel population in 1992-1993 when Ryan and Carey (1995b) reported that 16% (13 of 81) of the western gray squirrels they observed died on roads. Although researchers on Fort Lewis did not observe road-related mortality in 1999, this was likely a reflection of low population density rather than a decreased risk of death by road-kill (Bayrakçi 1999). Three road-killed western gray squirrels were recovered from Fort Lewis in 2001–2002, including 1 female, 1 male and 1 juvenile (WDFW files). Road-kill mortalities continue to occur in spite of exceedingly low population levels; at least 4 squirrels were killed on Fort Lewis in 2005 (D. Clouse, pers. comm.).

In Yakima County, Gaulke and Gaulke (1984) reported that road-kill mortalities negatively impacted the western gray squirrel population. Squirrels often cross roads to access foraging sites, which can expose them to vehicles on a daily basis (M. Linders, pers. obs.). The mating behavior of male squirrels in Klickitat County caused squirrels to risk crossing a highway frequented by logging trucks. Immature squirrels may also suffer disproportionately from road-kill mortality (Gaulke and Gaulke 1984, Ryan and Carey 1995b).

Western gray squirrel road kills are common along Highway 153, south of Methow, in Okanogan County. Thirteen squirrels killed by motor vehicles were collected during WDFW survey efforts between 1995 and 2000. The majority of road kills have been located at the intersections of Highway 153 and Black Canyon Creek Road, and Highway 153 and Hurricane Canyon. R. Hagenbush, who traveled Highway 153 routinely for many years, indicated that between four and 30 road kills were noted each year (P. Bartels, pers. comm.). The actual amount of road-kill mortality may be underestimated because some squirrels are likely removed by scavengers, and humans occasionally remove road kills for taxidermy (M. Linders, pers. obs.) and fly-tying purposes (P. Bartels, pers. comm.).

Pierce County, the Washington Department of Transportation (WSDOT) and the Federal Highway Administration have proposed SR 704 (the Cross-Base Highway), a new four- to five-lane highway, across the north end of Fort Lewis and the southern portion of McChord Air Force Base (FHWA 2003).

The chosen route traverses the northern part of the area supporting the Puget Trough population of western gray squirrels. If constructed, the highway will divide, fragment and eliminate significant portions of the remaining oak-woodland/conifer/wetland mosaic. It is also expected that the proposed highway would be an impediment to dispersal and colonization. Associated security fencing would likely isolate the habitat and any squirrels and eliminate the potential for western gray squirrels north of the highway, because the area would contain insufficient habitat to support a population. The construction of SR 704 will eliminate approximately 166 ac of oak/savanna habitat, isolate approximately 3500 ac, and result in some level of disturbance to approximately 700 ac of habitat (WDFW/WSDOT 2005). The final environmental impact statement (FHWA 2003) lists a total 2,323 ac of possible squirrel habitat and travel corridors affected by the project.

The Record of Decision for the proposed highway was issued by the Federal Highways Administration in August 2004; this finalized the route selection for the SR 704 project among several alternatives and was a step that is required for securing federal funding of the project (FHWA 2004). In an agreement reached between WDFW and WSDOT, impacts to oak/savannah habitat caused by the project will be offset by the acquisition, restoration and enhancement of 364 ac which will be restored to an equal level of function as that impacted by SR 704 (WDFW /WSDOT 2005). Other mitigation measures include fencing of the highway to reduce road mortality and culverts to provide small animal crossings under the roadway (FHWA 2003). Habitat restoration will improve the site's potential to support squirrels, but may require a long period of time (>50 yrs) due to the slow growth rate of oaks.

Logging. Logging and land clearing may degrade western gray squirrel habitat by destroying nests and potential nest sites and fragmenting the tree canopy that squirrels use for travel and escape cover (Vander Haegen et al. 2004). Overall, these activities may suppress squirrel populations by decreasing the food supply, reducing quality of nest sites, increasing predation, interfering with reproductive activities and restricting access to water.

Most commercial logging in dry forest of the Klickitat and Okanogan regions involves partial cuts with harvests generally removing many of the large pines. Large oaks and pines are the best mast-producers and interconnected, conifer dominated stands of large diameter mast-producing trees are essential characteristics of good western gray squirrel habitat (Linders 2000, Gregory 2005). Harvests that result in <50% canopy closure may create conditions unsuitable for western gray squirrels. The history of logging, grazing, and fire suppression has resulted in overstocked stands of smaller trees; remaining large trees have reduced vitality and produce less mast for squirrels and other wildlife (Peter and Harrington 2002, Krannitz and Duralia 2004). Experimental removal of Douglas-fir that over-topped oaks on Fort Lewis resulted in increased acorn production, and oaks began to rebuild their crowns (Devine and Harrington 2004). Some level of thinning harvest may improve food resources by increasing sunlight to remaining oaks and pines and increasing mast production, though the food may not be available to squirrels if canopy closure is reduced much below 50%. However, this type of harvest that removes smaller trees and leaves the large trees has not been typical of commercial logging. The recovery of habitat to a condition that will support squirrels after cutting of large pines or oaks requires a long period of time. Oregon white oak does not achieve maximum productivity until 80 years of age (Peter and Harrington 2002). It also can take >80 years for pines to grow to >15 in dbh, the typical size of squirrel nest trees in Klickitat County. Commercial companies and DNR do not normally harvest oaks, but small landowners and developers harvest oaks throughout Klickitat County during land-clearing and road-building. The cutting of wood for fuel is generally unregulated and may also contribute to the decline of oak woodlands (Larsen and Morgan 1998).

In Klickitat County, the number of forest practice applications and the number of acres logged rose markedly in the early 1990s due to increased lumber prices, salvage logging of beetle and drought-killed pines, and a perception that future restrictions on logging might have an increased economic impact on operations (WDNR 1996). From January 1994 through August 1999, at least 152 forest practice applications were approved within potential western gray squirrel habitat in Klickitat County (WDNR files).

Western gray squirrels are also affected by logging in the Okanogan, where late-successional forests have declined significantly (USDA and USDI 1996). The Okanogan and Wenatchee National Forest Plans have not contained specific prescriptions for western gray squirrels; these forest plans are currently being revised. Bartels (2000) reported finding 13 western gray squirrel nest along French Creek in Okanogan County in 1996; she could only find 1 nest in 2000 after logging occurred in 1996 and 1998, although nest trees, stringers of trees and riparian buffers were present after logging.

There have been few studies of the effects of timber harvest on tree squirrels in western pine or oak forests. Patton et al. (1985) conducted an 8-year experimental study of the effect of harvest in Ponderosa pine on Abert's squirrel. Squirrel home range nearly doubled on the treatment plots and squirrel density was 0.32 squirrels/ha higher on control plots than harvest plots in the post-harvest period. Squirrel density increased in all plots because squirrels shifted and increased home ranges into both harvest and control plots because the surrounding areas were more heavily harvested. Harvest on treatment plots retained groups of trees around nests, heavily used feed trees, and around water sources. They attributed the difference in squirrel density between control and treatment plots in the post-treatment period to the larger number of trees (20 trees/ha) in the 30-74 cm dbh range that were important to the squirrels for food and cover (Patton et al. 1985).

In 2003, WDFW initiated an experimental investigation of the effects of harvest on a squirrel population, and collected pre-harvest telemetry data on both WDFW lands and a timber company's lands. However, the company changed its plans and did not harvest the unit in 2005 as expected, and subsequently sold its lands. In addition, WDFW was not able to complete the harvest on its portion of the study due to demands on staff created by the School Fire in Columbia and Garfield counties. The study was discontinued until additional funds and harvest units can be arranged.

Wildfire and fire suppression. Both fire suppression and subsequent wildfire can threaten western gray squirrel habitat by altering vegetation patterns and disrupting natural processes. Fire favors Oregon white oak and ponderosa pine woodlands by limiting the encroachment of Douglas-fir and other vegetation, stimulating oaks to sprout (Kertis 1986), and increasing germination rates (Wright and Bailey 1982). Successive fires kill conifer seedlings (Brown and Sieg 1996) and remove insect-infested trees, creating open, park-like stands dominated by ponderosa pine (Gruell et al. 1982, White 1985, Johnson et al. 1994). This reduction in the number of seedlings is critical to minimizing competition for water and nutrients and ensuring the survival and productivity of remaining trees. Frequent burning also inhibits insects and disease by burning infected litter, and it reduces fuel loads, which keeps fires brief and flame lengths low (Agee et al. 2000). Overall, fire helps to maintain the open character of woodland habitats and minimize the potential for destructive crown fires. Fire, as used by Native Americans, also increased the quantity of acorns and bulbs (Hanna and Dunn 1997) and caused a flush of new green vegetation, both of which would benefit squirrels. Peter and Harrington (2004) found that underburning 1-4 times in a 17-yr period seemed to contribute to more consistent and larger acorn crops for 10 or more years after the burn, but more frequent underburning may inhibit seed production. Hot fires eliminated acorn crops for 1 or more years afterwards. Ponderosa pine stands undergoing restoration on the Wenatchee National Forest in

Washington were first thinned to reduce canopy cover and fuel loads, then prescribed burned. Remaining trees increased seed production within 1 year following the thin/burn treatment (P. Ohlson, pers. comm.).

In contrast, fire suppression facilitates invasion by Douglas-fir and other species, which increases the likelihood that fire intensity will increase. When unchecked by fire Douglas-fir can grow 3–5 times faster than oak (Franklin and Dyrness 1988) and can overtop and suppress the shade-intolerant oaks and pines (Ryan and Carey 1995a, Agee 1993). Influx of exotic vegetation such as Scot's broom is also aided by fire suppression, and is a compounding factor in the Puget Sound region. In areas where fire control has been extremely effective, there are forested stands and landscapes in the ponderosa pine/Douglas-fir types that would have burned 10 to 12 times by now based on presettlement fire history, but have not burned at all (Agee 1993). By allowing a build up of natural fuels, these areas are subject to increased risk of large catastrophic fires (Agee 1993, WDNR 1996) that threaten both western gray squirrels and their habitat.

In the more mesic portions of western gray squirrel habitat, periodic fires and active management of oak and pine forests are necessary to halt encroachment and domination by Douglas-fir, true fir, and exotic or invasive species (Barnhardt et al. 1987, Reed and Sugihara 1987, Foster 1997). Management techniques that can reverse the impacts of fire suppression and reduce the risk of large-scale crown fires are being developed and include commercial thinning, pre-commercial thinning, pruning, planting of fire-tolerant and insect- and disease-resistant species, development of fuel breaks, prescribed fire, mechanical and hand piling of fuels and short term suppression of insects (Lemkuhl et al. 1994, Foster 1997, Agee et al. 2000, USDA 2000). The U.S. Forest Service is developing a management strategy for dry forest vegetation in the Okanogan, and other landowners also recognize the need for change in fire suppression policies. Its aim is to reduce fuel loads and decrease the density of small trees in dry forest types (USDA 2000). If implemented fully, > 2.5 million acres of forest would be affected, although only a small percentage would be considered western gray squirrel habitat. While opening the understory and thinning over-stocked stands could benefit western gray squirrel habitat, the rate and manner in which the strategy is applied will determine its effect on squirrels. Dodd et al. (2003) cautioned that Abert's squirrel populations and hypogeous fungi may be negatively impacted by wide-scale forest restoration treatments that substantially reduce basal area and the incidence of interlocking canopy trees.

Population Size and Isolation

Small population size and isolation is a potentially significant factor influencing the continued existence of western gray squirrels in Washington. Western gray squirrel populations naturally fluctuate with mast production and disease. This natural variability puts smaller populations at greater risk of local extinction. The potential for compounded effects of habitat change are great when populations have dropped to low levels. For example, dispersal by juveniles is typically advantageous in widespread and connected populations. However, it may become detrimental in isolated populations if dispersing juveniles are a net loss to the population and there is no compensating immigration. The Puget Trough population is very small and cannot be expected to persist long without augmentation. Many authors indicate that long-term survival (greater than 100 years) of isolated populations may require many more individuals than populations that occasionally exchange genetic material with other populations (Lande and Barrowclough 1987, Dawson et al. 1987, Grumbine 1990). An increasing number of studies indicate that goals to maintain viable populations of vertebrates need to be in the order of several thousands, rather than hundreds (Reed et al. 2003), although much smaller populations may sometimes persist for some time (Pacheco 2004).

In a review, Garner et al. (2005) report that based on microsatellite markers, there has been a pervasive and consistent loss in genetic diversity in mammal populations that face a demographic threat. They

concluded that by the time species receive official conservation status, they have already lost a substantial portion of their genetic variation. The isolation of small populations typically results in a loss of genetic quality that may require the introduction of individuals to counteract loss of fitness (Lacy 1987, Reed and Frankham 2003). Lack of genetic vigor may reduce the viability of populations and their ability to expand into adjacent habitat. Inbreeding depression has contributed to declines and extinctions of several species in the wild (Brook et al. 2002). Genetic health, represented by adequate genetic heterogeneity, may be an important issue in western gray squirrel populations in Washington, particularly in the Puget Trough. Warheit (2003) reported that the Washington populations of western gray squirrel showed reduced genetic diversity at all measures compared to populations in Oregon and California. Observed and expected heterozygosities in Oregon were twice that in Washington, and the number of alleles per locus is lower for each of the Washington populations compared with populations south of the Columbia River. Warheit (2003) noted that the reduction in genetic diversity may be a function of genetic drift resulting from the small population sizes in Washington.

Disease and Predation

Disease has had a significant impact on populations of western grays squirrels in Washington since at least the early 1940s. On the Oak Creek Wildlife Area in Yakima County, a mange outbreak significantly reduced the western gray squirrel population in the 1940s and 1950s (Stream 1993) and seems to have resulted in local extinction (WDW 1993). In Klickitat County, an outbreak of notoedric mange in the winter of 1998–99 affected 58% of 51 squirrels handled and 63% of the 30 animals showing signs of mange were found dead or depredated (Linders 2000, Cornish et al. 2001). Squirrels trapped on two additional sites, 2 mi and 20 mi distant also had mange, suggesting that this event was widespread (M. Linders, pers. obs.). A mast crop failure in 1998 and the resulting stress may have been a contributory factor (Cornish et al. 2001). Mange was present in the Klickitat County population at varying levels from 2000–2004 (Vander Haegen et al. 2005). Disease effects can be magnified when populations become small (e.g., black-footed ferret) (Gilpin and Soule 1986). Research is needed on the effects of mange on western gray squirrel populations, treatment of captured individuals for translocations, and factors that influence infection rates.

Other Human-related or Natural Factors

Military training. Military training activity at Fort Lewis may affect western gray squirrels (Bayrakçi 1999). Western gray squirrels are known to be wary and secretive, avoiding disturbed areas and human activity (Cross 1969, Rodrick 1986, WDW 1993). The amount of activity and the number of troops stationed on Fort Lewis has varied over time; currently, more heavy mechanized vehicles are stationed there than ever before (G. Stedman, pers. comm.), and they are currently planning the infrastructure to accommodate the training of an additional brigade (D. Clouse, pers. comm.). Military training could impact squirrels directly through disturbance during critical reproductive or foraging periods, or could result in avoidance of areas where foot soldiers are training. Indirect impacts could include habitat degradation through soil compaction and the spread of fire. Records describing the specific timing and type of training in and around oak woodlands on Fort Lewis are lacking, making it difficult to assess their effects. Training is typically periodic, primarily occurring on roads and prairies adjacent to and within oak woodlands. While there are some restrictions on maneuvering in prairies, they do not extend to oak areas.

Grazing. The specific relationship between grazing and western gray squirrel habitat requirements has not been studied. Other than heavily grazed sites where oak regeneration is prevented, the short term effects of light to moderate grazing on western gray squirrel habitat is unknown. Historical overgrazing

by livestock contributed to the existing dense and fire-prone conditions of dry eastern Washington forests (Belsky and Blumenthal 1997). The introduction of large numbers of grazers reduced the biomass and vigor of understory grasses and sedges; with reduced competition with herbaceous vegetation, more tree seedlings became established (Belsky and Blumenthal 1997). Also, by consuming the herbaceaous vegetation, grazers eliminated the fine fuels that historically carried ground fires and dense stands of saplings and pole-sized trees became established. Rummell (1951) compared two very similar isolated plateaus in Yakima County. Meeks Table, which had not been grazed, had an open park-like stand of ponderosa pine, luxuriant grasses, and low tree regeneration. In contrast, Devils Table, which had been grazed continuously for 40 years, had a sparse herbaceous layer and over 8,000 saplings (<4 in dbh) per hectare of pine, Douglas-fir, and western larch. Increment cores and fire scars indicated that both sites had a similar fire history of light ground fires, and they were similar in all other respects, except that Meeks Table was inacessible to livestock. Rummel (1951) concluded that the high tree density on Devils Table was fostered by heavy livestock grazing rather than lack of fire. In the Puget Trough, Thilenius (1968) also reported that grazing caused herbaceous species to be replaced by woody species. Increased soil moisture and disturbance of the sod layer by grazing permits shrub and seedling establishment. favoring Douglas-fir (Thilenius 1968, Hedrick and Keniston 1966). Grazing often eliminates many native forbs and may inhibit growth of mycorrhizal fungi (J. Trappe, pers. comm.). Where livestock or wild ungulates are concentrated, oak-conifer communities may also be impacted by damaging root systems, altering soil moisture retention, and compacting soils (McCulloch 1940, Dunn 1998, Larsen and Morgan 1998). In locations where prescribed burns cannot be used to restore and maintain an open understory, it is unknown if livestock may have some utility in removing understory vegetation. Limited, short-term, carefully controlled grazing may be useful in thinning young, dense, even-aged oak stands (Larsen and Morgan 1998). The long term effect of livestock appears to be an increase in woody understory (Rummel 1951, Belsky and Blumenthal 1997). Larsen and Morgan (1998) state that grazing is not recommended where oak sprouting and sapling growth are being encouraged, within riparian zones, or where acorn production is desired but scarce.

Klickitat County is open range so some landowners who do not want grazing to occur on their land have to erect fences to exclude livestock. Grazing is widespread in Klickitat County and heavy grazing may be a localized problem in squirrel habitat. Cooperative range management plans between cattlemen and timber companies in Klickitat County are in place on some forest land. Livestock grazing is also widespread and a significant economic activity in Okanogan, Chelan and Yakima counties. Winter concentrations of elk in Yakima County have degraded some riparian habitat where squirrels were once found.

Incidental hunting mortality. While shooting western gray squirrels and other native tree squirrels is prohibited in Washington, the California ground squirrel, eastern gray and fox squirrels can be legally hunted with a small game license; they can be hunted year-round and there are no bag limits. No records are kept on the level of harvest (M. Cope, pers. comm.). This activity occurs in habitat used by western gray squirrels, which have been shot when mistaken for ground squirrels (D. Morrison, pers. comm.). No estimate is available on the level of incidental take. The potential for mortality of reintroduced western gray squirrels from shooting, particularly on WDFW lands, may require education efforts or local restrictions

Sudden oak death syndrome and related threats. In 1994–1995, a new disease, 'sudden oak death syndrome', began killing oaks in coastal California. Since then, sudden oak death has become epidemic, spreading to over 13 counties along 300 km of coastal California (Rizzo and Garbelotto 2003, OMTF 2004). Tens of thousands of trees have been killed, and infection rates range from 4–70% (Rizzo and Garbelotto 2003). Sudden oak death is caused by a newly identified species known as *Phytophthora*

ramorum, part of a group of fungus-like organisms that caused the Irish potato famine and the Port-Orford cedar root disease (UCCEMC 2001). The disease may be spread through infected wood, soil and rainwater, but is most readily transported by the movement of infected plants and plant parts. The geographic origin of this pathogen has not been determined. Unlike most *Phytophthora* species, *P. ramorum* enters through tree bark, and spreads readily in water. Inside the tree, the fungus produces enzymes that dissolve the inner layers of bark. As the tree becomes weakened, it becomes vulnerable to bark beetles, which burrow into the tree and kill it. To prevent the infection of healthy trees researchers recommend avoiding disturbance to the root zone, preventing frequent irrigation, and minimizing injuries to stems and lower limbs.

At least 30 plant species from 12 families act as hosts for the disease, and 30 additional species are potential hosts based on susceptibility to infection in laboratory inoculations (Rizzo and Garbelotto 2003, OMTF 2004). This represents almost all of the woody plant species found in mixed evergreen and redwood forests from central California to southern Oregon. Tanoaks (Lithocarpus densiflorus), coast live oaks (Quercus agrifolia), black oaks (Quercus kelloggii), and Shreve's oaks (Quercus parvula var. shrevei) are often killed by the disease. Oregon white oak and other species in the white oak group have not yet been identified as a host species for sudden oak death and the likelihood of it becoming infected is unknown. Effects on most host plants are limited to cankers and lesions on leaves and stems, or dieback of branches and shoots, but host plants also play an important role in the spread of the disease by acting as reservoirs; it is thought that forests with a diversity of plant hosts may be more susceptible to sudden oak death (Rizzo and Garbelotto 2003). In August 2001, the disease was found in Curry County, Oregon despite cooperative efforts to control its spread. In 2003, plant nurseries in Washington, Oregon, and California began reporting the disease in nursery stock (ODA 2004), and by June 2004, the disease had been detected in 125 nurseries in 17 states (OMTF 2004). Both state and federal departments of agriculture are working to restrict the movement of potential host plants, but so far the Washington State Department of Agriculture has identified the disease in 20 nurseries, all in western Washington (WSDA 2004). Infected nurseries have been quarantined under federal order and procedures to eradicate the disease are in effect.

The potential for serious negative impacts to wildlife is great, due to the hundreds of vertebrate and invertebrate species associated with western oaks (Larsen and Morgan 1998, Rizzo and Garbelotto 2003). In addition to oak trees, other host plants less affected by the disease but known to be eaten by western gray squirrels include Douglas-fir, bay laurel (*Umbellularia californica*), manzanita (*Arctostaphylos manzanita*), bigleaf maple, California hazelnut, and poison oak (Stienecker 1977, Ryan and Carey 1995a). The loss of oaks as seen in California also has the potential to cause large-scale ecosystem changes by causing shifts in preferred foods and even altering the ecology of mycorrhizal fungal communities (Rizzo and Garbelotto 2003). In addition to the impact of tree loss and associated mast on wildlife, diseased trees are structurally unstable and dry leaves can present a fire hazard.

Filbert worms. Numerous insect larvae were found feeding on in Klickitat County in 2001 (M. Vander Haegen, pers. comm.). The larvae have been identified as a form of filbert worm (*Cydia latiferreana*), a significant economic pest from the Columbia River south into Oregon and California (E. LaGasa, pers. comm.). Historical information from the region indicates that filbert worms can affect > 80% of an acorn crop. LaGasa stated that he is also aware of at least 2 introduced exotic defoliating pests on Washington oaks that have not previously been recorded in the U.S. He speculated that other pests and pathogens of oaks which are new to the U.S. or North America likely may also be present.

Introduced competitors. Introduced eastern gray squirrel and fox squirrel and Merriam's and eastern wild turkeys, may compete for food and habitat with western gray squirrels. Eastern gray squirrels currently

overlap with the range of the western gray squirrel in the Puget Trough, Chelan County, Skamania County and southwest Klickitat County. Fox squirrels overlap with western gray squirrels in the Okanogan. Where eastern gray and fox squirrels are present, they probably compete directly for the same food and nest resources and may add to the instability of marginal western gray squirrel populations. Eastern gray squirrels are more ecologically adaptable than western gray squirrels and can produce two litters per year, while western gray squirrels produce only one per year. Eastern gray squirrels often thrive in suburban areas and over the past decade, they have colonized areas from Vancouver, Washington east along the Columbia River. They were recently reported 6 mi east of Lyle in Klickitat County (B. Weiler, pers. comm.), a distance of > 79 mi from Vancouver. Western gray squirrels historically may have been found throughout this part of the Columbia River Gorge, but are now limited to the eastern third of this stretch. While eastern gray squirrels are able to thrive in urban areas where western gray squirrels cannot, they also may invade large tracts of riparian habitat formerly occupied by western gray squirrels. Many of these areas also contain abandoned nut and fruit trees, increasing the potential for successful colonization. Where eastern gray squirrels have been introduced in Europe, they are displacing the native European red squirrel (Bertolino and Genovesi 2002, Gurnell et al. 2004). A concerted effort is being made annually to control them to conserve the native red squirrel and to limit damage to public forests (Currado 1998, Dagnall et al. 1998)

Research will be needed to determine if eastern gray squirrels will become a competitive threat to western gray squirrels. Competition with eastern gray squirrels was not directly observed in studies on Fort Lewis during the 1990s (Ryan and Carey 1995b, Bayrakçi 1999). At that time, most observations of eastern gray squirrels were adjacent to residential areas (Ryan and Carey 1995b, Bayrakçi 1999), which are generally avoided by western gray squirrels in Washington. However, hair snag surveys conducted since February 2004 indicate that eastern gray squirrels have begun to colonize a number of remote locations on Fort Lewis, many miles from human developments (Fimbel 2004a).

There are no data on the potential impact of wild turkeys on western gray squirrel populations. Pine seed and acorns are primary foods of western gray squirrels and wild turkeys congregate where these foods are abundant. Turkeys have been introduced numerous times in Washington over a period of 80 years (Cope et al. 2003). Prior to increased turkey augmentation in the late 1980s, populations were small and in limited areas; annual harvest averaged 65 birds/year. Recent releases included: 268 eastern wild turkeys in Thurston, Pacific, Grays Harbor, and Mason counties in 2000; 700 Merriam's in Chelan and Okanogan counties in 2001–2002; and 574 Merriam's turkeys in Kittitas and Yakima Counties during 1999–2001 (Cope et al. 2003). No turkeys were released near populations of western gray squirrel (Cope et al. 2003). These and other translocations in the last 20 years have been very successful and the wild turkey harvest in 2002 exceeded 5,000 birds (Cope et al. 2003).

Turkeys are expanding their range in the Klickitat, Okanogan, and Puget Trough regions. Turkeys were commonly seen on sites used by western gray squirrels throughout Klickitat County during squirrel surveys conducted from 1994–1997 (M. Linders, pers. obs.). In 2003, the turkey population in Okanogan County was thought to be increasing and expanding its range, colonizing tributary streams of the lower Methow (Cope et al. 2003). The population in the Puget Trough also may be increasing and expanding its range; turkeys may eventually overlap with squirrels in the Puget Trough and the Okanogan. Research is needed to determine if turkeys have an adverse impact on squirrel populations that could affect recovery efforts.

CONCLUSIONS

The western gray squirrel is a state threatened species with three separate populations in Washington, estimated to total several hundred individuals. Conifer dominated stands of large diameter pine and oak with interconnected crowns provide the best habitat for western gray squirrels in Washington. High quality habitat is limited and population densities are low relative to populations in Oregon and California. The isolated nature of the three populations and the potential for fragmentation within them pose added risks to populations.

The primary threat to the squirrel is habitat loss and degradation resulting from a combination of development, road building, and logging, as well as an altered fire regime due to historical over-grazing and fire suppression. Habitat changes affect squirrels both directly and indirectly by diminishing the food supply, altering or destroying nest sites and escape cover, and increasing the risk of death by disease, automobiles and predation. Western gray squirrel habitat is naturally fragmented and is, therefore, easily eroded by the destruction of natural corridors such as riparian areas. Disease and road-kill are sources of mortality that may periodically or chronically depress populations. Introduced eastern gray squirrels and wild turkeys, and California ground squirrels may be competing with some populations. Fox squirrels also appear to be expanding their range in the state and may pose an added threat in the future.

Research is needed to determine the effect of timber harvest on western gray squirrel populations. Timber harvest that removes large pines and reduces canopy closure below 50% and development that removes oaks and fragments habitat likely reduce squirrel populations. Cooperative management plans with public and private landowners could help to improve habitat quality and prevent further loss and degradation of oak-conifer communities.

The western gray squirrel population in the Puget Trough will require aggressive intervention to prevent extinction. Surveys that documented the presence of western gray squirrels recently on the Yakama Reservation are encouraging; additional surveys are needed to better determine the distribution and size of this population and the population in the Okanogan region. Cooperative recovery projects could substantially increase the number and distribution of squirrels in all three regions where squirrel populations currently exist.

PART TWO: RECOVERY

The three remaining populations of western gray squirrels in Washington are isolated from each other and are likely to remain so in the future. Recovery will involve partnerships with federal, state, and local agencies and private conservation groups and landowners. The majority of occupied squirrel habitat in Puget Sound is managed by the Department of Defense, in the Klickitat is under private ownership, and in the Okanogan is managed by the US Forest Service and private landowners. Incentive programs and partnerships may prove helpful to allow private landowners to retain functional western gray squirrel habitat and make sustainable timber production a viable option. Recovery will need to address maintaining and increasing the current populations, expanding those populations into adjacent areas and establishing additional populations. Some portions of the former range – such as those where little oakconifer woodland remains and where there are many roads and urban or suburban development – are not likely to be restored to a condition suitable for western gray squirrels. Some intervening areas of unoccupied habitat may, however, serve a connectivity function, particularly in the Cascade Mountains, and possibly lands between the Puget Sound to the Columbia River in the areas described by Cassidy et al. (1997) as the Cowlitz River and Willamette Valley Vegetation Zones. Factors that need to be addressed for recovery include protection and enhancement of populations and habitat, and determining and addressing other factors limiting populations.

Squirrel recovery areas. Western gray squirrel recovery activities will occur in the 3 regions currently occupied by western gray squirrels and in areas that had historic squirrel records (Fig. 5). Conservation activities in the 3 regions with existing populations will focus on protecting and augmenting those population as needed, and protecting and restoring habitat. Additional areas that historically supported squirrels should be evaluated for the feasibility of reintroductions; sites to evaluate include the Oak Creek and Wenas Wildlife Areas. Recovery action priorities are identified for each of these areas (Table 10). Habitat that may be suitable in areas adjacent to and between the 3 regions with extant populations should be managed to provide connectivity. Squirrels might be able to disperse through or occupy scattered locations between the Klickitat and Okanogan (Chelan and Kittitas counties) and along the Columbia Gorge west of Klickitat County, and in the Puget Trough between the Puget Sound and Klickitat populations.

Table 10. Population presence, relative habitat condition, and recovery action priorities for 3 western gray squirrel populations and 2 potential reintroduction sites in Washington

gray squirrei populations	and 2 poter	mai remuc	duction site	o iii vvas	mington.				
Region	Known	Habitat	Recovery action priority ^a						
	population present	condition	condition Augment ^b	Monitor	Survey	Map Habitat	Improve habitat	Research limiting factors	
Klickitat Region	Yes	Varied		1	2	2	1	1	
Okanogan Region	Yes	Varied	2	1	1	1	1	1	
Puget Trough Region	Yes	Degraded	1	1	1	1	1	1	
Oak Creek Wildlife Area	No	Varied	2			3	3		
Wenas Wildlife Area	No	Varied	2			3	3		

^a Priority 1 = high; 2 = medium; 3 = low

^b Augmentation or reintroduction may be required to establish or enhance breeding populations.

RECOVERY GOAL

The goal of the recovery program is to restore and maintain healthy populations of western gray squirrels in a substantial portion of the species historic range in the state.

INTERIM RECOVERY OBJECTIVES

More information on the amount of suitable habitat available and western gray squirrel population dynamics is expected to become available in future years which will aid in refining recovery objectives. In the interim the following recovery objectives have been developed. These objectives are based on current knowledge and principles explained in the rationale.

The western gray squirrel will be considered for downlisting to State Sensitive when:

- 1) the following population levels are achieved:
 - a total population of 3,300 adult western gray squirrels in the Klickitat region;
 - a total population of 1,000 adult western gray squirrels in the Okanogan region;
 - and a population of >300 adults is restored and maintained in the Puget Trough;
- 2) Management plans, agreements, regulations, and/or other mechanisms are in place that effectively protect the habitat values for western gray squirrel populations.

Rationale

Recovery goal. The goal of the recovery plan for the western gray squirrel in Washington is to restore and maintain healthy populations in a substantial portion of their historic range in Washington. Healthy populations would be large enough to recover from fluctuations due to disease and extremes in weather and adapt to changes in habitat. This will require increasing the number and distribution of western gray squirrels in the state.

Recovery objectives. A 'viable' western gray squirrel population relates to its size, distribution, and ability to maintain genetic heterogeneity over the long-term. It also relates to the ability of a population to withstand fluctuations in population and recruitment associated with annual variation in food supplies, predation, disease and habitat quality. Lack of genetic health may be reflected in declining productivity and hence in declining population size, regardless of other factors such as habitat. There is no objective definition of what constitutes a 'viable' population, but generally a minimum viable population is the smallest size at which populations can maintain genetic variability over time. Many conservation biologists believe that a population of a few thousand or more is desirable for long-term persistence (Frankham et al. 2002, Reed et al. 2003). Smaller populations are subject to erosion of genetic diversity and at higher risk of decline and eventual extinction as a result.

Populations of western gray squirrels are difficult to estimate, but it is the 'effective population' that determines whether the population is large enough to maintain its genetic health and avoid inbreeding. The effective population (N_e) is the proportion of a population (N_e) that can be expected to pass on their genetic information from one generation to the next, or the "genetically effective population size" (Frankham et al. 2002). In order to estimate the minimum viable population size for western gray

squirrels in Washington, the effective population size needs to be determined (Reed et al. 1986). N_e is affected by fluctuations in population size, variance in litter size, and unequal sex ratio (Frankham 1995). Population fluctuations are the most important factor influencing the effective size of a population and are a well-established feature of the population dynamics of tree squirrels (Gurnell 1987). In general, an N_c of 500 is the minimum N_e that could be expected to maintain the species evolutionary potential (Frankel and Soulé 1981, Frankel 1983, Reed et al. 1986, Frankham et al. 2002:530). The relationship between the census population (N) and N_e is unknown for western gray squirrels because of the lack of sufficient survey data and understanding of demography and population dynamics. Charlesworth (1994) estimated the ratio of N_e/N for eastern gray squirrels at 0.59, but he did not include the effect of population fluctuations, the most important factor in reducing N_e below N for many species (Frankham 1995, Vucetich and Waite 1998). Frankham et al. (2002) reviewed estimates of N_c from 192 studies of a wide variety of taxa, and found that for populations with long term census data, N_e averaged 11% of the census population (N). There were no squirrel studies that considered the effect of population fluctuations, but studies of other mammals have reported N_e/N ratios of 0.069 for bison (Bison bison), 0.18 and 0.59 for northern hairy-nosed wombat (Lasiorhinus krefftii), 0.44 for bighorn sheep (Ovis canadensis), 0.18-0.43 for Rodrigues fruitbat (Pteropus rodricensis; included adult+juveniles), and 0.42-0.68 for rabbits (Oryctolagus cuniculus). In these cases, N was the population of adults, except for the Rodrigues fruitbat study. Western gray squirrels seem to fluctuate, perhaps dramatically as a result of disease, so the N_e/N is likely to be near the low end of this range. If we assume a N_e/N ratio of 0.15 for western gray squirrels, this indicates that an adult population of >3,300 western gray squirrels may be needed to provide the desired N_e of 500 to maintain genetic diversity and be considered a viable population. Additional research is needed on the population dynamics of Washington populations to determine the effective population size and whether 3,300 would constitute a viable population.

Washington currently has 3 separate populations of western gray squirrels. Ideally, each population would be >3,300 adults, but the Klickitat may be the only region able support that many. Habitat improvements and translocations may allow the Klickitat and Okanogan populations to increase substantially. The average spring density of squirrels on the Klickitat Wildlife Area is estimated to be 0.185 squirrels/ha (Vander Haegen et al. 2005), but the wildlife area may have the highest density of western gray squirrels in Washington. A population of 3,300 would require 33,000 ha with an average density of 0.1 squirrels/ha, but 3,300 adults with home ranges averaging the size reported for the Klickitat might require >132,000 ha (40 ha/squirrel; assumes 50 ha home ranges with 20% overlap). The 2002 revision of the Rodrick (1999) map of suitable habitat in Klickitat County identified about 155,000 ha, but portions of this habitat may be only marginally suitable Douglas-fir types or otherwise be in an unsuitable condition. Additional work will be needed to refine habitat mapping and estimates of the amount of habitat needed to support western gray squirrels in this and other region.

The Okanogan region appears to have substantial area of forest types that may contain habitat, but how much is suitable for western grays squirrels is unknown. This region lacks the oak component present elsewhere and represents the northern extreme of the species range and home range sizes are about twice as large in the Okanogan than in Klickitat County (Gregory 2005). A better understanding of habitat use there is needed to improve delineation of suitable habitat in the Okanogan and determine if a population of 1,000 squirrels is an appropriate recovery objective. Maintaining a healthy population in the Okanogan may require periodic infusion of squirrels from elsewhere to avoid a decline in genetic diversity.

The Puget Trough cannot support a population large enough to be considered viable for the long term (i.e.>100 years) without periodic augmentation. This zone contains about 6,424 ha of oak types, much of it in scattered patches (Ryan and Carey 1995a, GBA Forestry 2002, Chappell et al. 2001), and it may not be able to support more than 300-500 squirrels. As is the case for the Okanogan, maintaining a

population in the Puget Troough may require periodic translocation of squirrels from elsewhere to maintain genetic diversity.

Ideally, the 3 squirrel populations would be connected by periodic dispersers moving between them; in this case the combined populations could be considered one and the total population considered in evaluating viability. The amount of immigration needed to connect squirrel populations genetically is not known, but generally movement of 1–10 individuals per year is enough to prevent genetic isolation (Mills and Allendorf 1996); this assumes that these dispersing individuals breed successfully and movement is not in one direction. Although some suitable habitat may exist between the 3 populations, the distances are great and the intervening habitat may be marginal at best, so the 3 populations may never exchange individuals without direct intervention. Recovery of viable populations may require maintaining genetic connectivity between the separate populations by a program of translocations and genetic monitoring, but wider distribution of western gray squirrels will reduce the risk to populations from stochastic events, such as mange epidemics, mast crop failure and wildfires.

Meeting recovery objectives will require improvements in habitat quality, increases in population numbers and expansion of occupied areas. Once the recovery objectives are achieved, the species will be evaluated for down-listing from Threatened to Sensitive. A state Sensitive species is defined as a species "...that is likely to become endangered or threatened in a significant portion of its range within the state without cooperative management or removal of threats" (WAC 232-12-297). Once the western gray squirrel is down-listed to Sensitive, a management plan would be prepared outlining management needs and objectives to de-list the species. Recovery objectives may be modified as more is learned about the habitat needs, disease, and population structure of western gray squirrels. Data on vital rates, dispersal and population dynamics, as well as a better understanding of habitat needs and habitat capability, are necessary to more accurately assess what population sizes are needed and possible to achieve with available habitat.

RECOVERY STRATEGIES AND TASKS

1. Monitor and survey western gray squirrel populations in Washington.

1.1 Monitor the status of known western gray squirrel populations.

1.1.1 Develop protocols for long-term monitoring of squirrel populations..

Monitoring of western gray squirrel populations will be needed to determine when recovery objectives are achieved, to detect western gray squirrel population changes, and to understand any periodicity and consequences of disease outbreaks, crop failures and other factors influencing population persistence. Protocols need to be developed that describe the procedure, frequency and extent of monitoring sufficient to determine occupancy, distribution, and abundance of squirrels. These may include live-trapping, and sight, nest, or hair snag surveys. While observation of active nests may be useful for detecting presence of squirrels, it may not be useful as a long-term indicator of population trends because of difficulties with persistence of nest materials, changes in color and condition of nest materials within and between years, and timing of surveys. Techniques such as hair snag surveys may prove to be useful for detection and long-term monitoring (Fimbel 2004). A rigorous test of survey

methodology is needed to evaluate the efficacy of different monitoring techniques for assessing occupancy, numbers of squirrels, and population trends.

1.1.2 Delineate squirrel analysis units within recovery areas.

Subdivide recovery areas with the input of a working group or cooperators to facilitate monitoring surveys and other management activities. These could be done using watershed boundaries or other appropriate or useful subdivisions of the recovery zone. Sampling should be well distributed within suitable habitat in each recovery zone.

1.1.3 Monitor population trends.

With the assistance of cooperating agencies, monitor western gray squirrel populations in Washington with periodic surveys according to the protocols developed. Revise population estimates as data becomes available.

1.2 Survey vegetation types that may contain western gray squirrel habitat to further delineate Washington distribution.

Surveys should be conducted in potentially suitable habitat to identify areas where additional squirrel colonies may exist. Systematic surveys should be conducted where habitat quality or sighting evidence indicates western gray squirrels may be present. Hair snag surveys, trapping or baiting should be used, if necessary, to confirm presence of western gray squirrels. Areas adjacent to known or recently occupied sites should be a higher priority than areas with limited historic evidence or lower- quality habitat.

1.3 Facilitate cooperative surveys, monitoring, and data collection and advise recovery actions.

- 1.3.1 Form one or more working groups of interested cooperators to facilitate coordinated surveys and information exchange.
- 1.3.2 Coordinate cooperative survey efforts and data exchange with the U.S. Forest Service, WDNR, Yakama Nation, Fort Lewis, McChord AFB, timber companies, conservation organizations and other cooperators.

Work with the partners through the working group(s) to develop survey techniques and protocols and coordinate monitoring of occupied habitat and surveys of habitat that appears to be suitable.

1.3.3 Maintain a statewide database of western gray squirrel survey efforts and detections.

The Wildlife Survey Data Management (WSDM) section at WDFW, Olympia, currently maintains a statewide database of survey information on western gray squirrels. To be fully effective, area surveyed, along with positive and negative results, must be reported to WSDM to insure accurate and efficient retrieval and to avoid duplication of efforts. Work with cooperators to solicit data on western gray squirrel surveys and results.

2. Protect western gray squirrel populations in Washington.

2.1 Identify human-related and natural sources of mortality.

Identify major mortality factors, both human-related and natural, for local populations through intensive monitoring and research activities.

2.2 Minimize factors contributing to mortality and competition

Implement management strategies that will help reduce mortality from sources such as road kill and illegal or accidental shooting. Where reintroductions or translocations are planned, evaluate the need for reducing eastern gray squirrels.

2.2.1 Reduce roadkill mortality.

Identify and prioritize road segments where roadkills are frequently occurring and work with the Washington Department of Transportation, counties, Fort Lewis, and McChord AFB to minimize road-kill mortality. Use road closures where possible, controlled access, signing, reduced speed limits and squirrel bridges to provide safe passage for squirrels across roads and reduce the likelihood that vehicles will kill squirrels on roads. A squirrel bridge has been successfully used for eastern gray squirrels in Longview, Washington and needs to be evaluated for potential use by western gray squirrels.

2.2.2 Minimize accidental and illegal killing of western gray squirrels.

Accidental and illegal shooting of western gray squirrels is not known to be a significant source of mortality, but incidents should be documented to help determine if additional education or local enforcement is needed. Shooting mortality may be a significant problem on public lands where western gray squirrel co-occur with California ground squirrels.

2.2.3 Conduct limited local control of eastern gray or fox squirrels if necessary.

Where eastern gray squirrels or fox squirrels are invading occupied western gray squirrel habitat or habitat where a reintroduction is planned, there may be a need for limited control.

2.3 Protect western gray squirrels from disturbance.

2.3.1 <u>Identify human-related disturbance factors and limit impacts in occupied squirrel</u> habitat.

Disturbance to western gray squirrels may result from noisy activities, unleashed pets, recreational development, or repeated disruption of the forest understory where squirrels search for food. If areas are identified where humans and their pets seriously inhibit nesting or foraging, work with landowners and recreationists to minimize impacts through habitat restoration, management plans and recreation planning.

Management and restoration plans should be used to mitigate the effects of these activities.

3. Augment existing populations and establish new populations.

3.1 Develop and implement an augmentation plan for the Puget Trough western gray squirrel population.

3.1.1 Develop an augmentation plan for the Puget Trough.

Assess habitat capability for maintaining the Puget Trough population through augmentation. Develop an augmentation plan in cooperation with personnel from Fort Lewis and McChord AFB for the existing population. The plan should include the number, timing, and sources for squirrels, monitoring and a detailed analysis of threats and available habitat and habitat capability to determine the expected results and likelihood of success. Consider the risks and potential benefits of using squirrels from Oregon or California. Use the results of genetic analysis (task 6.3.1) to identify the most appropriate source population(s) and determine if the source population(s) can safely withstand removal of a sufficient number of individuals.

- 3.1.2 If determined to be feasible, translocate western gray squirrels to the Puget Trough.
- 3.1.3 Monitor the survival and productivity of released individuals.

Monitor released individuals with radio telemetry, tagging, and trapping as needed to assess survival. Monitoring should be intensive enough to be able to identify the reasons for project success or failure.

3.2 Determine whether other areas are in need of augmentations or reintroductions.

- 3.2.1 Evaluate the feasibility and need for augmenting populations in the Klickitat and Okanogan regions.
- 3.2.2 Evaluate the feasibility and need for reintroductions in other parts of the historic range of western gray squirrels in Washington.

The Oak Creek and Wenas wildlife areas should be evaluated with a reintroduction feasibility study; potential problems to be addressed would be the potential for high mortality from shooting. Reintroductions have been used successfully to re-establish populations of the endangered Delmarva fox squirrel (*Sciurus niger cinereus*) in Maryland (Therres and Willey 2002, Lance et al. 2003).

3.3 Conduct augmentations or reintroductions as needed.

- 3.3.1 <u>Develop augmentation/reintroduction plans for local areas where needed.</u>
- 3.3.2 Conduct translocations of squirrels.

3.3.3 Monitor the survival and productivity of released individuals and evaluate the success of the project.

4. Protect western gray squirrel habitat.

4.1 Develop and refine statewide maps of suitable habitat within the western gray squirrel range in Washington.

The existing statewide map of vegetation types that may contain western gray squirrel habitat was based on simple models at a gross scale; a finer scale map that includes measures of habitat condition needs to be developed for recovery areas, particularly the Okanogan, and the map of suitable habitat in the Klickitat needs to be further refined. This would help identify habitat that should be surveyed or evaluated for potential reintroductions and/or habitat restoration. Data on oak habitat on the Yakama Reservation and in Skamania County needs to be added to maps of suitable habitat.

- 4.1.1 <u>Develop and implement standardized methods to map suitable western gray squirrel</u> habitat.
- 4.1.2 Analyze current habitat conditions in recovery areas.

Analyze habitat condition in areas targeted for recovery starting with occupied areas, and working outward to adjacent areas intended for connecting populations. A Habitat Suitability Index model or other model could be developed, tested, and used to evaluate habitat. Identify how and where habitat conditions lack important features such as mature pines and oaks and an open understory, and where substantial habitat losses are occurring. Actions to restore critical features should be included in forest and fire management planning.

4.1.3 <u>Develop a process to obtain information on land use and habitat alteration within the</u> western gray squirrel recovery areas and regularly update maps.

4.2 Facilitate western gray squirrel habitat protection on state and private land during timber harvest operations.

- 4.2.1 Work with landowners to develop habitat protection measures that consider the needs of western gray squirrels during timber harvest and road building.
- 4.2.2 Evaluate the current process of protecting western gray squirrels and habitat during forest practices.

Current guidelines for protection of western gray squirrel habitat on state and private lands rely on landowner agreements to apply western gray squirrel guidelines for individual timber harvest activities. These need to be evaluated to determine if they are successfully protecting western gray squirrel habitat values.

4.2.3 Explore alternative ways and incentives for preserving and enhancing western gray squirrel habitat values on state and private timberlands.

Work with landowners and other interested parties to explore options and alternatives to protect western gray squirrel habitat values during timber harvest operations.

4.2.4 If a critical habitat protection rule is needed, work with the state Forest Practices

Board to develop a rule proposal for western gray squirrels, and develop strategies needed for landowner habitat management plans.

Determine if a forest practice critical habitat rule specific to western gray squirrels that applies statewide may be needed. Landowners may also develop management plans for western gray squirrels that apply to all harvest activities within western gray squirrel habitat on their ownership. Approved plans would exempt landowners from a critical habitat rule if it were developed. Work with interested landowners on strategies that could be incorporated into habitat management plans.

4.3 Provide technical assistance to counties for implementation of Critical Area Ordinances and community and open space planning efforts to minimize the effects of development on western gray squirrel habitat.

Provide counties with maps that identify western gray squirrel occurrences and habitat. Encourage clustering of houses in openings and recommend measures to protect the patch size and integrity of native oak-pine forest, and to control conifer encroachment and development of over-dense stands. Provide technical assistance during the review of development proposals and mitigation plans.

4.3.1 Work with private landowners to minimize impacts to western gray squirrel habitat from home construction and other development in rural areas.

4.4 Protect habitat by reducing the risk of catastrophic wildfires.

Not all western gray squirrel habitat is at high risk for wildfire, but where the risk of stand replacing wildfires is high, fuel treatments should be applied to reduce the intensity and rate of spread should a fire occur. Fuel loads can be reduced by thinning overstocked stands, prescribed burning, hand cutting, and removal of dense underbrush. Management of occupied habitat should be done carefully to avoid excessive disturbance during nesting and the creation of unsuitable conditions. Plan treatments with variable density thinning, retention of large trees, and to promote canopy clumpiness and interlocking canopy crowns to improve squirrel habitat, as Dodd et al. (2003) recommended for Abert's squirrel.

- 4.4.1 Reduce crown fire risk on WDFW lands and encourage appropriate fire management measures on other public lands.
- 4.4.2 Work with owners of private lands near and adjacent to WDFW and other public lands essential to western gray squirrels to maintain squirrel habitat value while reducing risk of crown fires. [Information on federal grants for fuels reduction and for developing county-wide Community Wildfire Protection Plans can be found at: http://www.nwfireplan.gov/CommunityAsst/Apply.htm]

4.5 Protect essential squirrel habitat through easements, cooperative agreements, and acquisitions.

4.5.1 <u>Use conservation easements and cooperative agreements to protect western gray squirrel habitat.</u>

The Nature Conservancy and WDFW have used conservation easements effectively to protect and manage blocks of private land, while maintaining the integrity of human communities. This approach to habitat protection and management should be considered for its potential to protect large blocks of contiguous western gray squirrel habitat. Cooperative agreements may also be used to develop management and protection strategies for western gray squirrel habitat.

4.5.2 Consider acquisitions of important habitat if there are willing sellers.

Where there are willing sellers, consider acquisition of important parcels of squirrel habitat. Facilitate protection and management by adding them to conservation lands, such as county land trusts, The Nature Conservancy, state research natural areas and natural area preserves, and state wildlife areas.

4.6 Protect western gray squirrel habitat on federal and tribal lands.

4.6.1 Work with tribes and the U.S. Forest Service to protect western gray squirrel habitat.

5. Enhance western gray squirrel habitat.

Mixed hardwood-conifer habitats, particularly those comprised of ponderosa pine and oak, may require management through timber harvest or natural disturbance in order to produce large, healthy trees and abundant mast. Habitat capability could be improved by commercial and precommercial thinning of stagnant, overstocked stands, harvest of Douglas-fir and true fir where they encroach on stands of oak and pine, planting of native mast-bearing trees and shrubs and removing invasive trees and shrubs. Non-native trees and shrubs should be discouraged as potential carriers of disease and insects. The health of native mast-producing trees should be monitored for signs of stress that could contribute to crop failures, and for signs of exotic and debilitating outbreaks of insects and disease (e.g., sudden oak death syndrome).

5.1 Enhance squirrel habitat on WDFW lands.

5.1.1 <u>Analyze current habitat conditions on WDFW lands and develop management plans to improve conditions where needed.</u>

Include western gray squirrel habitat enhancement whenever management plans are written or revised for WDFW-owned lands that have western gray squirrel habitat and are within the recovery area. Strategies might include treatments to improve forest stand conditions for pine and oak, to improve connectivity or to increase the diversity and abundance of food sources. Tasks potentially needed include facilitating access to water, protecting riparian zones from livestock and wintering concentrations of elk,

planting pines, oaks or other native mast-bearing trees and shrubs, using prescribed fire or select-cut harvest to remove encroaching Douglas-fir and other species that are favored as a result of fire suppression.

- 5.1.2 Seek grants and partnerships for habitat restoration and enhancement.
- 5.1.3 <u>Implement habitat enhancement through logging contracts, volunteer and conservation</u> corps workers as funds allow.

5.2. Facilitate western gray squirrel habitat enhancement on other public lands.

- 5.2.1 Work with the U.S. Forest Service to restore healthy oak-conifer habitat and maintain western gray squirrel habitat values while reducing the risk of stand replacing wildfires in the Klickitat and Okanogan regions.
- 5.2.2 Work with McChord AFB to develop a long-term strategy for the management and restoration of oak-conifer habitat.

Squirrel habitat on McChord AFB would benefit from plans for oak woodland and western gray squirrel management like the plans developed for Fort Lewis. Plans should include detailed management recommendations and protocols for monitoring changes in vegetation and squirrel populations.

- 5.2.3 <u>Facilitate information exchange with the Yakama Nation concerning management and</u> restoration of oak-conifer habitats on the reservation.
- 5.2.4 Work with the Bureau of Land Management and U.S. Fish and Wildlife Service to develop management and restoration plans for western gray squirrels on their lands in the recovery area.
- 5.2.5 <u>Seek funding for habitat management for western gray squirrels on other conservation</u> lands.

5.3 Encourage and facilitate habitat enhancement on private lands

Provide technical assistance to private landowners interested in protecting western gray squirrel habitat values. Facilitate grant applications for projects to enhance western gray squirrel habitat through conservation programs such as the Landowner Incentive Program and the Private Stewardship Grants Program. Washington Department of Natural Resources's Forest Landowner Stewardship Program can assist small private landowners in developing management plans. WDFW and other groups should work to encourage small, private landowners to develop management plans that include restoration and habitat enhancement projects that would be beneficial to western gray squirrels. Such projects may also provide additional benefits to landowners including fire control, aquifer recharge, wildlife value, and land value.

5.4 Develop a landscape level approach for habitat management.

Landscape-scale plans for improving habitat condition and connectivity would help ensure suitable conditions into the future. Agreements or management plans to protect nesting and foraging habitat and movement corridors should promote the production of mature trees of large-seeded, mast-producing species such as ponderosa pine and Oregon white oak and minimize disturbance of the ground surface to promote the production of hypogeous fungi.

6. Conduct research necessary to conserve and restore western gray squirrel populations.

6.1 Research and evaluate methods that can be used to monitor western gray squirrel populations.

Research may be required to determine which sampling methods are most effective. A different methodology may be needed in each region due to differences in habitat and confounding factors such as eastern gray squirrel presence. Nest condition, snow tracking, hair snag, visual and camera survey methods should be evaluated, along with other methodologies that may be effectively used.

- 6.2 Conduct research to improve understanding of western gray squirrel life history, limiting factors and habitat needs and the effect of timber harvest, development, and habitat change on habitat quality and populations.
 - 6.2.1 <u>Determine the most important factors limiting western gray squirrel populations in Washington.</u>

Limiting factors likely vary among the three regions within the western gray squirrel recovery area. Studies need to be focused in each area to determine operative factors and influences on reproduction, recruitment, survival, dispersal, and mortality on each population.

6.2.2 <u>Investigate the effects of timber harvests on western gray squirrel populations.</u>

Test the effects of a range of forest management prescriptions on squirrel populations and habitat. Test a range of prescriptions to determine thresholds of effects. Work with local timber companies, the U. S. Forest Service, and others that might be interested in a cooperative study.

- 6.2.3 <u>Determine if there is competition occurring with introduced eastern gray squirrels,</u>

 <u>California ground squirrels and wild turkeys and if so, evaluate the impacts to western gray squirrel populations.</u>
- 6.2.4 <u>Investigate the diet of western gray squirrels in Washington and determine factors affecting food availability.</u>

Fecal analysis, observational and quantitative studies should be conducted to determine if and how food quality and quantity may limit western gray squirrel

- populations in Washington. Identify dietary preferences, quantify food availability and determine the relationship between diet and reproductive success.
- 6.2.5 <u>Investigate the effects of fire management and habitat restoration on diet, dispersal, home range size, habitat use, reproduction and recruitment of western gray squirrels.</u>
- 6.2.6 <u>Develop region-specific habitat suitability models that would be useful for guiding timber harvest and habitat restoration actions.</u>

6.3 Investigate the demographics, genetics and population dynamics of western gray squirrels in Washington.

- 6.3.1 <u>Develop microsatellite markers and conduct needed genetic analysis of western gray squirrel populations to facilitate choosing source populations for translocations and using DNA for demographic monitoring.</u>
- 6.3.2 <u>Investigate demography, genetics and dynamics of western gray squirrel populations to facilitate estimates of minimum viable populations and modeling the risks of extinction.</u>
- 6.3.3 <u>Investigate the role of notoedric mange in western gray squirrel population</u> <u>fluctuations and conditions that may contribute to the incidence and severity of</u> outbreaks.

6.4 Investigate the feasibility and effectiveness of treating western gray squirrels for mange.

- 6.4.1 Evaluate the safety and effectiveness of available mange treatments for western gray squirrels captured during research and translocations.
- 6.4.2 Investigate the efficacy of treating local squirrel populations during mange outbreaks.

It may be possible to mitigate the effects of mange on local populations of squirrels, such as those on Klickitat Wildlife Area and where they have been reintroduced, using topical treatments on captured squirrels or by distributing treated food items.

- 6. 5 Develop methods of translocation of western gray squirrels.
 - 6.5.1 Evaluate protocols for the capture, transport, and release of western gray squirrels.

7. Review and revise recovery and conservation planning documents for western gray squirrel populations in Washington.

7.1 Estimate a minimum viable population of western gray squirrels.

When sufficient data is available on western gray squirrel demography, genetics, and population dynamics, revise/update estimate of a minimum viable population.

7.2 Revise recovery objectives and strategies for the western gray squirrel when needed.

Use research results and new information to update and revise the western gray squirrel recovery plan.

- 8. Coordinate and cooperate with other agencies, landowners and private groups in the conservation, protection, and restoration of the western gray squirrel in Washington.
 - 8.1 Form working groups in the 3 regions to implement recovery actions for western gray squirrels.
 - 8.2 Participate in the development of a prairie and oak woodland candidate conservation agreement in the south Puget Sound region and other cooperative planning efforts.

A candidate conservation agreement with the U.S. Fish and Wildlife Service is being developed for management of prairie and oak woodland with multiple partners, including Fort Lewis, WDFW, Port of Olympia, TNC, and others.

- 8.3 Work with the Yakama Nation, Fort Lewis, and other jurisdictions to protect known populations of western gray squirrels, and to achieve changes in habitat composition, structure, and function that will result in improved habitat conditions for squirrels.
- 8.4 Work with the U.S. Forest Service, as feasible, during implementation of the "dry forest strategy" to achieve changes in habitat composition, structure, and function that will result in improved habitat conditions for squirrels.

The dry forest strategy developed by the U.S. Forest Service could improve conditions for squirrels on federal forestlands in the Okanogan if the species is included in Forest Management Plans and it is implemented in a manner sensitive to the needs of western gray squirrels.

- 8.5 Secure funding for recovery activities.
- 8.6 Provide technical review of Habitat Conservation Plans and other plans that include coverage for the western gray squirrel.

Large timber companies may develop Habitat Conservation Plans for federally listed or candidate species that incorporate a dry forest management strategy, and this may present an opportunity to improve squirrel habitat. If a state Forest Practices critical habitat rule is adopted by the Forest Practices Board, there may be opportunities to work with private

companies on Special Wildlife Management Plans (WAC 222-16-080, Sect. 6C) for western gray squirrel protection.

9. Develop public information and education programs.

9.1 Initiate a squirrel identification and data collection project.

- 9.1.1 <u>Train biologists and volunteers in squirrel identification, survey methods, data collection and reporting to assist in survey and monitoring efforts.</u>
- 9.1.2 Expand data collection efforts and minimize incidental hunting mortality by providing identification and reporting materials to hunters.

Hunters trained in squirrel identification could contribute to data collection and monitoring efforts by reporting the location of western gray squirrels observed while in the field.

9.2 Develop or disseminate education and interpretation materials.

One interpretive sign and one pamphlet were produced by WDFW to raise awareness and assist in identification of western gray squirrels. Production and dissemination of information and education materials should be expanded. Resources should address species identification, habitat and management conflicts, opportunities for habitat enhancement, the influence of exotic species (e.g. eastern gray and fox squirrels) and artificial feeding, and habitat loss, degradation and other threats. BLM produced a guide to restoring oak habitats (Vesely and Tucker 2005)

- 9.2.1 <u>Develop educational materials on squirrel identification, conservation, and habitat</u> management.
- 9.2.2 <u>Develop and disseminate materials about the negative consequences of feeding eastern gray and fox squirrels for western gray squirrels.</u>
- 9.3 Periodically update and revise WDFW's Priority Habitats and Species (PHS) management recommendations for the western gray squirrel.

PHS recommendations represent "best management practices" used to protect western gray squirrel habitat. These were last published by WDFW in 1991 and they are currently being updated. Recent and ongoing research should be used to periodically update these recommendations to promote good stewardship of western gray squirrels and their habitat.

9.4 Conduct workshops for public and private land managers on habitat management and enhancement of pine and oak forests and woodlands to benefit western gray squirrels.

WDFW sponsored an Oregon white oak conference in 2003 that was well attended. Similar workshops for land managers could benefit management initiatives on public an dprivate lands within the western gray squirrel recovery area.

IMPLEMENTATION SCHEDULE

Identified below are the agencies, WDFW involvement, task priorities, and estimates of annual expenditures. The following conventions are used:

Priority 1 Actions needed to monitor the population and prevent the extinction of the species in Washington.

Priority 2 Actions to prevent a significant decline in population size or habitat quality, or some other significant negative impact short of extirpation.

Priority 3 All other actions necessary to meet recovery objectives.

Acronyms for other landowners and agencies are:

DFW Department of Fish and Wildlife
DOT Department of Transportation

FS USDA Forest Service

FWS USDI Fish and Wildlife Service

PT Private timber companies (Western Pacific Timberlands, SDS Lumber, The Campbell Group)

WDNR Washington Department of Natural Resources

YN Yakama Nation

Implementation of recovery strategies is contingent upon availability of sufficient funds to undertake recovery tasks.

Table 11. Implementation schedule and preliminary cost estimates for implementation of the Washington

Recovery Plan for the Western Gray Squirrel

Priority	Recovery Task	Duration	Potential Cooperators	Est. Annual Cost (\$1000's)	DFW Share ^a
1	1.1 Monitor status of known populations	ongoing	DFW, DOD, FS, FWS, PT	60	40
1	1.2 Survey suitable habitat to better define distribution	5	DFW, FS, YN, PT	15	12
1	1.3 Facilitate cooperative surveys, monitoring	5	WDFW, YN	5	3
1	2.1 Identify mortality factors for local populations	3	FS, DOD, FWS	20	10
1	2.2 Reduce sources of mortality and competition	3	DFW, DOT	20	10
2	2.3 Protect western gray squirrels from disturbance	ongoing	DFW,	5	5
1	3.1 Develop plan and implement Puget Trough augmentation	5	DFW, DOD,	50	25
2	3.2 Identify other areas where augmentation/reintroduction is feasible	cyclic	DFW,YN, FS	10	8
2	3.3 Conduct translocations as needed	10	DFW, FS, YN	40	35
2	4.1 Develop and refine suitable habitat maps	2	DFW, FS, DOD, YN	15	5
2	4.2 Protect habitat on state and private lands during timber harvest	ongoing	DFW	Tbd ^c	-
2	4.3 Assist implementation of county ordinances	ongoing	DFW	5	5

				1	
Priority	Recovery Task	Duration	Potential Cooperators	Est. Annual Cost (\$1000's)	DFW Share ^a
2	4.4 Protect habitat from wildfires	5	DFW,WDNR, FS	Tbd	-
2	4.5 Protect habitat with easements, agreements, acquisitions	ongoing	DFW, DOD, FWS	Tbd	-
2	4.6 Protect squirrel habitat of federal and tribal lands	ongoing	DFW, FS, YN, DOD	Tbd	10
2	5.1 Enhance habitat on WDFW lands	ongoing	DFW	Tbd	-
2	5.2 Facilitate habitat enhancement on other public lands	ongoing	DFW,DOD,FS, YN,FWS	Tbd	-
2	5.3 Facilitate habitat enhancement on private lands	ongoing	DFW,PT	Tbd	-
3	5.4 Develop landscape approach to habitat management	1	DFW	Tbd	80
2	6.1 Research methods for survey and monitoring	2	DFW, FS	35	25
2	6.2. Research life history, habitat needs, and management effects	10	FS, DFW, WDNR, PT	100	75
2	6.3 Investigate demographics, genetics, and population dynamics	10	DFW, FWS	12	4
2	6.4 Investigate feasibility of treating squirrels during mange outbreaks	3	DFW	50	50
1	6.5 Develop methods of squirrel translocation	5	DFW	5	5
2	7.1 Estimate minimum viable population, when possible	1	DFW	1	1
2	7.2 Revise recovery plan when needed	1	DFW	20	20
3	3 8.1 Form working groups to implement recovery actions 2 D		DFW, DOD, FS, PT	3	3
3	8.2 Participate in interagency conservation planning for oak woodland	1	WDFW,DOD, FWS	20	5
2	8.3 Work with U.S. Army, Yakama Nation, to protect/improve habitat	ongoing	WDFW	5	5
3	8.4 Work with Forest Service on dry forest implementation	5	WDFW,FS	2	1
2	8.5 Secure funding for recovery activities ongoing DFW,DOD, YN,FWS		YN,FWS	4	2
2	8.6 Review HCPs and Special Wildlife Management Plans	5	DFW, PT,WDNR	30	10
2	9.1 Initiate an identification/data collection program	ongoing	DFW, FS	4	2
3	9.2 Develop education and interpretation materials	2	DFWe	2	2
3	9.3 Revise PHS management recommendations for squirrels	1	DFW	2	2
3	9.4. Conduct habitat management workshops for land managers	1	WDNR, DFW, FS, PT	10	6

^aAnticipated DFW share of cost if funds are available.
^b Estimated total cost for 5-year period, assuming all tasks initiated during period. Some tasks may not to be needed.
^c Cost estimate to be determined.

LITERATURE CITED

- Agee, J. K. 1993. Fire ecology of Pacific Northwest forests. Island Press, Washington, D.C. 493 pp.
- Agee, J. K, B. Bahro, M. A. Finney, P. N. Omi, D. B. Sapsis, C. N. Skinner, J. W. van Wagtendonk, and C. P. Weatherspoon. 2000. The use of shaded fuelbreaks in landscape fire management. Forest Ecology and Management 127:55-66.
- Allen, D. L. 1943. Michigan fox squirrel management. Michigan Department of Conservation, Game Division Publication 100:1-404.
- Andelman, S. J., and A. Stock. 1994. Management, research and monitoring priorities for the conservation of neotropical migratory landbirds that breed in Washington State. Natural Heritage Program, Washington Department of Natural Resources, Olympia, WA.
- Asserson, W. C. III. 1974. Western gray squirrel studies in Kern County, California. Administrative Report No. 741. California Department of Fish and Game, Sacramento, CA. 32 pp.
- Audubon, J. J., and J. Bachman. 1841. Descriptions of new species of quadrupeds inhabiting North America. Proceedings of the Academy of Natural Sciences of Philadelphia 1:92-103.
- Bailey, V. 1936. The mammals and life zones of Oregon. North American Fauna No. 55:1-416.
- Barnhardt, S. J., J. R. McBride, C. Cicero, P. da Silva, and P. Warner. 1987. Vegetation dynamics of the northern oak woodland. Pages 53-58 in T. R. Plumb and N. H. Pillsbury, tech. Coordinators, Proceedings of a symposium on multiple-use of California's hardwood resources. USDA Forest Service. General Technical Report PSW-100.
- Barnum, D. A. 1975. Aspects of western gray squirrel ecology. M.S. Thesis. Washington State University, Pullman, WA. 55 pp.
- Bartels, P. 1995. Western gray squirrel survey in Okanogan and Chelan Counties, Washington. Unpublished report. Washington Department of Fish and Wildlife, Olympia, WA. 4 pp. + appendices.
- Bartels, P. 2000. Western gray squirrel survey in Okanogan and Chelan Counties, Washington. Unpublished report. Washington Department of Fish and Wildlife, Olympia, WA. 4 pp. + appendices.
- Bayrakçi, R. T. 1999. A reevaluation of the status of the western gray squirrel (*Sciurus griseus*) in Washington State, emphasizing the Puget Trough population. M.S. Thesis. The Evergreen State College, Olympia, WA. 101 pp.
- Bayrakçi, R. T., A. B. Carey, and T. Wilson. 2001. Current status of the western gray squirrel (*Sciurus griseus*) population in the Puget Trough, Washington. Northwest Science 75:333-341.
- Belsky, A. J., and D. M. Blumenthal. 1997. Effects of livestock grazing on stand dynamics and soils in upland forest of the interior west. Conservation Biology 11: 315-327.

- Bertolino, S. and P. Genovesi. 2003. Spread and attempted eradication of the grey squirrel (Sciurus carolinensis) in Italy, and the consequences for the red squirrel (Sciurus vulgaris) in Eurasia. Biological Conservation 109: 351-358
- Booth, E. S. 1947. Systematic review of the land mammals of Washington. Ph.D. Dissertation. Washington State University, Pullman, WA. 217 pp.
- Bowles, J. H. 1921. California gray squirrel as enemy to the Douglas fir. American Forests 26:26.
- Brook, B. W., D. W. Tonkyn, J. J. O'Grady, and R. Frankham. 2002. Contribution of inbreeding to extinction risk in threatened species. Conservation Ecology 6(1):16.[online] URL: http://www.consecol.org/vol6/iss1/art16.
- Brown, E. R. (ed.). 1985. Management of wildlife and fish habitats in forests of western Oregon and Washington.
 Volumes 1 and 2.USDA Forest Service, Pacific Northwest Region, Portland, OR.
- Brown, P. M. and C. H. Sieg. 1996. Fire history in interior ponderosa pine communities of the Black Hills, S. D. International Journal of Wildland Fire 6: 97-105.
- Bryant, H. C. 1921. Tree squirrels infested with scabies. California Fish and Game 7:128.
- Bryant, H. C. 1926. Gray squirrel disease still exists. California Fish and Game 2:205-206.
- Buechner, H. K. 1953. Some biotic changes in the state of Washington, particularly during the century 1853-1953.
 Research studies of the State College of Washington, Vol. 21, No. 2:154-192.
- Burt, W. H. 1943. Territoriality and home range concepts as applied to mammals. Journal of Mammalogy 24:346-352.
- Byrne, S. 1979. The distribution and ecology of the nonnative tree squirrels *Sciurus carolinensis* and *Sciurus niger* in northern California. Ph.D. Dissertation. University of California, Berkeley, CA. 190 pp.
- California Department of Fish and Game. 2000. Final Environmental Document: Resident Small Game Mammal Hunting. California Department of Fish and Game, Sacramento, CA. 153 pp. + appendices.
- California Department of Fish and Game. 2004. 2003-2004 Upland Game Bird and Small Game Mammal Regulation Summary. Web site address: www.dfg.ca.gov/fg_comm/2003/birdflyer.pdf Accessed: 3 August 2004.
- Carey, A. B. 1991. The biology of arboreal rodents in Douglas-fir forests. USDA Forest Service, Pacific Northwest Research Station, General Technical Report, PNW-GTR-276. Portland, OR.
- Carlson, B. L., D. P. Roher, and S. W. Neilson. 1982. Notoedric mange in gray squirrels (*Sciurus carolinensis*). Journal of Wildlife Diseases 18:47-348.
- Carraway, L. N. and B. J. Verts. 1994. Sciurus griseus. Mammalian Species Account No. 474:1-7.

- Cassidy, K. M. 1997. Land cover of Washington State: description and management. Volume 1 in K. M. Cassidy, C. E. Grue, M. R. Smith, and K. M. Dvornich, eds., Washington State gap analysis-final report. Washington Cooperative Fish and Wildlife Research Unit, University of Washington, Seattle. 260 pp.
- Cassidy, K. M., M. R. Smith, C. E. Grue, K. M. Dvornich, J. E. Cassady, K. R. McAllister, and R. E. Johnson. 1997.
 Gap Analysis of Washington State: An evaluation of the protection of biodiversity. Volume 5 in K. M. Cassidy, C. E. Grue, M. R. Smith, and K. M. Dvornich, eds. Washington State gap analysis-final report. Washington Cooperative Fish and Wildlife Research Unit, University of Washington, Seattle, WA. 137 pp.
- Cassidy, K. M., C. E. Grue, M. R. Smith, R. E. Johnson, K. M. Dvornich, K. R. McAllister, P. W. Mattocks, Jr., J. E. Cassady, and K. B. Aubry. 2001. Using current protection status to assess conservation priorities. Biological Conservation 97:1-20.
- Chappell, C. B., M. S. Mohn Gee, B. Stephens, R. Crawford, and S. Farone. 2001. Distribution and decline of native grassland and oak woodlands in the Puget Lowland and Willamette Valley Ecoregions, Washington. Pp 124 139 *In*, S. H. Reichard, P.W. Dunwiddie, J.G. Gamon, A. R. Kruckberg, and D. L. Salstrom (eds.) Conservation of Washington's Rare Plants and Ecosystems. Washington Native Plant Society, Seattle. 223 pp.
- Charlesworth, B., 1994. Evolution in age-structured populations. 2nd edition. Cambridge University Press.
- Cooper, C. F. 1960. Changes in vegetation, structure, and growth of southwestern pine forests since white settlement. Ecological Monographs 30:129-164.
- Cope, M., D. Base, T. McCall, J. Bernatowicz, and D. P. Anderson. 2003. Wild Turkey Status and Trend Report: Statewide. PP 188-194, in Washington Department of Fish and Wildlife. Game Status and Trend Report. Wildlife Program, Washington Department of Fish and Wildlife, Olympia, Washington.
- Cornish, T. E., M. J. Linders, S. E. Little, and W. M. Vander Haegen. 2001. Notoedric mange in western gray squirrels from Washington. Journal of Wildlife Diseases 37:630-633.
- Couch, L. K. 1926. List of small mammals from the lower Puget Sound region. Murrelet 7:27-30.
- Couch, L. K. 1928. Small mammals of the Yakima Valley, Washington. Murrelet 9:9-14.
- Crase, F. T. 1973. New size records for the western gray squirrel. Murrelet 54:20-21.
- Cross, S. P. 1969. Behavioral aspects of western gray squirrel ecology. Ph.D. Dissertation. University of Arizona, Tucson, AZ. 168 pp.
- Currado, I. 1998. The gray squirrel (Sciurus carolinensis) in Italy: a potential problem for the entire European continent. Pages 263-266 in M. A. Steele, J. F. Merritt, and D. A. Zegers (eds.). Ecology and evolutionary biology of tree squirrels. Virginia Museum of Natural History, Special Publication No. 6.
- Dagnall, J., J. Gurnell, and H. Pepper. 1998. Bark-stripping damage by gray squirrels in state forests of the United Kingdom: a review. Pages 249-261 in M. A. Steele, J. F.

- Merritt, and D. A. Zegers (eds.). Ecology and evolutionary biology of tree squirrels. Virginia Museum of Natural History, Special Publication No. 6.
- Dalquest, W. W. 1948. Mammals of Washington. University of Kansas, Museum of Natural History. Volume 2. Lawrence, KA. 444 pp.
- Dawson, W. R., J. D. Ligon, J. R. Murphy, J. P. Myers, D. Simberloff, and J. Verner. 1987. Report of the scientific advisory panel on the spotted owl. Condor 89:205-229.
- Detling, L. E. 1968. Historical background of the flora of the Pacific Northwest. Museum of Natural History Bulletin, No. 13. University of Oregon, Eugene, OR. 57 pp.
- Devine, W., and C. Harrington. 2004. Garry oak woodland restoration in the Puget Sound Region: releasing oaks from overtopping conifers and establishing oak seedlings. 16th International Conference, Society for Ecological Restoration, August 24-26, Victoria, BC.
- DOA [Department of the Army]. 1998. Five-Year Fish and Wildlife Management Plan. Fort Lewis, Washington.
- DOA [Department of the Army]. 2000. Final integrated natural resources management plan. Fort Lewis, WA. 289 pp. + appendices.
- DOA [Department of the Army]. 2003. Sustainability Implementation Plan FY03-07. Fort Lewis, WA. 62 pp.
- DOD [Department of Defense]. 2001. Forest Management Public Summary for Forestry Branch, Fort Lewis military installation, Department of Defense. 21 pp.
- Dodd, N. L., S. S. Rosenstock, C. R. Miller, and R. E. Schweinsburg. 1998. Tassel-eared squirrel population dynamics in Arizona: index techniques and relationships to habitat condition. Technical Report No. 27. Arizona Game and Fish Department-Research Branch. 58 pp.
- Dodd, N. L., J. S. States, and S. S. Rosenstock. 2003. Tasseleared squirrel population, habitat condition, and dietary relationships in north-central Arizona. Journal of Wildlife Management 67: 622-633.
- Don, B. A. C. 1983. Home range characteristics and correlates in tree squirrels. Mammal Review 13:123-132
- Dunn, P. 1998. Prairie habitat restoration and maintenance on Fort Lewis and within the south Puget Sound prairie landscape: Final report and summary of findings. Unpublished report prepared for the US Army, Fort Lewis, Washington The Nature Conservancy, Seattle, WΔ
- Everett, R. L., R. Schellhaus, D. Keenum, D. Spurbeck, and P. Ohlson. 2000. Fire history in the ponderosa pine/Douglas-fir forests on the east slope of the Washington Cascades. Forest Ecology and Management 129:207-225.
- FHWA [U.S. Department of Transportation Federal Highway Administration]. 1998. Cross-base Highway: draft environmental impact statement, major investment study, and 4(f) evaluation. Report number: FHWA-WA-EIS-98-3-D.
- FHWA [U.S. Department of Transportation Federal Highway Administration]. 2002. Cross-Base Highway, Pierce County, Washington: supplemental draft environmental impact statement. Report number FHWA-WA-EIS-02-03-DS.

- FHWA [U.S. Department of Transportation Federal Highway Administration]. 2003. Cross-Base Highway (State Route 704) Pierce County, Washington: final environmental impact statement. Report number: WA-WA-EIS-98-3-F. 3 volumes.
- FHWA [U.S. Department of Transportation Federal Highway Administration]. 2004. Record Of Decision, Federal Highway Administration State Route 704 (Cross Base Highway) FHWA-WA-WA-EIS-98-3-F, Pierce County, Washington, July 2004. 56 pp.
- Fimbel, C. 2004a. Strategies for enhancing western gray squirrels on Fort Lewis. The Nature Conservancy, Olympia, WA. 39 pp.
- Fimbel, C. 2004b. Monitoring squirrels on Fort Lewis. Draft Quarterly report April-June. The Nature Conservancy Olympia, WA. 3 pp.
- Flahaut, M. R. 1941. Exotic squirrels in the Seattle area. Murrelet 22: 63-64.
- Fletcher, R. A. 1963. The ovarian cycle of the gray squirrel, *Sciurus griseus nigripes*. M.A. Thesis. University of California, Berkeley, CA. 30 pp.
- Flyger, V. and J. E. Gates. 1982. Fox and gray squirrels: *Sciurus niger, S. carolinensis*, and allies. Pages 209-229 *in* J. A. Chapman and G. A. Feldhamer, (eds.). Wild mammals of North America: Biology, management, and economics. The Johns Hopkins University Press, Baltimore. MD.
- Foster, J. R. 1997. Westside story: restoration of a ponderosa pine forest at Fort Lewis Military reservation. Pages 217-229 *in* P. V. Dunn and K. Ewing (eds.). Ecology and conservation of the south Puget Sound prairie landscape. The Nature Conservancy, Seattle, WA.
- Foster, S. A. 1992. Studies of ecological factors that affect the population and distribution of the western gray squirrel in north central Oregon. Ph.D. dissertation. Portland State University, Portland, OR. 154 pp.
- Fowells, H. A., and Schubert. 1956. Seed crops of forest trees in the pine region of California. U.S. Department of Agriculture, Technical Bulletin 1150, Government Print Office, Washington, D.C.
- Frankel, O. H. 1983. The place of management in conservation. Pages 1-14 in C. M. Schonewald-Cox, S. M. Chambers, B. MacBryde, and L. Thomas, eds. Genetics and conservation. Benjamin/Cummings Publ. Co., Inc., Menlo Park, Calif.
- Frankel, O. H., and M. E. Soulé. 1981. Conservation and evolution. Cambridge Univ. Press, Cambridge, Mass. 327 pp.
- Frankham, R., 1995. Effective population size/adult population size ratios in wildlife: a review. Genetics Research, Cambridge 66:95-107.
- Frankham, R., J. D. Ballou, and D. A. Bricoe. 2002. Introduction to Conservation Genetics. Cambridge University Press, Cambridge, U.K. 617 pp.
- Franklin, I. R. 1980. Evolutionary change in small populations. Pages 135-150 in M. E. Soulé and B. A. Wilcox, eds. Conservation Biology. Sinauer Assoc., Inc., Sunderland, Mass.
- Franklin, J. F. and C. T. Dyrness. 1988. Natural vegetation of Oregon and Washington. USDA Forest Service,

- Pacific Northwest Forest and Range Experimental Station. General Technical Report PNW-GTR-8. Portland, OR. 417 pp.
- Garner, A., J. L. Rachlow, and J. E. Hicks. 2005. Patterns of genetic diversity and its loss in mammalian populations. Conservation Biology 19: 1215-1221.
- Gaulke, J. A. and P. A. Gaulke. 1984. Status of the western gray squirrel population in the Oak Creek Wildlife Recreation Area. Unpublished report. Washington State Game Department, Yakima, WA. 16 pp.
- GBA Forestry, Inc. 2002. A Management Strategy for Oak Woodlands of Fort Lewis, Washington. Prepared for the U.S. Army I-Corps, Fort Lewis Military Reservation and The Nature Conservancy. 47 pp.
- Gilman, K. N. 1986. The western gray squirrel (*Sciurus griseus*), its summer home range, activity times, and habitat usage in northern California. M.S. Thesis. California State University, Sacramento, CA. 71 pp.
- Gilpin, M. E. and M. E Soule. 1986. Minimum viable populations: processes of species extinction. Pp 19-34 in M. E. Soule, (ed.). Conservation Biology: the science of scarcity and diversity. Sinauer Associates, Inc. Sunderland, Massachusetts.
- Giusti, G.A. and P.J. Tinnin (eds.). 1993. A planner's guide for oak woodlands. Integrated Hardwood Range Management Program. University of California Division of Agriculture and Natural Resources, Berkeley, CA. 104 pp.
- Gregory, S., 2005. Seasonal movements and nest site selection of the western gray squirrel (*Sciurus griseus*) in the Methow River watershed. M.S. Thesis, University of Washington, Seattle.
- Grinnell, J. and T.I. Storer. 1924. Animal life in the Yosemite: an account of the mammals, birds, reptiles, and amphibians in a cross-section of the Sierra Nevada. University of California Press, Berkeley, CA. 752 pp.
- Gruell, G. E., W. C. Schmidt, S. F. Arno, and W. J. Reich. 1982. Seventy years of vegetation changes in a managed ponderosa pine forest in western Montana: Implications for resource management. USDA Forest Service, Intermountain Research Station, General Technical Report. GTR-INT-130. Ogden, UT.
- Grumbine, R. E. 1990. Viable populations, reserve size, and federal lands management: a critique. Conservation Biology 4: 127-134.
- Gurnell, J. 1987. The natural history of squirrels. Facts on File Publications, New York, NY. 201 pp.
- Gurnell, J., P. Lurz, and H. Pepper. 2001. Practical techniques for surveying and monitoring squirrels. Practice Note, Forestry Commission, Edinburgh. 12 pp.
- Gurnell, J., L. A. Wauters, P. W. W. Lurz, and G. Tosi. 2004. Alien species and interspecific competition: effects of introduced eastern gray squirrels on red squirrel population dynamics. Journal of Animal Ecology 73:26-35
- Hall, D. J. 1980. Geysers wildlife investigations: western gray squirrels. Pacific Gas and Electric Company, Department of Engineering Research. Unpublished report, No. 420-79.132. 39 pp.

- Hall, E. R. 1981. The mammals of North America. Second edition. John Wiley and Sons, New York, NY. 1181 pp.
- Halloran, M. E. 1993. Social behavior and ecology of Abert squirrels (*Sciurus aberti*). PhD. Dissertation. University of Colorado, Boulder, CO. 210 pp.
- Hanski, I. A. and M. E. Gilpin. 1997. Metapopulation biology: ecology, genetics, and evolution. Academic Press, San Diego, CA. 512 pp.
- Hanna, I. and P. Dunn. 1997. Restoration goals for Oregon white oak habitats in the south Puget Sound region.
 Pages 231-245 in P. V. Dunn and K. Ewing (eds.).
 Ecology and conservation of the south Puget Sound prairie landscape. The Nature Conservancy, Seattle, WA.
- Hansen, H. P. 1947. Climate versus fire and soil as factors in postglacial forest succession in the Puget lowland of Washington. American Journal of Science 245:1-28.
- Harrod, R. J., B. H. McRae, and W. E. Hartl. 1999. Historical stand reconstruction in ponderosa pine forests to guide silvicultural prescriptions. Forest Ecology and management 114:433-446.
- Harris, S., W., J. Cresswell, P. G. Forde, W. J. Trewhella, T. Woollard, And S. Wray. 1990. Home-range analysis using radio-tracking data-a review of problems and techniques particularly applied to the study of mammals. Mammal Review 20:97-123.
- Heaney, L. R. 1984. Climatic Influences on the life-history tactics and behavior of the North American tree squirrels. Pages 43-78 in J. O. Murie and G. R. Michener, eds. The biology of ground-dwelling squirrels. University Nebraska Press, Lincoln, NE.
- Hedrick, D. W., and R. F. Keniston. 1966. Grazing and Douglas-fir growth in the Oregon white oak type. Journal of Forestry 64:735-738.
- Ingles, L. G. 1947. Ecology and life history of the California gray squirrel. California Fish and Game Bulletin 33:139-157.
- Ingles, L. G. 1965. Mammals of the Pacific states. Stanford University Press, Stanford, CA. 506 pp.
- Johnson, C. G., R. R. Clausnitzer, P.G. Mehinger, and C.D. Oliver. 1994. Biotic and abiotic processes of eastside ecosystem: The effects of management on plant and community ecology, and on stand and landscape vegetation dynamics. USDA Forest Service, Pacific Northwest Research Station. General Technical Report. PNW-GTR-322. Portland, OR. 71 pp.
- Johnson, D. H. and T. A. O'Neil (eds.). 2001. Wildlifehabitat relationships in Oregon and Washington. Oregon State University Press, Corvallis, OR. 736 pp.
- Johnson, R. E. and K. M. Cassidy. 1997. Mammals of Washington state: Location data and predicted distributions. Volume 3 in K.M. Cassidy, C.E. Grue, M.R. Smith, and K.M. Dvornich, eds. Washington State Gap Analysis-Final Report. Washington Cooperative Fish and Wildlife Research Unit, University of Washington, Seattle, WA. 304 pp.
- Keith, J. O. 1965. The Abert squirrel and its dependence on ponderosa pine. Ecology 46:150-163.
- Kertis, J. 1986. Vegetation dynamics and disturbance history of Oak Patch Preserve, Mason, County, Washington.

- Unpublished report. Washington Department of Natural Resources, Olympia, WA.
- Kessler, R. 1990. The oak woodlands of Thurston County, Washington: mapping and description of stands. Unpublished report. Washington Department of Fish and Wildlife, Olympia, WA.
- Koprowski, J. L. 2005. The response of trees quirels to fragmentation: a review and synthesis. Animal Conservation 8: 369-376.
- Krannitz, P. G. and T. E. Duralia. 2004. Cone and seed production in *Pinus ponderosa*: a review. Western North American Naturalist 64:208-218.
- Lacy, R. C. 1987. Loss of genetic diversity from managed populations: interacting effects of drift, mutation, immigration, selection, and population subdivision. Conservation Biology 2:143-158.
- Lance, S. L., J. E. Maldonaldo, C. I Bocetti, O. H. Pattee, J. D. Ballou, and R. C. Fleischer. 2003. Genetic variation in natural and translocated populations of the endangered Delmarva fox squirrel (*Sciurus niger cinereus*). Conservation Genetics 4:707-718.
- Lande, R., and G. F. Barrowclough. 1987. Effective population size, genetic variation, and their use in population management. Pages 87-123 in M.E. Soule, ed. Viable populations. Cambridge University Press, New York.
- Lang, F. A. 1961. A study of vegetation change on the gravelly prairies of Pierce and Thurston counties, western Washington. M.S. Thesis. University of Washington, Seattle, WA. 101 pp.
- Larrison, E. J. 1970. Washington mammals: their habits, identification, and distribution. Seattle Audubon Society, Seattle, WA. 243 pp.
- Larsen, E. M. and J. T. Morgan. 1998. Management recommendations for Washington's priority habitats: Oregon white oak woodlands. Washington Department of Fish and Wildlife, Olympia, WA. 37 pp.
- Lauckhart, J. B. 1970. Rare mammals of Washington. Brochure, Washington Department of Game, Olympia, WA. 7 pp.
- Lavoipierre, M. J. 1964. Mange mites of the genus Notoedres (Acari: Sarcoptidae) with descriptions of two new species and remarks on Notoedric mange in the squirrel and vole. Journal of Medical Entomology 1:5-17
- Lacy, R.C., 1987. Loss of genetic diversity from managed populations: interacting effects of drift, mutation, immigration, selection, and population subdivision. Conservation Biology 2:143-158.
- LeConte, J. L. 1852. Description of a new species of *Sciurus*. Proceedings of the Academy of Natural Sciences of Philadelphia 6: 149.
- Lehmkuhl, J. F., L. E. Gould, E. Cazares, D. R. Hosford. 2004. Truffle abundance and mycophagy by northern flying squirrels in eastern Washington forests. Forest Ecology and Management 200: 49-65.
- Lehmkuhl, J. F., P. F. Hessburg, R. D. Ottmar, M. H. Huff and R. L. Everett. 1994. Historic and current forest landscapes in eastern Oregon and Washington, Part I: Vegetation pattern and insect and disease hazards.

- USDA Gen. Tech. Report PNW-GTR-328. Pacific Northwest Research Station, USDA Forest Service, Portland, OR. 88 pp.
- Linders, M. J. 1997. Habitat Suitability Index for the western gray squirrel (*Sciurus griseus*). Unpublished report. Washington Department of Fish and Wildlife, Olympia, WA. 28 pp.
- Linders, M. J. 2000. Spatial ecology of the western gray squirrel, (*Sciurus griseus*) in Washington: The interaction of season, habitat and home range. M.S. Thesis. University of Washington, Seattle, WA. 99 pp.
- Linders, M. J., S. D. West, and M. Vander Haegen. 2004. Seasonal variability in the use of space by western gray squirrels in southcentral Washington. Journal of Mammalogy 85: 511-516
- Lowe S., M. Browne, S. Boudjelas, and M. De Poorter. (2000) 100 of theWorld's Worst Invasive Alien Species A selection from the Global Invasive Species Database. Published by The Invasive Species Specialist Group (ISSG) a specialist group of the Species Survival Commission (SSC) of the World Conservation Union (IUCN), 12pp. First published as special lift-out in Aliens 12, December 2000. Updated and reprinted version:November 2004.
- Mace G. M., and R. Lande. 1991. Assessing extinction threats: toward a reevaluation of IUCN threatened species categories. Conservation Biology 5:148-157.
- Maser, C., B. R. Mate, J. F. Franklin, and C. T. Dyrness.
 1981. Natural history of Oregon coast mammals.
 USDA Forest Service, Pacific Northwest Forest and Range Experiment Station, General Technical Report.
 PNW-133. Corvallis, OR. 496 pp.
- Mayle B., H. Pepper and M. Ferryman. 2004. Controlling grey Squirrel damage to woodlands. Practice Note #4. Forestry Commission, UK. 16 pp.
- Mellink, E. and J. Contreras. 1993. Western gray squirrels in Baja California. California Fish and Game 79: 169-170.
- McCulloch, W. F. 1940. Oregon oak-tree of conflict. American Forests 6:264-286.
- McLaughlin, C. A. 1984. Protrogomorph, Sciuromorph, Castorimorph, Myomorph (Geomyoid, Anomaluroid, Pedetoid, and Ctenodactyloid) rodents. Pages 267-288 in S. Anderson and J. K. Jones, Jr. eds. Orders and families of recent mammals of the world. John Wiley and Sons, New York, NY.
- Micheal, E. 1940. California gray squirrels coming back to Yosemite. Yosemite Nature Notes 19:37-38.
- Mills, L.S., and F.W. Allendorf. 1996. The one-migrant-pergeneration rule in conservation and management. Conservation Biology 10: 1509-1518.
- Moffitt, J. 1930. Diseases reducing tree squirrel population in southern California. California Fish and Game 17:338-339.
- Nelson, E. W. 1899. Revision of the squirrels of Mexico and Central America. Proceedings of the Washington Academy of Sciences 1:15-110.
- Northwest Ecosystem Alliance. 2000. Petition for an emergency rule to list the Washington populations of the western gray squirrel, *Sciurus griseus*, as "threatened" or "endangered under the Endangered Species Act.

- Submitted to the U.S. Fish and Wildlife Service December 29, 2000 by Northwest Ecosystem Alliance, Bellingham, WA, and Tahoma Audubon Society, University Place, WA. 77pp.
- Noss, R. F., E. T. La Roe III, and J. M. Scott. 1995. Endangered ecosystems of the United States: a preliminary assessment of loss and degradation. U.S. Dept. of the Interior, National Biological Service, Washington, D.C. 58 pp.
- OMTF [Oak Mortality Task Force]. 2004. About sudden oak death. Web site address: www.suddenoakdeath.org Accessed: 4 August 2004.
- ODA [Oregon Department of Agriculture]. 2004. Sudden oak death. Web site address: www.oda.state.or.us/plant/ppd/path/SOD/index.html Accessed: 4 August 2004.
- ODFW [Oregon Department of Fish and Wildlife]. 1997. Sensitive species list. Portland, Oregon. 9 pp.
- ODFW [Oregon Department of Fish and Wildlife]. 2005. Oregon big game regulations. Salem, Oregon. 100 pp.
- Pacheco, L. F. 2004. Large estimates of minimum viable population sizes. Conservation Biology 18:1178-1179.
- Packard, R.L. 1956. Tree squirrels of Kansas: Ecology and economic importance. Misc. Publ. 11. University of Kansas Museum of Natural History.
- Parametrix, Inc. 1999. Cross-base highway Draft Environmental Impact Statement, Major Investment Study, and 4(F) Evaluation. Western gray squirrel genetic study, final report. Prepared for Pierce County Public Works and Utilities. Parametrix, Inc., Kirkland, WA 6 pp.
- Parametrix, Inc. 2002. Conceptual mitigation plan for the Cross-Base Highway: Oak woodland, prairie, and western gray squirrel habitat. Unpublished report. Seattle, Washington.
- Patton, D. R. 1984. A model to evaluate Abert squirrel habitat in uneven ponderosa pine. Wildlife Society Bulletin 12:408-414.
- Patton, D. R., R. L. Wadleigh, and H. G. Hudak. 1985. The effects of timber harvest on the Kaibab squirrel. Journal of Wildlife Management 49:14-19.
- Payne, E. A. 1940. The return of the California gray squirrel. Yosemite Nature Notes 19:1-2.
- Peale, T. R. 1848. Mammalia and ornithology. United States exploring expedition during the years 1838, 1839, 1840, 1841, 1842 under the command of Charles Wilkes, U.S.N.C. Sherman, Philadelphia 8:1-338 (reprint by Arno Press, New York 1978).
- Pearson, G. H. 1912. The influence of age and condition of the tree upon seed production in western yellow pine. U.S. Forest Service Circular 196. Government Printing Office. Washington, D. C.
- Peter, D. and C. Harrington. 2002. Site and tree factors in Oregon white oak acorn production in western Washington and Oregon. Northwest Science 76:189-201.
- Peter, D. and C. Harrington. 2004. Oregon white oak acorn production study: five-year report. USDA Forest Service, Pacific Northwest Research Station, Olympia, WA. 30 pp.

- Pianka, E. R. 1970. On r- and K-selection. American Naturalist 104:592-597.
- Reed, D. H., and R. Frankham. 2003. Correlation between fitness and genetic diversity. Conservation Biology 17:230-237.
- Reed, D. H., J.J. O'Grady, B.W. Brook, J.D. Ballou, and R. Frankham. 2003. Estimates of minimum viable population sizes for vertebrates and factors influencing those estimates. Biological Conservation 113: 23-34.
- Reed, J. M., P. D. Doerr, and J. R. Walters. 1986. Determining minimum population sizes for birds and mammals. Wildlife Society Bulletin 14:225-261.
- Reed, L. J. and N. G. Sugihara. 1987. Vegetation dynamics of the northern oak woodland. Pages 59-63 in T. R. Plumb and N. H. Pillsbury, technical coordinators. Proceedings of a symposium on multiple-use of California's hardwood resources. USDA Forest Service, General Technical Report PSW-10.
- Rice, I. Y. 1977. Distribution and behavior of diurnal tree squirrels in Portland, Oregon, with emphasis on the western gray squirrel (*Sciurus griseus* Ord) and the western fox squirrel (*S. niger rufiventer* e. Geoffroy St.-Hilaire). M.S. Thesis. Portland State University, Portland, OR. 58 pp.
- Rizzo, D. M., and M Garbelotto. 2003. Sudden Oak Death: endangering California and Oregon forest ecosystems. Frontiers in Ecology and the Environment 1:197-204.
- Rodrick, E. and R. Milner. (tech. eds.). 1991. Management Recommendations for Washington's Priority Habitats and Species. Washington Department of Fish and Wildlife.
- Rodrick, E. A. 1986. Survey of historic habitats of the western gray squirrel (*Sciurus griseus*) in the southern Puget Trough and Klickitat County, Washington. M.S. Thesis. University of Washington, Seattle, WA. 41 pp.
- Rodrick, E. A. 1999. Western gray squirrel habitat mapping and surveys in Washington state, 1994-1996. Unpublished report. Washington Department of Fish and Wildlife, Olympia, WA. 17 pp.
- Rolph, D. N. and C. A. Houck (compilers). 1996. Inventory of wetlands, species of concern, and sensitive habitats at McChord Air Force Base, Pierce County, Washington. Unpublished report. The Nature Conservancy, Seattle, WA. 38 pp.
- Ross, R. C. 1930. California Sciuridae in captivity. Journal of Mammalogy 11:76-78.
- Ruggiero, L. F., K. B. Aubrey, A. B. Carey, and M. F. Huff. (technical coordinators). 1991. Wildlife and vegetation of unmanaged Douglas-fir forests. USDA Forest Service, Pacific Northwest Research Station. General Technical Report PNW-GTR-285. Portland, OR. 473 pp.
- Rumble, M. A., and S. H. Anderson. 1996. Feeding ecology of Merriam's turkeys (Meleagris gallopavo merriami) in the Black Hills, South Dakota. American Midland Naturalist 136:157-171.
- Rummell, R. S. 1951. Some effects of livestock grazing on ponderosa pine forest and range in central Washington. Ecology 32: 594-607.

- Rush, E. 1989. Tall oaks, little acorns: a growing concern. Outdoor California Sept/Oct. California Dept. of Fish and Game, Sacramento, CA.
- Rushton, S. P., J. Gurnell, P.W.W. Lurz, and R. M. Fuller. 2002. Modeling impacts and costs of gray squirrel control on the viability of red squirrel populations. Journal of Wildlife Management 66: 683-697.
- Ryan, L. A. and A. B. Carey. 1995a. Biology and management of the western gray squirrel and Oregon white oak woodlands: with emphasis on the Puget Trough. USDA Forest Service, Pacific Northwest Research Station. General Technical Report PNW-GTR-348. Portland, OR. 36 pp.
- Ryan, L. A. and A. B. Carey. 1995b. Distribution and habitat of the western gray squirrel (*Sciurus griseus*) on Fort Lewis, Washington. Northwest Science 69:204-216.
- Scheffer, V. B. 1957. Notes on mammals of Washington: to Burton Lauckhart, 16 July. Unpublished field notes. 86 pp.
- Scheffer, V. B. 1995. Mammals of Olympic National Park and Vicinity (1949). Northwest Fauna 2:5-133.
- Shannon, B. J. 1922. Gray squirrel disease spreading. California Fish and Game 8:52.
- Smallwood, P.D., M. A. Steele, E. Ribbens, and W. J. McShea. 1998. Detecting the effect of seed hoarders on the distribution of seedlings of tree species: gray squirrels (*Sciuus carolinensis*) and oaks (*Quercus*) as a model system. Pp 211- 222, *In* M.A. Steele, J.F. Merritt, and D. A. Zegers (eds.) Ecology and Evolutionary Biology of Tree Squirrels. Special Publication No. 6, Virginia Museum of Natural History. 320 pp.
- Smallwood, P. D., W. Terzaghi, A. McEuen, J. E. Carlson., E. Ribbens, T. Contreras, and M. A. Steele. 2003.
 Searching for effects of trees squirrel caching behaviour on the distribution of oak seedlings (abstract). 3rd
 International Colloquium on the Ecology of Tree Squirrels. Ford Castle, Northumberland. May 2003.
- Smith, C. C. 1970. The coevolution of pine squirrels (*Tamiasciurus*) and conifers. Ecological Monographs 40:349-374.
- Stanley, A. J. 1916. Gray squirrels of the Plumas National Forest. California Fish and Game 2:112.
- Steele, M. A., and J. L. Koprowski. 2001. North American Tree Squirrels. Smithsonian Institution Press. 201 pp.
- Stephens, F. 1892. Notes on *Sciurus fossor* Peale. Zoe 3:118-119.
- Stienecker, W. E. 1977. Supplemental data on the food habits of the western gray squirrel. California Department of Fish and Game Bulletin 63:11-21.
- Steinecker, W. E., O. A. Brunetti, and B. M. Browning. 1965.
 Biological and miscellaneous data on the western gray squirrel. California Department of Fish and Game, Wildlife Investigations Laboratory
- Stienecker, W. E. and B. M. Browning. 1970. Food Habits of the western gray squirrel. California Department of Fish and Game Bulletin 56:36-48.
- Stream, L. 1993. Gray squirrel status, Region 3, 1992-93.
 Unpublished report. Washington Department of Wildlife, Yakima, WA. 8 pp.

- Sumner, L. and J. S. Dixon. 1953. Birds and mammals of the Sierra Nevada with records from Sequoia and Kings Canyon National Parks. University of California Press, Berkeley, CA. 484 pp.
- Svihla, A. and R. D. Svihla. 1933. Mammals of Clallam County, Washington. Murrelet 14:37-41.
- Swift, R. J. 1977. The reproductive cycle of the western gray squirrel in Butte County, California. University of California Press, Berkeley, CA. 78 pp.
- Tappe, P. A and D. C. Guynn, Jr. 1998. Southeastern fox squirrels: r- or K-selected? Implications for management. Pages 239-248 in M. A. Steele, J. F. Merritt, and D. A Zegers (eds.), Ecology and evolutionary biology of tree squirrels. Virginia Museum of Natural History, Special Publication No. 6. 311 pp.
- Taylor, W. P. and W. T. Shaw. 1929. Provisional list of land mammals of the state of Washington. Occasional papers
 Charles R. Conner Museum, Washington State University, Pullman, WA. 32 pp.
- Taylor, R. J. and T. R. Boss. 1975. Biosystematics of Quercus garryana in relation to its distribution in the state of Washington. Northwest Science 49:48-57.
- Therres, G. D., and G. W. Willey. 2002. Reintroductions of the endangered Delmarva fox squirrel in Maryland. Proceedings Annual Conference Southeast Fish and Wildlife Agencies 56: 265-274.
- Thilenius, J. F. 1968. The *Quercus garryana* forests of the Willamette Valley, Oregon. Ecology 49:1124-1133.
- Thwaites, R. G. 1904. The original journals of the Lewis and Clark expeditions. 8 vols. Dodd, Mead, and Co., Inc., New York, NY.
- Tivel, T. M. 1978. Species of special interest in state of Washington. Unpublished report. Washington Department of Game, Olympia, WA. 19 pp.
- Uhlig, H. G. 1955. The gray squirrel: Its life history, ecology, and population characteristics in West Virginia.
 Pittman-Robertson Project 31-R. Conservation Commission of West Virginia. 175 pp.
- UCCEMC [University of California Cooperative Extension in Marin County]. 2001. Sudden Oak Death. Web site address: http://cemarin.ucdavis.edu/index2.html Accessed: 8 November 2001.
- USDA and USDI [U.S. Department of Agriculture and US Department of Interior]. 1996. Status of the interior Columbia basin: Summary of scientific findings. USDA Forest Service, Pacific Northwest Research Station. General Technical Report PNW-GTR-385. Portland, OR. 144 pp.
- USDA [U.S. Department of Agriculture]. 2000. Strategy for management of dry forest vegetation, Okanogan and Wenatchee National Forests. Web site address: www.fs.fed.us/r6/wenatchee/ news/newsmain.htm Accessed: 8 November 2001.
- USDA-NRCS [U.S. Department of Agriculture Natural Resources Conservation Service]. 2004. Web site address:
 - efotg.nrcs.usda.gov/references/public/AL/645b.pdf Accessed: 16 August 2004.
- USFS [U.S. Forest Service]. 2000. Strategy for Management of Dry Forest Vegetation: Okanogan and Wenatchee

- National Forests. USFS Wenatchee National Forest. Available online at: www.fs.fed.us/r6/wenatche e/news/newsmain.htm Accessed: 4 August 2004.
- USFWS [U.S. Fish and Wildlife Service]. 1999. Habitat conservation planning. Endangered Species Bulletin 24: 9.
- USFWS [U.S. Fish and Wildlife Service]. 2002. 90-day Finding for a Petition to List the Washington Population of the Western Gray Squirrel as Threatened or Endangered. Federal Register [October 29] 67, No. 209: 65931-65933.
- USFWS [U.S. Fish and Wildlife Service]. 2003. Status review and 12-Month finding for a petition to list the Washington population of the western gray squirrel. Federal Register [June 10] 68, No. 111: 34628-34640.
- USFWS [U.S. Fish and Wildlife Service]. 2004. 90-day Finding for a Petition to List the Western Gray Squirrel as Endangered Rangewide. Federal Register [September 29] 69, No. 188: 58115-58119.
- Vander Haegen, M. 2001. Project proposal: Effects of controlled timber harvest on the ecology of the western gray squirrel on oak/pine communities, Klickitat County, Washington. 5 pp.
- Vander Haegen, M., S. Van Leuven, and D. Anderson. 2004.
 Surveys for western gray squirrel nests on sites harvested under approved forest practice guidelines: analysis of nest use and operator compliance. Wildlife Research Report (TFW-LWAG4-00-001). Washington Department of Fish and Wildlife, Olympia, WA. 29 pp.
- Vander Haegen, M., G.R. Orth, and L. M. Aker. 2005. Ecology of the western gray squirrel in south-central Washington. Progress Report Washington Department of Fish and Wildlife, Olympia, WA. 41 pp.
- Vaughn, T. A. 1972. Mammalogy. W. B. Saunders Co. Philadelphia, PA. 463 pp.
- Verts, B. J. and L. N. Carraway. 1998. Land Mammals of Oregon. University of California Press, Berkeley, CA. 668 pp.
- Vesely, D., and G. Tucker. 2004. A Landowner's Guide for Restoring and Managing Oregon White Oak Habitats. Bureau of Land Management, USDA Forest Service, Oregon Department of Forestry, and The Nature Conservancy. 65 pp. (Available electronically at http: www.oregonoaks.org).
- Vucetich, J. A., and T. A. Waite. 1998. Number of censuses required for demographic estimation of effective population size. Conservation Biology 12:1023-1030.
- Wade, O. and P. T. Gilbert. 1940. The baculum of some Sciuridae and its significance in determining relationships. Journal of Mammalogy 21:52-63.
- Warheit, K. I. 2003. Western gray squirrel population genetics: expanded analysis, March 28, 2003. Unpublished report. Washington Department of Fish and Wildlife, Olympia, WA. 17 pp.
- Washington Division of Game and Game Fish. 1928. Hunting and Trapping Seasons and Game Bag Limits for 1928. 84 pp.
- WDFW [Washington Department of Fish and Wildlife]. 1994. Klickitat Wildlife Area Management Plan.

- Unpublished report. Washington Department of Wildlife, Olympia, WA.
- WDFW [Washington Department of Fish and Wildlife]. 1995. Oak Creek Wildlife Area Management Plan. Unpublished report. Washington Department of Wildlife, Olympia, WA.
- WDFW [Washington Department of Fish and Wildlife]. 1997a. Colockum Wildlife Area and Swakane, Entiat, and Chelan Buttes satellites Management Plan: working draft summary. Unpublished report. Washington Department of Wildlife, Olympia, WA. 35 pp.
- WDFW [Washington Department of Fish and Wildlife]. 1997b. L. T. Murray Wildlife Area Management Plan: working draft summary. Unpublished report. Washington Department of Wildlife, Olympia, WA. 22 pp.
- WDFW [Washington Department of Fish and Wildlife]. 1999. Priority habitats and species list. Olympia, WA. 32 pp.
- WDFW/WSDOT [Washington Department of Fish and Wildlife and Department of Transportation]. 2005. Habitat Restoration and Enhancement Agreement Between the Washington Department of Fisha nd Wildlife and Washington Department of Transportation for Impacts to Wildlife Habitat Caused by Construction and Operation of State Route 704. 4 April 2005. 12 pp.
- WDNR [Washington Department of Natural Resources]. 1996. Final Environmental Impact Statement on forest practices rule proposals for: Northern spotted owl, marbled murrelet, western gray squirrel. Olympia, WA.
- WDNR [Washington Department of Natural Resources]. 2003. Natural Heritage Plan. Olympia, WA. 59 pp.
- WDW [Washington Department of Wildlife]. 1993. Status of the western gray squirrel (*Sciurus griseus*) in Washington. Unpublished report. Washington Department of Wildlife, Olympia, WA. 33 pp.
- WSDA [Washington State Department of Agriculture]. 2004. Sudden oak death. Web site address: agr.wa.gov/PlantsInsects/Diseases/SOD/default.htm Accessed: 4 August 2004.
- Wauters, L. A., and A. A. Dhondt. 1992. Spacing behavior of red squirrels *Sciurus vulgaris*: variation between habitats and the sexes. Animal Behavior 43:297-311.
- Wauters, L. A., and A. A. Dhondt. 1998. Variation in spacing behavior of Eurasian red squirrels, *Sciurus* vulgaris, in winter: Effects of density and food abundance. Pages 71-77 in M. A. Steele, J. F. Merritt, and D. A Zegers (eds.), Ecology and evolutionary biology of tree squirrels. Virginia Museum of Natural History, Special Publication No. 6.
- Weaver, H. 1961. Ecological changes in the pine forests of Cedar Valley in southern Washington. Ecology 42:416-20.
- Weigl, P. D., M. A. Steele, L. J. Sherman, and J. C. Ha, and T. L. Sharpe. 1989. The ecology of the fox squirrel (*Sciurus niger*) in North Carolina: implications for survival in the southeast. Bulletin of Tall Timbers Research Station, 24:1`-93.

- White, G. C. 1985. Optimal locations of towers for triangulation studies using biotelemetry. Journal of Wildlife Management 49:190-196.
- Wilson, T. M. and A. B. Carey. 1996. Observations of weasels in second-growth Douglas-fir forests in the Puget Trough, Washington. Northwestern Naturalist 77:35-39.
- Wright, H. A. and A. W. Bailey. 1982. Fire ecology: United States and southern Canada. Wiley-Interscience publications, New York, NY. 501 pp.

PERSONAL COMMUNICATIONS

Brian Arbogast Assistant Professor Department of Biological Sciences Humboldt State University Arcata, California

Peggy Bartels Wildlife Biologist Bureau of Land Management Burley, Idaho

Todd Bates Forest Practices Forester, Klickitat County Department of Natural Resources

Tom Blankinship Upland Small Game Coordinator California Department of Fish and Game Sacramento, California

Andrew B. Carey Principal Research Biologist USFS Pacific Northwest Forest Research Station Forestry Sciences Laboratory Olympia, Washington

Mick Cope Upland Game Biologist Washington Department of Fish and Wildlife Olympia, Washington

Larry Cooper Biologist-Furbearers and Small Mammals Oregon Department of Fish and Wildlife Portland, Oregon

Dave Clouse Wildlife Biologist Fish and Wildlife Department Fort Lewis Military Reservation Fort Lewis, Washington

Paul Dahmer Conservation Planner Washington Department of Fish and Wildlife Olympia, Washington

Carl Dugger Habitat Biologist (retired) Washington Department of Fish and Wildlife Vancouver, Washington Patrick Dunn South Sound Project Manager The Nature Conservancy Olympia, Washington

Tracy Fleming Wildlife Biologist Battle Ground, Washington

Susan Foster, (Past Chair) Oregon Fish and Wildlife Commission Oregon Department of Fish and Wildlife Portland, Oregon

Dan Grosboll Fort Lewis Program Manager The Nature Conservancy Olympia, Washington

Lynda Hofmann Area Habitat Biologist Washington Department of Fish and Wildlife Twisp, Washington

Stan Kizer Enforcement Officer-retired USFS Barlow Ranger District Mt. Hood National Forest Parkdale, Oregon

Robert Kuntz Wildlife Biologist North Cascades National Park Sedro-Woolley, Washington

Eric LaGasa Entomologist Washington Department of Agriculture Olympia, Washington

Patrick Lauridson Wildlife Biologist California Department of Fish and Game Sacramento, California

Jeff Lewis Wildlife Biologist Washington Department of Fish and Wildlife Olympia, Washington Dan Morrison Area Manager-Klickitat Wildlife Area Washington Department of Fish and Wildlife Klickitat County, Washington

Pete Ohlson USDA Forest Service Wenatchee Forest Sciences Labroratory Wenatchee, Washington

Elizabeth A Rodrick Land Conservation Manager Washington Department of Wildlife Olympia, Washington

Dave Rolph Conservation Biologist The Nature Conservancy Seattle, Washington

Ann Sprague Wildlife Biologist Okanogan-Wenatchee National Forest Winthrop, Washington

Amanda J. Stanley
PhD. Candidate
Department of Zoology
University of Washington
Seattle, Washington

Gary Stedman
Program Planner
Planning Division of Public Works
Fort Lewis Military Installation
Tacoma, Washington
Former Fort Lewis Natural Resources Manager, and
Environmental Resources Branch Chief

James M. Trappe Professor of Mycology Forest Science Department Oregon State University Corvallis, Oregon Matthew Vander Haegen Senior Research Scientist Wildlife Program Washington Department of Fish and Wildlife Olympia, Washington

Bill Weiler Area Habitat Biologist Washington Department of Fish and Wildlife Lyle, Washington

B. J. Verts Professor Emeritus Department of Fisheries and Wildlife Oregon State University Corvallis, Oregon

Merv Wolfer Assistant Wildlife Biologist Oregon Department of Fish and Wildlife Rogue District Office Central Point, Oregon

Appendix A. Historical western gray squirrel records from Washington, 1897 – 1975.

No.	County	Year	Location	Collector or source	Specimen/record type	Museum
1	Klickitat	1897	Cleveland	Fisher, W.K. and J.A. Loring	2 F, skin and skull	USNM
2	Klickitat	1897	Cleveland	Bailey, V., Loring, J.	1 M, 1 F, skin and skull	USNM.
3	Klickitat	1897	Trout Lake	Loring, J.A.	3 F, 2 M; skin and skull.	USNM.
4	Yakima	1905	Mt. Adams	Jewett, S.G.	1M, skin and skull	USNM
5	Pierce	1908	Tacoma	Bowles, J.H.	Skin and skull	USNM
6	Klickitat	1917	Outlet Falls	Shaw, W.T.	1 M, skin	CM
7	Klickitat	1917	White Salmon	Taylor, W.P.	Skin and skull	USNM
8	Pierce	1917	Puyallup	Cantwell, G.G.	M, skin and skull	USNM
9	Chelan	1918	Manson	Williams, E.	M, skin and skull	USNM
10	Klickitat	1918	White Salmon	Cantwell, G.G.	M, skin and skull	USNM.
11	Klickitat	1918	Liberty Bond, 12 mi N of Lyle	Cantwell, G.G.	2 M, skin and skull	USNM.
12	Chelan	1921	Lakeside	Fulkerson, R.C.	Skin and skull	USNM
13	Thurston	1923	Olympia	Couch, L.K.	F, skin and skull	USNM
14	Thurston	1924	Olympia	Couch, L.K.	F, skin	USNM
15	Pierce	1930	Roy	Scheffer, T.H.	F, skin and skull	USNM
16	Pierce	1930	Roy	Scheffer, T.H.	M, skin and skull	USNM
17	Pierce	1936	Spanaway	Brown, D.E.	F, skin and skull, #15079	BM
18	Pierce	1938	Spanaway Lake	Lerass, H.J.	M, skin and skull, #13859	BM
19	Skamania	1938	Underwood	Johnson, M.L.	F, skin and skull; skull crushed,#656	UPS
20	Kittitas	1938	Liberty	Bryant, F., (Scheffer 1957)	observations	
21	Chelan	1938	Cashmere	McFarland, C.		
22	Chelan	1938	Cashmere	McFarland, C. (Scheffer 1957)		
23	Klickitat	1938	3-6 mi E of Underwood	Johnson ML (Scheffer 1957)		
24	Pierce	1939	Edgewood	Slipp, J.W.		UPS
25	Pierce	1939	Orchard Pond, Ft. Lewis	Cheney, P.W.	1 M, #782	UPS
26	Klickitat	1939	Little Klickitat, 6 mi NE of Goldendale	Scheffer, V.B.	F, skin and skull	USNM.
27	Chelan		Dryden	Orcutt, H., (Scheffer 1957)	verbal account and tracks in snow Jan 1939	1
28	Klickitat		Wilson Charley Canyon	Scheffer, V.B.	3 mi S of Satus Pass	
29	Pierce	1939	W Gravelly Lake	unknown		
30	Yakima	1940	Tampico	Thornton, J. comm.to L. Stream	sightings, late 1940s - early 50'S	
31	Pierce	1941	Tacoma	Palmer, D.D.	F, skin and skull, #12275	BM
32	Pierce	1947	N. Puyallup	Scheffer, T., P.W Cheney	Shot in walnut orchard	
33	Pierce	1950	American Lake	Kiser, B.	2 skins#633, 635.	UPS
34	Yakima	1950	Ahtanum Guard Station	Mondor, B. (Stream 1993)	Observed, 1940'S and 1950'S	
35	Pierce	1950	26TH and Washington, Tacoma	Johnson, M.L.		
36	Pierce	1950	American Lake	Durham	Spec.MLJ 1248	UPS?
37	Pierce	1951	Spanaway	Johnson, M.L.	2 M, 1 F, skins/skulls #3147-3149	UPS
38	Pierce	1951	Spanaway	Johnson, M.L.	3 juv. M, 1ad. M, 1ad F;	UPS

No.	County	Year	Location	Collector or source	Specimen/record type skins/skulls#2804-2808	Museum
39	Pierce	1951	Spanaway	Johnson, M.L.	1 M, 2 F, skins and skulls #2682, 2683, & 2684	UPS
40	Pierce	1951	Spanaway	Johnson, M.L. (from Denny)	Spec# MLJ1272,	[UPS?]
41	Pierce	1952	Spanaway	Johnson, M.L.	F, skin and skull	CM
42	Thurston	1956	Waldrick Rd betw Offut & McIntosh Lks.	Shultz, D		
43	Chelan	1960	Swakane Canyon	USFS Wenatchee NF files		
44	Chelan	1964	Eagle Creek	Patterson, J. (Barnum 1975)		
45	Chelan	1964	Ribboncliff Canyon	Patterson, J. (Barnum 1975)		
46	Kittitas	1966	Tarpiscan Creek	Patterson, J. (Barnum 1975)		
47	Chelan	1966	Purtteman Gulch	Patterson, J. (Barnum 1975)		
48	Chelan	1966	Swakane Canyon	Patterson, J. (Barnum 1975)		
49	Chelan	1966	Tumwater Canyon	Patterson, J. (Barnum 1975)		
50	Yakima	1967	Ahtanum	Howe, B., E. Bowhays files	1 indiv. seen	
51	Chelan	1967	Sunnyslope	Patterson, J. (Barnum 1975)		
52	Chelan	1967	Byrd Canyon	Patterson, J. (Barnum 1975)		
53	Chelan	1967	Steiliko Canyon	Patterson, J. (Barnum 1975)		
54	Chelan	1968	Grade Creek	Patterson, J. (Barnum 1975)		
55	Chelan	1969	Stehekin Rd, 2.0 km NW of Harlequin Bridge	Wills, H., Nat'l Park Service		
56	Chelan	1969	Stehekin Ranger Station	National Park Service		
57	Chelan	1969	Sanders Canyon	Patterson, J.		
58	Chelan	1969	Roaring Creek	Barnum (1975)		
59	Okanogan	1969	Gold Creek	Barnum (1975)		
60	Chelan	1969	Manson-Antilon Lake	Patterson, J. (Barnum 1975)		
61	Okanogan	1969	Early Winters Creek	Barnum (1975)		
62	Chelan	1969	Knapp Coulee	Patterson, J. (Barnum 1975)		
63	Chelan	1969	Johnson Creek	Patterson, J. (Barnum 1975)		
64	Okanogan	1969	Libby Creek	Barnum (1975)		
65	Okanogan	1969	Buttermilk Canyon	Barnum (1975)		
66	Pierce	1969	McKenna	Smallwood, G., WDG.		
67	Okanogan	1970	Rat Lake	Barnum (1975)		
68	Okanogan	1970	Brewster	Barnum (1975)		
69	Pierce	1972	Harts Lake Rd	Allen, E.	1 M, skin and skull#28298	UPS
70	Yakima	1972	3 mi up Cowiche Crk from Naches R.	Carter, M. to E. Bowhays	1 observed	
71	Yakima	1972	Naches R., 2 mi above mouth Cowiche Crk	Kidd, A., E. Bowhays files.	1 observed	
72	Okanogan	1972	Lower Black Canyon			
73	Pierce		Nisqually River on Military Rd	Mericle, E		
74	Pierce	1972	Ft Lewis Golf Course	Mericle, E		
75	Thurston	1972	Fiander Lk, Ft Lewis	Mericle, E.		
76	Thurston	1972	Rochester	Brent, H.		
77	Pierce	1972	Chambers Creek Rd	Swanson C., WDG (Barnum 1975)		

No.	County	Year	Location	Collector or source	Specimen/record type	Museum ^a
78	Pierce	1972	S Tacoma Game Farm	Angerman B.	Observed spring, summer	
79	Thurston	1972	McAllister Springs	Zimmerman D. (Barnum 1975)		
80	Thurston	1972	Gate	C. Swanson (Barnum 1975)		
81	Thurston	1972	Lake St. Clair	Barnum (1975)		
82	Okanogan	1972	Shular Rd, Black Cyn	Marr, N. WDG	Seen 1972; 2 indiv 1979	
83	Okanogan	1972	Black Canyon Crk	R. Brady, (WDG 1978)		
84	Pierce	1973	Pt. Defiance Park	Roache, B.C.	1 M, skin and skull,#28299.	UPS
85	Okanogan	1973	0.5 mi S of mouth Gold Creek, Methow Valley	Demiter, J.	F, skin	CM
86	Chelan	1973	Rainbow Falls, Stehekin R. Valley	WASEM, R - NPS		
87	Chelan	1973	Rainbow Falls	North Cascades Nat'l Park (Barnum 1975)	Tracks seen	
88	Grays Harbor		Central Park area.	Brent, H.	observed	
89	Grays Harbor	1973	Oakville	Barnum (1975)		
90	Chelan	1973	Oklahoma Gulch nr Chelan	WDG 1973	Remnant population	
91	Yakima	1974	Tieton River	Schrindel, G. (Stream 1993)	Road kill	
92	Yakima	1974	1 mi below conflu. S and M Fork Cowiche Crk	Scherer, R & L. Konen, WDW	1 observed	
93	Yakima	1974	1 mi E Trout Lodge	Harber, F., E. Bowhay files	Road kill	
94	Pierce	1974	Ft. Lewis	Ft Lewis staff	1 indiv	
95	Pierce	1974	Ft. Lewis	Ft Lewis staff	2 indiv	
96	Pierce	1974	Ft. Lewis	Ft Lewis staff	5 indiv	
97	Pierce	1974	Ft. Lewis	Ft Lewis staff	8 indiv	
98	Okanogan	1974	1.5 mi N of Alta Lake	Demiter, J #74-146	1 F	
99	Thurston	1974	2 mi N of Tenino,RR pass on Old 99	Thorniley, M. WDG	Seen for past 20 years	
100	Chelan	1974	25-Mile Creek	J. Patterson (Barnum 1975)	Regularly observed	
101	Thurston	1974	Waldrick Rd	Barnum (1975)		
102	Chelan	1975	Stehekin Rd about 0.4 km N of Rainbow Crk.	Wasem, R – Nat'l Park Service		
103	Thurston	1975	Ft. Lewis	Ft Lewis staff	1 indiv	
104	Pierce	1975	Ft. Lewis	Ft Lewis staff	1 indiv	
105	Pierce	1975	Ft. Lewis	Ft Lewis staff	1 indiv	
106	Pierce	1975	Ft. Lewis	Ft Lewis staff	3 indiv	
107	Pierce	1975	Ft. Lewis	Ft Lewis staff	4 indiv	
108	Pierce	1975	Ft. Lewis	Ft Lewis staff	6 indiv	
109	Pierce	1975	Ft. Lewis	Ft Lewis staff	7 indiv	
110	Yakima	1975	Toppenish Crk Steep Canyon, elev. 1600 ft	, Laumeyer, P USFWS	15-20 indiv.	
111	Pierce	1975	Western State Hospital	Chappell, C	Also seen 8-8-72.	

^aMuseum abbreviations: USNM = U. S. National Museum, Smithsonian Institution; CM = Conner Museum, Washington State University, Pullman; BM = Burke Museum, University of Washington, Seattle; UPS = Slater Museum, University of Puget Sound, Tacoma.

^bM= male, F= female, Numbers are museum specimen numbers.

Appendix B. Tree squirrel hunting seasons in Washington from 1922 to 1954^a

Year	Counties ^b	Season description	Season dates ^c	Bag Limit
1922-	All counties	Gray squirrel, fox squirrel,	Closed	-
1923		black squirrels		
1924	Klic, Yak, Oka, Che, Clar, Cow, Thu	Fur-bearing animals	1 Oct31 Mar.	No limit
	Pie	Fur-bearing animals	1 Oct1 Mar.	No limit
	GrH, Lew, Ska, Clar, Cow	Fur-bearing animals	1 Nov31 Mar.	No limit
1925	Yak, Che, Oka, Thu	Fur-bearing animals	1 Oct1 Apr.	No limit
	Klic,	Fur-bearing animals	1 Oct – 31 Mar	No limit
	Pie	Fur-bearing animals	1 Oct – 1 Mar	No limit
d	Cla, Cow, Lew, GrH, Ska	Fur-bearing animals	1 Nov31 Mar	No limit
1926 ^d	Klic, Kit, Yak, Che, Oka, Clar, GrH, Thu, Ska	Other game animals	15 Sep1 May	No limit
	Lew	Other game animals	1 Oct30 Apr	No limit
	Cow	Other game animals	1-31 Oct.	No limit
	Pie	Gray squirrels	1-12 Oct.	No limit
1927	Klic, Oka	Other game animals	15 Sep1 May	No limit
	Cow	Other game animals	15 Sep30 Dec.	No limit
	Pie	Gray squirrel or black squirrel	1-15 Oct.	5/day
	Che, Lew, GrH, Thu, Ska	Other game animals	Closed	-
	Yak	Gray squirrel	Closed	-
	Cla	Gray or black squirrel	Closed	-
1928	Oka	Gray squirrel, black squirrel	16 Sep30 Apr.	No limit
	Thu	Gray squirrel, black squirrel	1 Oct1 Dec.	No limit
	Cow	Gray squirrel, black squirrel	1 Oct – 30 Nov	No limit
	Klic	Gray squirrel, black squirrel	15 Sep15 Oct.	3/day;7/wk;30/sea
	Pie	Gray squirrel, black squirrel	1-15 Oct.	No limit
	Clal ^e	Gray squirrel, black squirrel	1 –21 Oct	No limit
	PdO ^e	Gary squirrel, black squirrel	15 Oct – 1 Apr	No limit
1000	Kit, Yak, Che, Clar, Lew, GrH, Ska	Other game animals	Closed	-
1929	Thu	Gray squirrel, black squirrel	1 Oct1 Dec.	No limit
	Pie	Gray squirrel, black squirrel	1-31 Oct.	No limit
	Klic	Gray squirrel, black squirrel	15 Sep15 Oct.	Season limit 20
	Clal, Jef ^e	Gray squirrel, black squirrel	1 –21 Oct	No limit
	Yak, Che, Oka, Clar, Cow, Lew, GrH, Ska	Other game animals	Closed	-
1930	Pie, Thu	Gray squirrel, black squirrel	1 Oct30 Nov.	No limit
	Klic, Kit, Yak, Che, Oka, Clar, Cow, Lew, GrH, Ska	Other game animals	Closed	-
	Clal, Jef ^e	Gray squirrel, black squirrel	1 –21 Oct	No limt
1931	Pie, Thu	Gray squirrel, black squirrel	1 Oct30 Nov.	No limit
	Klic	Gray squirrel, black squirrel	1-21 Oct.	3/day
	Clal ^e	Gray squirrel, black squirrel	1 - 21 Oct	No limit
	Jef ^e	Gray squirrel, black squirrel	1 – 21 Oct	3/day
	Che, Oka, Yak, Clar, Cow, GrH, Lew	Other game animals	Closed	-
1932	Pie, Thu	Gray squirrel, black squirrel	1 Oct30 Nov.	No limit
	Klic	Gray squirrel, black squirrel	1-31 Oct.	3/day; 15/season
	Clal ^e	Gray squirrel, black squirrel	1 – 21 Oct	5/day
	Jef ^e	Gray squirrel, black squirrel	1 – 21 Oct	3/day
	Che, Oka, Yak, Clar, Cow, GrH, Lew, Ska	Other game animals	Closed	-
1933	Pie, Thu	Gray or black squirrel	1 Oct30 Nov.	5/day
-	Clal, Jef ^e	Gray or black squirrel	1 – 21 Oct	5/day
	All other counties	Gray or black squirrel	Closed	-
				£/1f
1934	Pie, Thu, Clal, Jef ^e	Gray squirrel and black squirrel	1-31 Oct.	5/day ^f

Year	Counties ^b	Season description	Season dates ^c	Bag Limit
1937		squirrel		
1938	All of western WA and Klic-west of White Salmon River	Gray squirrel and black squirrel	1-31 Oct.	5/day ^f
1939	All of western WA	Gray squirrel and black squirrel	1-31 Oct.	5/day ^f
1940	All of western WA except lawful year around in Clar	Gray squirrel and black squirrel	1-31 Oct.	5/day ^f
1941	Klic and all of western WA except lawful year around in Clar	Gray squirrel and black squirrel	1-31 Oct.	5/day ^f
1942	Klic, Pie, Thu, Clar, Cow, Lew, Ska	Gray squirrel and black squirrel	1-31 Oct.	5/day ^f
1943	Klic, Pie, Thu, Clar, Cow, Lew, Ska		10-31 Oct.	5/day ^f
1944- 1948	Statewide	Gary and black squirrel	Closed	-
1949- 1950	Pie, Thu	Gray and black squirrel	1-30 Sep.	5/day
1951	Statewide	Gray and black squirrel	Closed	-
1952- 1954+	Statewide	Gray squirrel	Closed	-

^a Compiled from Hunting and Trapping Season pamphlets, Washington Division of Game and Game Fish (1922-32) and Department of Game (1933-1955).

^b Does not include all counties with Fur-bearer or "other game animal" seasons, but only counties in regions with western gray squirrel populations or were gray squirrel was specifically mentioned. Abbreviations: Che = Chelan, Clai = Clallam, Clar = Clark, Cow = Cowlitz, GrH = Grays Harbor, Jef = Jefferson, Kit = Kittitas, Klic = Klickitat, Lew = Lewis, Oka = Okanogan, Pie = Pierce, Ska = Skamania, Thu = Thurston, Yak = Yakima.

^cSeason may include first and/or last date listed.

^dWestern gray squirrels were included in definition of "other game animals" in 1926.

^eThere is no evidence that populations of western gray squirrels existed in Clallam, Jefferson or Pend Oreille counties. ^fStraight or mixed bag ("gray or black squirrels") or in possession.

Appendix C. Western gray squirrel conservation in Washington: significant events and publications, 1951-2004.

	Western gray squirrel season was closed statewide.
1954 F	Removed from State Game Hunting Pamphlets and considered "protected".
1970 V	Western gray squirrels were reintroduced onto the Oak Creek Wildlife Area using 10 squirrels from Oregon.
	included in the Washington Department of Game (WDFW) brochure "Rare Mammals of Washington" (Lauckhart 1970).
1975 E	Barnum reported on Washington status and distribution in Master's thesis (Barnum 1975).
	Western gray squirrel was listed as "rare, uncommon, or of concern" in "Species of Special Interest in the State of Washington" (Tivel 1978).
	Washington Department of Game placed the western gray squirrel on the first Nongame Program "Species of Concern" list.
	Washington Department of Game completed a preliminary status review and classified the western gray squirrel as uncommon to rare with restricted habitat availability
	Study conducted on the status of the reintroduced population of western gray squirrels on the Oak Creek Wildlife Area (Gaulke and Gaulke 1984).
	Rodrick (1986) conducted surveys of at historical sites in the Puget Trough and Klickitat County and recommended immediate protection due to apparent decline. Washington Fish and Wildlife Commission listed the western gray squirrel as a state-threatened species.
	USFWS recognized the western gray squirrel as a "species of concern" in western Washington.
	WDFW began systematic surveys of historic western gray squirrel sites in Washington.
	Publication of: Biology and management of the western gray squirrel and Oregon white oak woodlands: with emphasis on the Puget Trough (Ryan and Carey 1995a); and Distribution and habitat of the western gray squirrel (Sciurus griseus) on Fort Lewis, Washington (Ryan, L.A. and
	A.B. Carey. 1995b). Final environmental impact statement on forest practice rules for: northern spotted owl, marbled murrelet, western
	gray squirrel published by WDNR (1996). WDFW developed a draft Habitat Suitability Index model for Klickitat County, Washington.
	WDFW began a two-phase study of western gray squirrel home range, habitat and population characteristics in
	Klickitat County.
	The Yakama Nation contracted with M. Linders to conduct surveys and personnel training.
	Parametrix, Inc. completed a preliminary study on the genetic relatedness of western gray squirrels in Oregon and Washington.
	The USFS finished resurveying the 1995 Fort Lewis study area; findings were summarized in Bayrakçi (1999).
2000 F	Phase I of WDFW study of home range, habitat and population characteristics in Klickitat County was completed and results summarized (Linders 2000). WDFW began Phase II of study on population dynamics, habitat, and reproduction.
2000 Т	Γahoma Audubon and Northwest Ecosystem Alliance filed a petition with the USFWS on 29 December to list the Washington distinct population segments of the western gray squirrel as threatened or endangered.
2000 S	Study on the genetic relatedness of western gray squirrels from Washington, Oregon and California initiated by the University of Washington's Burke Museum.
2001 E	Bayrakçi et al. (2001) reported the results of surveys on Fort Lewis indicating dramatic decline in <i>Current Status of the Western Gray Squirrel (Sciurus griseus) population in the Puget Trough, Washington.</i>
2002 U	USFWS published a 90-finding that emergency listing of the Puget Sound population was not warranted, but initiated a status review to determine if one or more distinct population segments exist in Washington that warrant listing (USFWS 2002).
2002 N	Management strategy for oak woodlands on Fort Lewis was completed (GBA Forestry, Inc. 2002).
2003 V	WDFW initiated research on the genetic relatedness of western gray squirrels from Washington compared to Oregon and California, increasing the sample size and expanding the results of a parallel study by the University of Washington.
2003 V	WDFW initiated a study on habitat, home range and nest selection of western gray squirrels in Okanogan County, Washington.

Year	Activity or publication
2003	USFWS status review of the western gray squirrel results published on 10 June, concluded that the Washington population did not meet the criteria for a distinct population segment and was not a listable entity (USFWS 2003).
2004	WDFW issued report on the evaluation of squirrel nesting activity on forest practice sites subsequent to logging in Klickitat County, Washington (Vander Haegen et al. 2004).
2004	USFWS published a 90-finding on a 2002 petition that there was not substantial information to warrant listing the Washington population, the species, or any subspecies of western grays squirrel (USFWS 2004).
2004	The Nature Conservancy completed a guidance document titled <i>Strategies for enhancing western gray squirrels on Fort Lewis</i> (Fimbel 2004a).

Appendix D. Summary of guidelines for forest practices in Washington.

Management guideline

Protect all western gray squirrel nests and nest trees.

Within a 50 ft radius of each nest tree, maintain a "no cut" buffer.

Within the next 350 ft of each nest tree, retain at least 50% canopy coverage, or an average tree spacing of 15 ft for trees 10 inch dbh or larger.

Maintain arboreal "stringers" of trees to water and to foraging habitat.

Avoid logging, road building or other noisy activity within 400 ft of all nest trees from March 1 through August

Avoid blasting within 0.25 mi of nest trees during this same period.

Appendix E. Washington Administrative Code 232-12-297. Section 11 addresses Recovery Plans

WAC 232-12-297 Endangered, threatened, and sensitive wildlife species classification.

PURPOSE

1.1 The purpose of this rule is to identify and classify native wildlife species that have need of protection and/or management to ensure their survival as free-ranging populations in Washington and to define the process by which listing, management, recovery, and delisting of a species can be achieved. These rules are established to ensure that consistent procedures and criteria are followed when classifying wildlife as endangered, or the protected wildlife subcategories threatened or sensitive.

DEFINITIONS

For purposes of this rule, the following definitions apply:

- 2.1 "Classify" and all derivatives means to list or delist wildlife species to or from endangered, or to or from the protected wildlife subcategories threatened or sensitive.
- 2.2 "List" and all derivatives means to change the classification status of a wildlife species to endangered, threatened, or sensitive.
- 2.3 "Delist" and its derivatives means to change the classification of endangered, threatened, or sensitive species to a classification other than endangered, threatened, or sensitive.
- 2.4 "Endangered" means any wildlife species native to the state of Washington that is seriously threatened with extinction throughout all or a significant portion of its range within the state.
- 2.5 "Threatened" means any wildlife species native to the state of Washington that is likely to become an endangered species within the forseeable future throughout a significant portion of its range within the state without cooperative management or removal of threats.
- 2.6 "Sensitive" means any wildlife species native to the state of Washington that is vulnerable or declining and is likely to become endangered or threatened in a significant portion of its range within the state without cooperative management or removal of threats.
- 2.7 "Species" means any group of animals classified as a species or subspecies as commonly accepted by the scientific community.
- 2.8 "Native" means any wildlife species naturally occurring in Washington for purposes of breeding, resting, or foraging, excluding introduced species not found historically in this state.
- 2.9 "Significant portion of its range" means that portion of a species' range likely to be essential to the long term survival of the population in Washington.

LISTING CRITERIA

- 3.1 The commission shall list a wildlife species as endangered, threatened, or sensitive solely on the basis of the biological status of the species being considered, based on the preponderance of scientific data available, except as noted in section 3.4.
- 3.2 If a species is listed as endangered or threatened under the federal Endangered Species Act, the agency will recommend to the commission that it be listed as endangered or threatened as specified in section 9.1. If listed, the agency will proceed with development of a recovery plan pursuant to section 11.1.
- 3.3 Species may be listed as endangered, threatened, or sensitive only when populations are in danger of failing, declining, or are vulnerable, due to factors including but not restricted to limited numbers, disease, predation, exploitation, or habitat loss or change, pursuant to section 7.1.
- 3.4 Where a species of the class Insecta, based on substantial evidence, is determined to present an unreasonable risk to public health, the commission may make the determination that the species need not be listed as endangered, threatened, or sensitive.

DELISTING CRITERIA

- 4.1 The commission shall delist a wildlife species from endangered, threatened, or sensitive solely on the basis of the biological status of the species being considered, based on the preponderance of scientific data available.
- 4.2 A species may be delisted from endangered, threatened, or sensitive only when populations are no longer in danger of failing, declining, are no longer vulnerable, pursuant to section 3.3, or meet recovery plan goals, and when it no longer meets the definitions in sections 2.4, 2.5, or 2.6.

INITIATION OF LISTING PROCESS

- 5.1 Any one of the following events may initiate the listing process.
 - 5.1.1 The agency determines that a species population may be in danger of failing, declining, or vulnerable, pursuant to section 3.3.
 - 5.1.2 A petition is received at the agency from an interested person. The petition should be addressed to the director. It should set forth specific evidence and scientific data which shows that the species may be failing, declining, or vulnerable, pursuant to section 3.3. Within 60 days, the agency shall either deny the petition, stating the reasons, or initiate the classification process.
 - 5.1.3 An emergency, as defined by the Administrative Procedure Act, chapter 34.05 RCW. The listing of any species previously classified under emergency rule shall be governed by the provisions of this section.
 - 5.1.4 The commission requests the agency review a species of concern.
- 5.2 Upon initiation of the listing process the agency shall publish a public notice in the Washington Register, and notify those parties who have expressed their interest to the department, announcing the initiation of the classification process and calling for scientific information relevant to the species status report under consideration pursuant to section 7.1.

INITIATION OF DELISTING PROCESS

- 6.1 Any one of the following events may initiate the delisting process:
 - 6.1.1 The agency determines that a species population may no longer be in danger of failing, declining, or vulnerable, pursuant to section 3.3.
 - 6.1.2 The agency receives a petition from an interested person. The petition should be addressed to the director. It should set forth specific evidence and scientific data which shows that the species may no longer be failing, declining, or vulnerable, pursuant to section 3.3. Within 60 days, the agency shall either deny the petition, stating the reasons, or initiate the delisting process.
 - 6.1.3 The commission requests the agency review a species of concern.
- 6.2 Upon initiation of the delisting process the agency shall publish a public notice in the Washington Register, and notify those parties who have expressed their interest to the department, announcing the initiation of the delisting process and calling for scientific information relevant to the species status report under consideration pursuant to section 7.1.

SPECIES STATUS REVIEW AND AGENCY RECOMMENDATIONS

- 7.1 Except in an emergency under 5.1.3 above, prior to making a classification recommendation to the commission, the agency shall prepare a preliminary species status report. The report will include a review of information relevant to the species' status in Washington and address factors affecting its status, including those given under section 3.3. The status report shall be reviewed by the public and scientific community. The status report will include, but not be limited to an analysis of:
 - 7.1.1 Historic, current, and future species population trends.
 - 7.1.2 Natural history, including ecological relationships (e.g., food habits, home range, habitat selection patterns).
 - 7.1.3 Historic and current habitat trends.
 - 7.1.4 Population demographics (e.g., survival and mortality rates, reproductive success) and their relationship to long term sustainability.
 - 7.1.5 Historic and current species management activities.
- 7.2 Except in an emergency under 5.1.3 above, the agency shall prepare recommendations for species classification, based upon scientific data contained in the status report. Documents shall be prepared to determine the environmental consequences of adopting the recommendations pursuant to requirements of the State Environmental Policy Act (SEPA).
- 7.3 For the purpose of delisting, the status report will include a review of recovery plan goals.

PUBLIC REVIEW

8.1 Except in an emergency under 5.1.3 above, prior to making a recommendation to the commission, the agency shall provide

- an opportunity for interested parties to submit new scientific data relevant to the status report, classification recommendation, and any SEPA findings.
- 8.1.1 The agency shall allow at least 90 days for public comment.
- 8.1.2 The agency will hold at least one Eastern Washington and one Western Washington public meeting during the public review period.

FINAL RECOMMENDATIONS AND COMMISSION ACTION

- 9.1 After the close of the public comment period, the agency shall complete a final status report and classification recommendation. SEPA documents will be prepared, as necessary, for the final agency recommendation for classification. The classification recommendation will be presented to the commission for action. The final species status report, agency classification recommendation, and SEPA documents will be made available to the public at least 30 days prior to the commission meeting.
- 9.2 Notice of the proposed commission action will be published at least 30 days prior to the commission meeting.

PERIODIC SPECIES STATUS REVIEW

- 10.1 The agency shall conduct a review of each endangered, threatened, or sensitive wildlife species at least every five years after the date of its listing. This review shall include an update of the species status report to determine whether the status of the species warrants its current listing status or deserves reclassification.
 - 10.1.1 The agency shall notify any parties who have expressed their interest to the department of the periodic status review. This notice shall occur at least one year prior to end of the five year period required by section 10.1.
- 10.2 The status of all delisted species shall be reviewed at least once, five years following the date of delisting.
- 10.3 The department shall evaluate the necessity of changing the classification of the species being reviewed. The agency shall report its findings to the commission at a commission meeting. The agency shall notify the public of its findings at least 30 days prior to presenting the findings to the commission.
 - 10.3.1 If the agency determines that new information suggests that classification of a species should be changed from its present state, the agency shall initiate classification procedures provided for in these rules starting with section 5.1.
 - 10.3.2 If the agency determines that conditions have not changed significantly and that the classification of the species should remain unchanged, the agency shall recommend to the commission that the species being reviewed shall retain its present classification status.
- 0.4 Nothing in these rules shall be construed to automatically delist a species without formal commission action.

RECOVERY AND MANAGEMENT OF LISTED SPECIES

- 11.1 The agency shall write a recovery plan for species listed as endangered or threatened. The agency will write a management plan for species listed as sensitive. Recovery and management plans shall address the listing criteria described in sections 3.1 and 3.3, and shall include, but are not limited to:
 - 11.1.1 Target population objectives.
 - 11.1.2 Criteria for reclassification.
 - 11.1.3 An implementation plan for reaching population objectives which will promote cooperative management and be sensitive to landowner needs and property rights. The plan will specify resources needed from and impacts to the department, other agencies (including federal, state, and local), tribes, landowners, and other interest groups. The plan shall consider various approaches to meeting recovery objectives including, but not limited to regulation, mitigation, acquisition, incentive, and compensation mechanisms.
 - 11.1.4 Public education needs.
 - 11.1.5 A species monitoring plan, which requires periodic review to allow the incorporation of new information into the status report.
- 11.2 Preparation of recovery and management plans will be initiated by the agency within one year after the date of listing.
 - 11.2.1 Recovery and management plans for species listed prior to 1990 or during the five years following the adoption of these rules shall be completed within five years after the date of listing or adoption of these rules, whichever comes later. Development of recovery plans for endangered species will receive higher priority than threatened or sensitive species.
 - 11.2.2 Recovery and management plans for species listed after five years following the adoption of these rules shall be completed within three years after the date of listing.
 - 11.2.3 The agency will publish a notice in the Washington Register and notify any parties who have expressed interest to the department of the initiation of recovery plan development.
 - 11.2.4 If the deadlines defined in sections 11.2.1 and 11.2.2 are not met the department shall notify the public and report the reasons for missing the deadline and the strategy for completing the plan at a commission meeting. The intent of this section is to recognize current department personnel resources are limiting and that development of recovery plans for some of the species may require significant involvement by interests outside of the department, and therefore take longer to complete.
- 11.3 The agency shall provide an opportunity for interested public to comment on the recovery plan and any SEPA documents.

CLASSIFICATION PROCEDURES REVIEW

- 12.1 The agency and an ad hoc public group with members representing a broad spectrum of interests, shall meet as needed to accomplish the following:
 - 12.1.1 Monitor the progress of the development of recovery and management plans and status reviews, highlight problems, and make recommendations to the department and other interested parties to improve the effectiveness of these processes.
 - 12.1.2 Review these classification procedures six years after the adoption of these rules and report its findings to the commission.

AUTHORITY

- 13.1 The commission has the authority to classify wildlife as endangered under RCW 77.12.020. Species classified as endangered are listed under WAC 232-12-014, as amended.
- 13.2 Threatened and sensitive species shall be classified as subcategories of protected wildlife. The commission has the authority to classify wildlife as protected under RCW 77.12.020. Species classified as protected are listed under WAC 232-12-011, as amended. [Statutory Authority: RCW 77.12.020. 90-11-066 (Order 442), §232-12-297, filed 5/15/90, effective 6/15/90.]