

# Puget Sound Commercial Salmon Regulations





Mailing Address: 600 Capitol Way N, Olympia WA 98501-1091, (360) 902-2200, TDD (360) 902-2207 Main Office Location: Natural Resources Building, 1111 Washington Street SE, Olympia WA

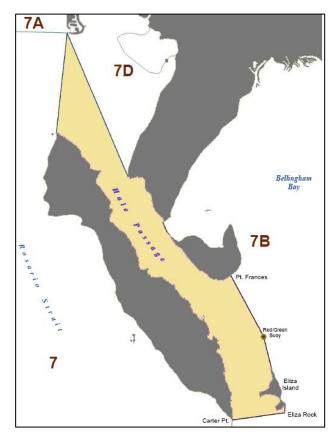
The 2012 Puget Sound salmon season structure was defined during Pacific Fisheries Management Council and North of Falcon (PFMC/NoF) public meetings that concluded in early April. These fishing agreements resulted from discussions involving state and federal fishery management agencies, tribal fishery co-managers, representatives of the commercial and recreational communities, and other interested parties.

This packet summarizes schedules and rules for non-treaty Puget Sound commercial salmon fisheries, as agreed to through the PFMC/NoF process. Overall the fishing schedule is similar to recent years, but here are some highlighted changes for 2012:

• In Area 7B, the outer northeast portion (Hale Passage) will be closed to gillnet fishing during the first 3 weeks of September (September  $1^{st} - 21^{st}$ ) to protect Thompson River coho. Purse seiners fishing in this area must release all coho.

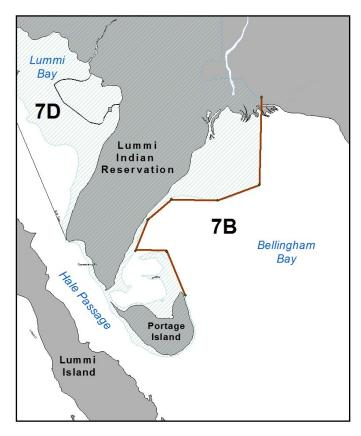
#### Area 7B Coho Seasonal closure:

The waters of Area 7B west of a line from Point Francis (48°41'42"N, 122°36'40"W) to the red and green buoy southeast of Point Francis (48°40'22"N, 122°35'30"W), then to the northernmost tip of Eliza Island (48°39'37"N, 122°35'45"W), then along the eastern shore of the island to a point intersecting a line drawn though Eliza Rock Light (48°38'35"N, 122° 34'40"W) and Fish Point (48°34'35"N, 122° 29'45"W) and then southeastward along that line to Fish Point.



• In Area 7B, that portion of Bellingham Bay and Portage Bay that is on or adjacent to the Lummi Indian Reservation, as defined by the line described in the regulations is closed.

> Area 7B Lummi Reservation Exclusion: That portion of Bellingham Bay and Portage Bay adjacent to Lummi Indian Reservation is closed north and west of a line from the intersection of Marine Drive and Hoff Road (48°46'59"N, 122°34'25"W)projected 180° true for 2.75 nautical miles (nm) to a point at 48°45'11"N, 122°34'25"W, then 250° true for 1.4 nm to a point at 48°44'50"N, 122°35'42"W, then 270° true for 1.4 nm to 48°44'50"N, 122°37'08"W, then 230° true for 1.3 nm to 48°44'24"N, 122°37'52"W,then 200° true for 1 nm to 48°43'45"N, 122°38'12"W, then 90° true for 1 nm to a point just northeast of Portage Island (48°43'45"N, 122°37'14"W), then 160° true for 1.4 nm to a point just east of Portage Island (48°42'52"N, 122°36'37"W).

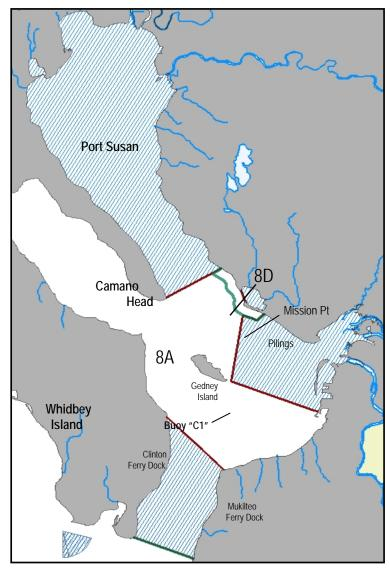


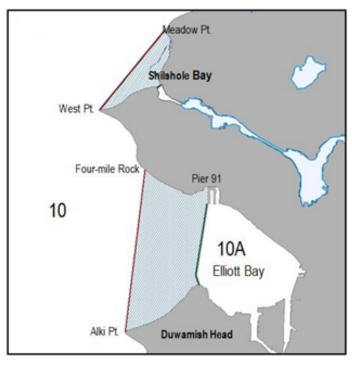
- All Area 7 and 7A commercial salmon fisheries <u>continue</u> to be subject to "best fishing practices" designed to maximize the survival of released salmon. These include:
  - Operators of all commercial salmon fishing gear types must complete a "fish friendly" workshop and be in possession of a certification card to participate in any salmon openings in Areas 7 and 7A, including chum openings. Certification cards issued in 2004 2011 remain valid for 2012. Operators who do not currently hold a "fish friendly" certification and want to participate in Area 7/7A fisheries should contact Kendall Henry at 360-902-2717 as soon as possible in order to complete a "fish friendly" workshop.
  - Brailing required during **ALL** purse seine salmon openings in Areas 7 and 7A, including chum openings, and in Areas 7B and 7C during Fraser Panel Control, which is expected to continue through September 15.
  - Gill net participation during weeks 41 and 42 chum fishery in Areas 7 and 7A requires utilization of on-board recovery boxes, and soak time (first mesh in to last mesh out) for gill net sets is not to exceed 45 minutes.
- Reef net fishers planning to retain marked Chinook (allowed through September 30<sup>th</sup>, up to 300 total for all gears) must contact WDFW at 360-902-2500 to obtain the required logbook.

- Areas 8 and 8A are closed for chum fisheries based on preseason forecast expectations. Tribal test fisheries will continue to operate in order to monitor chum area abundances for possible inseason updates.
- The Area 8A coho limited participation coho fishery during weeks 40 and 41 for purse seines (2 seine boats) will continue. In addition, a limited participation gillnet fishery (2 gillnet boats) was added in week 40.
- The following Area 8A exclusions remain in effect for 2012:

**Area 8A Coho Exclusion:** Closed in those waters easterly of a line projected from Mission Point to Buoy "C1" (excluding the waters of Area 8D), thence through the green light at the entrance jetty of the Snohomish River and across the mouth of the Snohomish River to the landfall on the eastern shore and those waters north of a line projected from Camano Head to the northern boundary of Area 8D.

Additional 8A Coho Season Closure: Closed in those waters southerly of a line projected from the Clinton ferry dock to the Mukilteo ferry dock.





- Gill net days open for Areas 10 and 11 will be limited to special hours (4 PM till Midnight) on the second opening during weeks 43, and 45 through 47.
- Area 10 will also have a chum seasonal closure implemented for the waters east of a line projected from Alki Point to the light at Fourmile Rock:
  - Area 10 In-season Restriction: During coho or chum directed fisheries, closed in those waters of Elliott Bay east of a line projected from Alki Point to the light at Fourmile Rock.

- Four beach seine permits will be reissued in 2012 for use in the Area 12A coho season. The selection process for issuing permits still follows the guidelines in Washington Administrative Code (WAC) 220-47-427. Legal beach seine gear is defined in WAC 220-47-427(7) (a) (b).
  - Beach seine gear restrictions were changed to 990 ft length and 200 mesh depth.
- Reporting Derelict or Lost Gear On March 29, 2012, the governor signed Senate Bill 5661 into law, making it mandatory for commercial fishermen to report lost nets to WDFW. The new regulations require any person who loses or abandons commercial net fishing gear to report it to WDFW within 24 hours of loss.

#### Lost or abandoned commercial gear can be reported to WDFW on the toll free derelict reporting hotline at 1-855-542-3935 or using the on-line reporting system at http://www.derelictgeardb.org/reportgear.aspx

• Killer Whale Vessel Rules – In 2011 the Federal Government (NOAA Fisheries) released new protective regulations for Endangered Species Act (ESA) listed Killer Whales (Orcas). For a complete summary of these new rules please visit the NOAA web page at:

#### www.nwr.noaa.gov/Marine-Mammals/Whales-Dolphins-Porpoise/Killer-Whales/Recovery-Implement/Orca-Vessel-Regs.cfm

These rules prohibit vessels from approaching any killer whale closer than 200 yards and forbid vessels from intercepting a whale or positioning the vessel in its path. Exemptions to the rules apply to treaty Indian and commercial fishing vessel lawfully engaged in actively setting, retrieving, or closely tending fishing gear or transferring catch. The regulations do apply to all fishing vessels transiting to or from fishing. WDFW also encourages all vessels to "GO SLOW" in the vicinity of killer whales. For more information on how to avoid disturbing killer whales, visit wdfw.wa.gov/conservation/orca.

Tables on pages 2 & 3 of the 2012 regulations compare this year's forecasted fish abundances to past years. Expected commercial salmon seasons are found on pages 4 & 5. Fishing seasons are based on preliminary run size forecasts and are subject to revision. In-season updates to run sizes and actual catch rates may result in changes of fishing schedules. In-season fishery changes are announced on the Department of Fish & Wildlife (WDFW) hotline. Always review the information on the WDFW hotline at 360-902-2500 before going fishing.

This publication is available in alternate formats upon request. For information regarding alternate formats please contact 1-360-902-2200 or TTD 1-800-833-6388 and allow seven (7) working days to process requests. This publication and other commercial salmon information is available on the WDFW website at <a href="http://wdfw.wa.gov">http://wdfw.wa.gov</a>, then click on Fishing/Commercial and follow the links to <a href="http://wdfw.wa.gov">Puget Sound commercial salmon regulations and information</a>.

# **2012 PUGET SOUND COMMERCIAL SALMON REGULATIONS**

## TABLE OF CONTENTS

PAGE

GENERAL PRESEASON INFORMATION AND LIMITED PARTICIPATION FISHERIES	1
PRESEASON RUNSIZE AND IN-SEASON EXPECTATIONS	2
PRELIMINARY PRESEASON FISHING SCHEDULE	4
COMMERCIAL FISHING LICENSE INFORMATION	6
DEFINITIONS	8
WHOLESALE FISH BUYING/ SELLING/ CATCH REPORTING	9
REGULATIONS AND GENERAL RULES	11
GEAR SPECIFIC RULES PURSE SEINE GILLNET REEF NET BEACH SEINE	13 14 16 16
TESTING COMMERCIAL FISHING GEAR	17
PUGET SOUND SALMON MANAGEMENT AND CATCH REPORTING AREAS	18
Exclusion Zones and In-season Area Restrictions	22
WDFW Advisories	37
U.S.C.G. VESSEL TRAFFIC SERVICE ADVISORIES	38
NAVAL BASE AND HOOD CANAL BRIDGE INFORMATION	40
DERELICT GEAR REPORTING	42
PINNIPED DETERRENTS	44
LIMITED PARTICIPATION FISHERIES FORM	45
FISHING HOTLINE INFORMATION (INSIDE BACK COVER)	

## **PRESEASON RUNSIZE AND SEASON EXPECTATIONS**

Tables on pages 2 and 3 show the 2012 forecasts, summaries of past run-sizes, catch, and days open for major non-treaty commercial fisheries. Pages 4 and 5 show the fishing schedule for Puget Sound all-citizen salmon fishing in 2012 based on negotiated <u>preliminary pre-season fishery expectations only</u>. Actual openings may differ from those shown in this document, as WDFW will respond in-season to evaluations of runsizes, catch, and allocation. **Fishers should always contact the hotline to verify an opening before going fishing**.

A copy of this pamphlet along with additional information such as weekly hotline messages or latest regulatory information may be obtained by visiting the Department of Fish & Wildlife web site at:

# http://wdfw.wa.gov/fishing/commercial/salmon

#### Washington Department of Fish and Wildlife Hotline

For the latest regulatory information including seasons and emergency changes, call the WDFW hotline at:

## (360) 902-2500

# Fraser Panel (NOAA Fisheries) Hotline: (800) 662-9825

For information on fisheries directed at Fraser River origin sockeye salmon in the San Juan Islands, contact the NOAA Fisheries hotline. Additional information on Fraser River stocks (including test fishing results) can be found on the Pacific Salmon Commission's web site http://www.psc.org or by calling (604) 666-8200.

#### Limited Participation Fisheries – DRAWINGS FOR LIMITED FLEET PARTICIPATION

Enclosed is a limited participation fishery form to enter for drawings (per WAC 220-47-500). There is potential for the department to open certain areas to a limited number of commercial vessels over the course of the season where a full-fleet fishery may not be appropriate. For 2012, the area 8A limited participation coho fishery will continue with purse seines limited to Fishing plans for 2012 limit purse seine participation to the first two weeks of the Area 8A coho season to 2 purse seine vessels and gill net participation to the first week of the Area 8A coho season. Other possible fisheries where full-fleet participation may need to be limited will be determined inseason.

Commercial fishers interested in being considered for limited participation fisheries must fill out the enclosed form completely and mail it to:

#### Puget Sound Commercial Salmon Manager Washington Department of Fish & Wildlife 600 Capitol Way North Olympia, WA 98501-1091

Permit holders were mailed a form during the week of July 20<sup>th</sup> to turn in by August 20<sup>th</sup>, but you may submit a copy to be included in other possible limited participation drawings at any time.

<b>Table 1.</b> 2	012 Preli	minary Pro	eseason Ri	un Size Fo	orecasts C	Compared	to the 20	02-2010 P	uget Sou	nd Actual	Run Size	es.
Region	Species	2012 Forecast	ʻ02-ʻ10 Average	2010	2009	2008	2007	2006	2005	2004	2003	2002
Dungeness	Coho	11,100	10,500	10,200	19,400	1,200	5,900	1,600	5,200	7,200	20,800	22,700
Nooksack/	Chinook	42,800	28,600	41,200	25,600	28,800	25,900	30,400	16,200	17,900	30,000	54,300
Samish	Coho	88,000	74,700	138,200	58,100	36,700	61,900	31,600	63,900	130,000	95,100	120,500
	Chum	34,700	71,900	48,900	32,000	27,500	48,600	66,600	67,700	89,900	133,700	109,600
Skagit	Pink	*	658,100	*	1,461,500	*	306,000	*	79,600	*	785,400	*
	Chum	59,200	122,400	46,500	29,500	29,900	37,600	213,500	53,700	171,200	37,200	406,600
Stillaguamish/	Pink	*	1,780,400	*	3,369,400	*	1,404,800	*	615,100	*	1,732,400	*
Snohomish	Coho	206,300	221,500	72,200	174,800	94,700	205,300	125,100	193,800	432,400	268,100	279,600
	Chum	266,000	281,500	109,400	37,700	125,100	235,800	480,000	84,800	382,900	214,600	691,400
South Sound	Pink	*	1,746,000	*	4,275,100	*	1,223,800	*	1,089,500	*	395,500	*
	Coho	206,000	259,700	60,600	193,900	192,500	190,200	222,700	278,700	415,900	304,400	279,400
	Chum	323,916	742,000	623,200	344,800	464,200	1,036,800	939,600	414,900	1,022,700	742,900	970,400
Hood Canal	Coho	136,056	147,300	111,400	111,400	64,300	108,800	81,800	146,000	275,500	251,100	139,800
	Chum	426,700	893,300	416,500	446,900	553,100	676,600	745,700	356,200	1,173,100	1,183,100	893,300
Notes: The 2012 forecasts may be updated throughout the pre-season and inseason period.												

tes: The 2012 forecasts may be updated throughout the pre-season and inseason period.

Run sizes are based upon hatchery and wild fish entering Puget Sound (Area 4B run size).

Salmon forecasts can also be found on the 2012 North of Falcon page on the WDFW website. Chum run sizes are fall chum components only, and can also be found on the WDFW website.

2011 run sizes are not available at this time.

\* Pink salmon even year forecasts not available.

Dungeness Coh Nooksack/ Chin Samish Coh	oho ninook oho num nk oho	GN 23 10 45 32 4	2011 PS * 3 39 32	BS * *	GN 24 9	2010 PS * 3	BS *	GN 25	2009 PS *	BS	20 GN	PS	GN	007 PS	20 GN	PS	GN 20	05 PS	GN	004 PS	20 GN	PS	20 GN	PS
Nooksack/ Chir Samish Coh Chu Skagit Pinl Coh Chu	oho ninook oho num nk oho	23 10 45 32	* 3 39	*	24	*	*			BS	GN	PS	GN	PS	GN	PS	GN	PS	GN	PS	GN	PS	GN	DC
Nooksack/ Chir Samish Coh Chu Skagit Pinl Coh Chu	ninook oho num nk oho	10 45 32	3 39	*				25	*		S BS GN PS BS GN PS					15	UN	15	UN	10	011	15	GIT	13
Samish Coh Chu Skagit Pinl Coh Chu	oho num nk oho	45 32	39		9	3			T	*	*	27	*	35	*	20	*	28	*	27	*	35	*	*
Skagit Pinl Coh Chu	nk oho		32		43	39	*	10 41	4 37	* *	3 39	10 45	4 45	10 45	4 45	10 41	3 39	7 41	3 39	10 45	4 45	10 45	4 45	* 41
Coh Chu	oho	4		*	32	32	*	32	32	*	27	25	25	25	25	27	27	27	27	25	25	25	25	15
Chu		*	4 *	*	* *	* *	*	4 *	4 *	*	*	* *	*	* *	*	*	* *	*	*	* *	*	* *	*	2
Stillaguamish/ Pink	num	*	*	*	*	*	*	*	*	*	6	12	4	15	6	2	1	11	6	12	4	15	6	3
Snohomish Coh Coh Chu	nk oho-8A oho-8D num-8A num-8D	4 2 35 * 9	4 2 8 * 3	* * * * *	* 4 22 * 10	* 3 5 * 8	* * * * *	4 3 13 * 10	4 3 5 * 9	* * * * *	* 3 9 8 4	* 7 15 15 6	* 4 7 8 5	* 7 19 14 4	* 4 7 6 3	* 4 15 12 10	* 3 7 6 5	* 4 17 17 6	* 3 9 8 4	* 7 15 15 6	* 4 7 8 5	* 7 19 14 4	* 4 7 6 3	2 2 17 10 5
South Sound Pink Coh Chu		3 * 13	3 * 6	* * *	* * 8	* * 6	* * *	3 * 12	3 * 8	* * *	* * 4	* * 11	* * 5	* * 18	* * 8	* * 8	* * 6	* * 5	* * 4	* * 11	* * 5	* * 18	* * 8	* * 6
Coh	oho oho-9A oho-12A num	* 70 2 11	* * * 6	* * 25 *	* 70 * 8	* * 4	* * 14 *	* 66 3 9	* * 6	* * 14 *	* * * 5	* 65 5 11	* * 9	* 65 6 9	* * * 4	* 66 4 10	* * * 7	* 65 4 7	* * 5	* 65 5 11	* * 9	* 65 6 9	* * * 4	* * 5

BS = beach seine

<b>Table 3.</b> 2002	Cable 3. 2002-2011 Puget Sound All-Citizen Commercial Salmon Net Catch (round numbers).										
Region	Species	2011	2010	2009	2008	2007	2006	2005	2004	2003	2002
Dungeness	Coho	2,400	600	3,600	300	1,600	400	1,000	1,300	1,200	3,700
Nooksack/ Samish	Chinook Coho	10,200 17,700	7,600 16,000	2,700 6,600	6,100 4,500	6,800 5,400	13,200 6,200	6,100 9,800	5,000 21,300	8,400 9,200	17,600 18,000
Samish	Chum	5000	3,300	300	4,500	2,500	17,400	3,800	3,700	9,200 7,900	12,600
Skagit	Pink Chum	104,400 *	*	17,800 *	* 500	* 400	* 22,900	* 1,800	* 2,200	57,300 700	* 101,700
Stillaguamish/ Snohomish	Pink Coho-8A Coho-8D Chum-8A Chum-8D	264,600 110 150 * 0	* 100 10 1,100 1,400	315,000 400 500 * 0	* 200 600 39,200 30	* 200 300 65,300 30	* 200 100 79,800 1,600	* 100 300 19,900 0	* 300 800 46,100 200	146,700 600 200 2,800 20	* 0 165,300 0
South Sound	Coho Chum	180 200,600	50 209,600	100 110,700	30 127,900	400 309,400	200 342,100	700 198,700	1,500 485,000	400 282,100	20 499,100
Hood Canal	Coho Coho-9A Coho-12A Chum	2,400 3,800 800 230,500	200 400 100 194,800	4,100 1,400 2,600 167,300	200 200 400 248,000	4,500 400 500 288,900	1,100 1,500 50 353,700	3,400 3,500 200 120,200	12,300 700 10 562,100	3,000 3,000 100 431,500	10 2,300 300 289,400

Notes: Catch table includes Non-Treaty commercial salmon catch in Puget Sound terminal areas only (does not include pre-terminal, sport or prior interceptions). All catches over one hundred are rounded to the nearest one hundred, catches under are to the nearest ten.

**Table 4.** 2002-2011 Puget Sound Tribal Commercial Salmon Net Catch in corresponding marine areas open to all-citizenPuget Sound commercial salmon permits.

0		1									
Region	Species	2011	2010	2009	2008	2007	2006	2005	2004	2003	2002
Dungeness	Coho	2,600	700	2,900	400	1,700	400	1,600	1,800	1,700	2,900
Nooksack/	Chinook	14,300	11,600	8,600	13,100	11,000	12,600	6,700	5,600	10,300	21,100
Samish	Coho	53,900	68,100	38,000	26,600	29,600	15,600	26,000	68,800	34,300	33,900
	Chum	45,200	14,800	5,200	10,000	24,300	19,200	15,300	31,600	12,800	10,000
Skagit	Pink	209,800	*	279,100	*	4,400	*	19,200	*	155,800	*
6	Chum	1,200	6,100	2,500	6,900	16,900	83,200	15,300	14,600	17,200	88,600
Stillaguamish/	Pink	179,100	*	172,000	*	21,200	*	21,100	*	8,800	*
Snohomish	Coho-8A	12,100	1,800	18,600	13,700	7,600	5,100	9,600	24,300	2,900	14,700
	Coho-8D	7,800	400	12,800	26,200	21,900	26,500	26,600	63,400	7,000	53,200
	Chum-8A	200	2,000	3,800	25,900	51,000	82,400	12,000	34,900	30,800	113,600
	Chum-8D	31,900	66,700	4,800	19,400	79,400	35,700	12,300	83,300	7,600	41,900
South Sound	Coho	41,400	25,700	103,500	111,500	85,000	144,100	141,200	221,900	126,200	128,700
	Chum	122,800	220,000	100,200	129,500	229,700	156,400	65,900	141,000	97,700	122,100
Hood Canal	Coho	51,900	13,700	31,800	21,300	23,800	35,300	23,600	62,100	24,100	12,000
	Coho-9A	11,700	4,600	7,700	3,400	7,400	8,800	6,900	2,500	1,900	200
	Coho-12A	4,400	5,100	15,500	14,300	12,600	15,200	22,400	8,600	800	3,300
	Chum	277,700	187,500	219,200	228,100	234,100	243,700	166,100	424,800	507,400	334,500

Notes: Catch table includes Treaty commercial salmon catch in Puget Sound terminal areas only (does not include pre-terminal or prior interceptions). All catches over one hundred are rounded to the nearest one hundred, catches under are to the nearest ten.

\* Indicates no directed commercial fishery occurred.

 Table 5. Weekly Open Periods by Management and Catch Reporting Areas, including Daily/Nightly Fishing Hours

 and Directed Species, for the 2012 Puget Sound All-Citizen Commercial Salmon Fishery as Agreed During the

 PFMC/North of Falcon Preseason Regulation Planning Process.<sup>1</sup>

					0			0		-		-					-		
MGT	Week	Gill	net	Purse Seine		Areas	57&7A			Area 7B <sup>⁴</sup>		Ar	ea 8		Area 8A		Area 8D		
Week	Begins	Daily Hours <sup>2</sup>	Nightly Hours <sup>2</sup>	Daily Hours <sup>2</sup>	MGT	GN*	PS	$RN^5$	MGT	GN	PS	MGT	GN & PS	MGT	GN	PS	MGT	GN	PS
31	29-Jul	6am-11pm	8pm-7am	6am-9pm	SO														
32	5-Aug	6am-11pm	8pm-7am	6am-9pm	SO														
33	12-Aug	6am-11pm	7pm-8am	6am-9pm	SO	Fraser	Panel Co	ontrol	СК	Su,T,W	W								
34	19-Aug	6am-10pm	7pm-8am	6am-8pm	SO				СК	Su,M,T,W	W								
35	26-Aug	6am-10pm	7pm-8am	6am-8pm	SO				СК	Su,T,W,Th	W								
36	2-Sep	7am-10pm	7pm-8am	6am-8pm	SO	]			СК	Su-Th <sup>16</sup>	W								
37	9-Sep	7am-10pm	7pm-8am	7am-8pm	SO				CO	Su-Th <sup>16</sup>	M,W,F								
38	16-Sep	7am-9pm	6pm-8am	7am-7pm	СО				CO	Su-Th <sup>16</sup>	M,W,F			CO	W <sup>12</sup>	M <sup>12</sup>	CO	Su,M-W,Th	Μ
39	23-Sep	7am-9pm	6pm-8am	7am-7pm	СО				CO	Su-Sa <sup>8</sup>	Su-Sa <sup>9</sup>			CO	T,W	M12	CO	Su,M-W,Th	Μ
40	30-Sep	7am-9pm	6pm-8am	7am-7pm	СМсо			Su-Sa	СО	Su-Sa <sup>8</sup>	Su-Sa <sup>9</sup>			CO	3	3	CO	Su,M-W,Th	Μ
41	7-Oct	7am-9pm	5pm-8am	7am-7pm	СМ	Th7	Th	Su-Sa	CO	Su-Sa <sup>8</sup>	Su-Sa <sup>9</sup>			CO	3	3	CO	Su,M-W,Th	М
42	14-Oct	7am-8pm	5pm-8am	7am-6pm	СМ	Su,M,W <sup>7</sup>	Su,M,W	Su-Sa	СО	Su-Sa <sup>8</sup>	Su-Sa <sup>9</sup>			CO	3	3	CO	Su,M-W,Th	Т
43	21-Oct	7am-8pm	5pm-9am	7am-6pm	СМ	Su-Sa	Su-Sa	Su-Sa	СО	Su-Sa <sup>8</sup>	Su-Sa <sup>9</sup>	СМ	3	СМ	3	3	CO	Su,M-W,Th	M,W
44	28-Oct	7am-8pm	5pm-9am	7am-6pm	СМ	Su-Sa	Su-Sa	Su-Sa	СМ	M-F <sup>10'11</sup>	M-F <sup>10′11</sup>	CM	3	СМ	3	3	CO	Su,M-W,Th	Μ
45	4-Nov	6am-6pm	4pm-8am	7am-5pm	СМ	Su-Sa	Su-Sa	Su-Sa	СМ	M-F <sup>10′11</sup>	M-F <sup>10′11</sup>	CM	3	СМ	3	3	СМ	<w,th,f></w,th,f>	M,W
46	11-Nov	6am-6pm	4pm-8am	7am-5pm					СМ	M-F <sup>10'11</sup>	M-F <sup>10'11</sup>	CM	3	СМ	3	3	СМ	<w,th,f></w,th,f>	T
47	18-Nov	6am-6pm	4pm-8am	7am-5pm					СМ	M-F <sup>10'11</sup>	M-F <sup>10'11</sup>	СМ	3	СМ	3	3	СМ	<w,th,f></w,th,f>	Т
48	25-Nov	7am-7pm	3pm-8am	7am-4pm					СМ	M-F <sup>101'1</sup>	M-F <sup>10′11</sup>								
49	2-Dec	8am-6pm	3pm-9am	8am-4pm															
50	9-Dec	8am-6pm	3pm-9am	8am-4pm															

NOTES: This table represents PRELIMINARY preseason fishery expectations only; modifications to these expectations may occur inseason, as necessary for stock conservation and allocation. Fishers should call the commercial fishing hotline at (360) 902-2500 to verify any opening before going fishing.

Codes:	CK = Chinook	CM = Chum	MGT = Directed Management Species	RN = Reef Net
	CO = Coho	PK = Pink	SK = Skiff Gillnet	PS = Purse Seine
	SO = Sockeye		GN = Drift Gillnet	BS = Beach Seine

< > = Daylight Gillnet Hours for days inside brackets

Days separated by dashes denote continuous hours (24 hours / day), except for SK and BS gear (time is 7 AM to 7 PM) and in Areas 7 and 7A. \* = TBD during Fraser River Sockeye and Pink openings; 7AM – Midnight Gillnet hours during fall chum fisheries.

Drift GN and Skiff GN Mesh Size restrictions: CK= 7" minimum mesh CO= 5" minimum mesh 60 mesh maximum depth in Area 9A (Port Gamble Bay) CM= 6¼" minimum mesh SO = 5" min., 5½" max. mesh PK = 5" min., 5½" max. mesh; (Area 10, 4 ½" min.) 60 mesh maximum depth in Area 8 (Skagit Bay)	<ul> <li><u>Purse Seine Restrictions:</u></li> <li>3½ " min. mesh in main body of net and in the bunt.</li> <li>5-inch strip required in all except sockeye and pink fisheries.</li> <li>12" gap corkline modification for sea bird escape.</li> <li>Purse seines must use brailer and recovery box in Areas 7/7A and in Areas 7B/C prior to Fraser Panel relinquishing control.</li> <li>Purse seines release Chinook in all areas (except in Area 7B prior to Oct 28).</li> <li>Purse seines release coho in Areas 7, 7A, 10, 11, at all times &amp; in 7B prior to September 2.</li> <li>Purse seines release chum in Areas 7/7A through 9/30 and at all times in 8A.</li> <li>Other purse seine release requirements in effect. Refer to Hotline.</li> </ul>
<u>Gillnet Gear Restrictions:</u> Nets must be marked within 5 feet of each end with 2 red size A3 buoys and every 50 fathoms along cork line with size A1 buoys. "Seabird Strip" requirement for Area 7/7A sockeye fisheries. Skiff gillnets must be retrieved by hand only (no hydraulics). Gillnets release Chinook and coho 10/11 through 10/20 in 7 &7A	Reef Net Restrictions: Reef nets release wild Chinook through 9/30, all Chinook after 9/30. (300 marked Chinook cap for all gears. Logbooks required for retention of marked Chinook, refer to page 16). Reef nets release wild coho and all chum through 9/30.

Gillnets release Chinook and chum in 12A at all times, Chinook in 6D and 9A at all times, and chum in 6D through 10/15 and 9A through 9/30.

#### Beach Seine Restrictions:

Must release all salmon except coho at all times in 12A.

Fishing Days: M=Monday; T=Tuesday; W=Wednesday; Th=Thursday; F=Friday; Sa=Saturday; Su=Sunday. Single days or days separated by commas denote that daily/nightly fishing hours are in effect.

Late-Season Fisheries: Fisheries scheduled late in the season, especially those targeted at hatchery surplus, may be scheduled to open or close at any point during the week. Frequent contact with the hotline is advised. Also note that such late-season fisheries may include modifications necessary to achieve the desired harvest level; for example, shorter fishing hours, additional area restrictions, and/or limited participation.

# All the above fishing schedules are subject to inseason adjustment. Always check the WDFW commercial fishing hotline at (360) 902-2500 before going fishing.

Tabl	e 5. C	ontii	nued															
Mark	Meel		Area 10/11		Area 12/12B			ŀ	Area 12C <sup>1</sup>	5		Area	12A	Ar	ea 9A	A	rea 6D	Skiff Gillnet &
Mgt. Week	Week Begins	MGT	GN <sup>14</sup>	PS	MGT	GN	PS	MGT	GN	PS	MGT	SK	BS	MGT	SK⁵	MGT	SK	Beach Seine Hours <sup>2</sup>
31 32 33	29-Jul 5-Aug 12-Aug																	
34 35	12-Aug 19-Aug 26-Aug										CO CO	3 3	T,W,Th,F M - F	CO CO	Su-Sa Su-Sa			7am-7pm 7am-7pm
36 37	2-Sep	<u> </u>			<u> </u>						CO CO	3	M - F M - F	CO CO	Su-Sa			7am-7pm
38	9-Sep 16-Sep	CO CO			CO CO						CO	3 3	M - F	CO	Su-Sa Su-Sa	СО	F,Sa	7am-7pm 7am-7pm
39 40	23-Sep 30-Sep	CO CO			CO CO						CO	יי	M - F	CO CO	Su-Sa Su-Sa	CO CO	T,W,Th,F M - F	7am-7pm 7am-7pm
41 42	7-Oct 14-Oct	CO CM	T,W	М	CO CM	<t,th></t,th>	М							CO CO	Su-Sa Su-Sa	CO CO	M - F M - F	7am-7pm 7am-7pm
43 44	21-Oct 28-Oct	CM CM	Su,W <sup>13</sup> T.W	T,Th M	CM CM	<m,w> <t,th></t,th></m,w>	T,Th M							CO	Su-Sa			7am-7pm 7am-7pm
45	4-Nov	СМ	Su,W <sup>13</sup>	T,Th	СМ	<m,w></m,w>	T,Th	СМ	<m,w></m,w>	T,Th								7am-7pm
46 47	11-Nov 18-Nov	CM CM	T,W <sup>13</sup> Su,W <sup>13</sup>	M T	CM CM	<t,th> <m></m></t,th>	M T	CM CM	<t,th> <m,w></m,w></t,th>	M T								7am-7pm 7am-7pm
48 49	25-Nov 2-Dec																	
50	9-Dec																	

#### **Table Footnotes:**

- \1 Openings are subject to change by emergency regulation inseason; Exclusion zones and inseason restrictions applicable to Puget Sound fisheries are described in WAC 220-47-307.
- 12 Hours are expressed in local time and use Pacific Standard and Pacific Daylight Time (PDT) as defined per WAC 220-47-310; the hours listed in Table 5 are in effect unless otherwise noted. Daytime fisheries ending on a Friday close at 4PM per RCW 77.50.010(1). Fraser Panel fishing times will differ from these hours. WAC 220-47-410 prohibits gillnet openings in the Fraser sockeye or pink fisheries between midnight and 1½ hours after sunrise, to provide protection to seabirds.
- \3 Fisheries cancelled or delayed to protect stocks of concern, per PFMC and North-of-Falcon pre-season agreements, opening possible per inseason run size adjustments.
- \4 Fishing days in Area 7C are scheduled for the same days as in 7B during weeks 33-36; Areas 7B and 7C may be restricted in the Chinook management period and Area 7B may be restricted in the coho management period to ensure hatchery escapement needs are met.
- \5 5AM 9PM daily schedule for reef net gear.
- \6 Open 24 hours per day from 7AM 8/19 through 7PM 10/27.
- \7 Gillnet fishers must use recovery boxes, release Chinook and coho, and limit soak time (first mesh in to last mesh out) for sets to not exceed 45 minutes in Areas 7 and 7A during weeks 41 and 42.
- \8 Gillnet open 24 hours per day from 7:00 AM 9/23 until midnight 10/27.
- \9 Purse seine open 24 hours per day from 7:00 AM 9/23 until 6 PM 10/27.
- \10 7B Whatcom Creek Zone (east of a line from Post Point to the flashing red light at the west entrance to Squalicum Harbor) is open 7 days per week during chum season beginning 10/31.
- \11 Open 24 hours per day from 'daily hours' start time on Monday until 4:00 PM on Friday.
- \12 Limited participation, two boats only.
- \13 Adjusted gillnet hours in Areas 10/11, 4:00 PM Midnight.
- \14 Adjusted gillnet hours in Areas 10/11, closes at 9:00 AM the following day unless otherwise noted.
- \15 Beach seine fishery (Hoodsport Hatchery Zone only) Weeks 46 to 48 pending discussions with PNPTC and Skokomish Tribe.
- \16 Adjusted gillnet hours in Area 7B weeks 36-38, open 24 hours per day from 7:00 AM Monday until 7:00 AM Friday.

# **2012 COMMERCIAL LICENSE INFORMATION**

General license requirements and fees for Puget Sound commercial salmon fishing are included in this pamphlet, and available online at: *http://wdfw.wa.gov/lic/commercial/limited\_salmon.html* For additional information on the subject of licensing, fishers are advised to contact the WDFW Licensing Division at (360) 902-2464 (select option 4).

LICENSE TYPE	<b>Resident</b>	Non-Resident
Puget Sound Salmon gillnet	\$480*	\$785*
Salmon purse seine	\$630*	\$1085*
Salmon reef net	\$480*	\$785*
Non-Participation Renewal (Deadline 3 <sup>rd</sup> Monday in	\$115*	\$115*
September)	*Includes \$100 Surcharge	*Includes \$100 Surcharg
Emerging commercial fishery permit	\$185	\$295
Limited Participation pink fishery permit	\$250	\$250
Replacement fee for lost or destroyed license	\$20	\$20
Re-designation Fee to change designated vessel	\$35	\$35
Re-designation fee to change the designated	\$22	\$22

#### LICENSE TYPES AND FEES

#### **ADDITIONAL LICENSE INFORMATION**

Limited licenses - No new commercial salmon licenses are being issued (i.e. no new licenses issued after May 6, 1974, only renewals).

Expiration date - licenses expire at midnight on December 31 of year for which issued.

License renewals:

- license renewal allowed only if license was held during the previous year, or
- license was acquired by transfer.
- non-participation renewal:
  - authorizes the holder of a salmon license to renew it for the following year but not to participate in the fishery during that calendar year. Call WDFW Commercial Licensing for more information, 360-902-2464.

No commercial fishing allowed - if no harvest opportunity occurs in fishery corresponding to the license:

- license requirement for that fishery for that year will be waived, or
- applicable license fees will be refunded upon return of the license.
- license will be renewed by verifying license was held in year prior to no harvest opportunity allowed.

License suspension - non-compliance with a support order will result in license being suspended.

License transfers:

applicant must have signature of transferor notarized. Applicant who is descendant with legal certification supporting transfer may transfer license without signature notarization.

Liens on licenses - no security interest or liens, including tax liens, may be enforced on licenses.

#### VESSEL DESIGNATION

Commercial salmon fishing licenses may be issued whether applicant designates a vessel on the license or not, however no more than one vessel may be designated on a license at one time.

Vessel may not be designated on more than one license, unless licenses are for different fisheries.

License <u>not valid</u> for taking or delivering salmon <u>unless</u> a vessel is designated on the license.

#### Vessel substitutions:

Requirement for substitution of vessel designated on license:

- license holder must surrender previously issued license and annual decals to department
- must submit appropriately completed application along with \$35 fee.
- limitations on number of vessel substitutions (unless license holder owns all vessels identified on the application):
  - no more than once in any seven-day period.
  - maximum of four times per calendar year.

#### VESSEL REGISTRATION DECALS AND 10-INCH NUMBERS

- Two decals are issued by the department for vessel designated on any license.
  - permanent vessel registration number and a set of two decals are issued when the vessel is designated.
  - year decal is issued annually.
- decals must be affixed to the registered vessel:
  - in permanent manner.
  - clearly visible from each side of the vessel.
- vessels fishing commercially or delivering food fish must display in ten-inch tall numbers/letters of proportional width visible from each side of the vessel one of these:
  - official Coast Guard documentation number, or
  - complete state registration number, or
  - Alaska Department of Fish & Game registration number.

#### **DESIGNATED AND ALTERNATE OPERATORS**

Only the primary operator, or alternate operators listed on the license, may operate the vessel while fishing for or delivering salmon.

Businesses holding license may designate a primary operator and alternate operators:

- ➢ if a sole proprietorship business, the primary operator must be the sole proprietor.
- if a partnership, the primary operator must be a partner.
- if a corporation, the primary operator must be a corporate officer.

Number of alternate operators allowed:

 license holder may designate up to two alternate operators for the license.

License holders substituting designated operator:

- > must surrender the fishery license card.
- re-designated operator must meet criteria for business-appointed designated operators (set forth below).
- must pay appropriate fee.

Requirements for alternate operators:

- alternate operators must possess an alternate operator's license.
- must be at least 16 years of age.
- no individual may possess more than one alternate operator's license.

Person designated as an alternate operator must possess an alternate operator's license.

An alternate operator's license alone does not allow an individual to operate a vessel or sell catch to a licensed wholesale dealer. Only those operators shown on the plastic card may operate the vessel in that fishery.

Holder of alternate operator's license may be designated as an alternate operator on an unlimited number of licenses.

Fee to change designation - fee of \$22 to change alternate operator designation on the license.

## **D**EFINITIONS

- Authorized department representative: any person employed by the department and performing department activities, or any other person under the direct supervision of an employee and who is performing department activities.
- **Bunt**: last portion of the purse seine net to be pulled aboard the catching vessel; designed to form the bag that holds the net's catch after the net is pursed.
- **East Point Line**: a line projected from the low water range marker in Boundary Bay on the international boundary through the east tip of Point Roberts to the East Point Light on Saturna Island in the Province of British Columbia.
- **Fish length measure**: the shortest distance between the extreme tip of the tail and the extreme tip of the snout or jaw, whichever extends the farthest, measured while the fish is lying in a prone and normal position.
- **Initiative 77 line**: a line, created by the initiative process, defined in RCW 77.050.010, which regulates areas within Puget Sound where commercial salmon fishing may occur during designated time periods.
- **Iwersen Dock Line**: a line projected from Iwersen Dock on Point Roberts to the Georgina Point Light at the entrance to Active Pass in the Province of British Columbia.
- **Mile:** any reference to "mile" means a nautical mile; a nautical mile is equal to 1,852 meters or approximately 6,076 feet.
- Net length measurement: length of any net is defined as its measurement along the cork line.
- **Net mesh measurement**: size of a mesh (except purse seine, trawl, and Hood Canal shrimp pot net) defined as the distance between the inside on one knot to the outside of the opposite vertical knot of one mesh when the mesh is stretched vertically, while wet, by using a tension of ten pounds on any three consecutive meshes, then measuring the middle mesh of the three while under tension.
- **Operate**: relative to vessel operation, it means to control the deployment or removal of fishing gear from state waters while aboard a vessel or to operate a vessel delivering food fish or shellfish taken in offshore waters to a port within the state.
- **Purse seine**: a fishing gear consisting of a lead line, cork line, auxiliary lines, purse line, and purse rings and mesh webbing fashioned and used to encircle fish and prevent their escape under the bottom of the net by means of the purse line so that it forms a closed bag.
- **Purse seine mesh size**: distance between the inside of one knot to the outside of the opposite vertical knot of one mesh. Minimum purse seine mesh size is met if a wedge of legal size can be passed without undue force through the mesh while wet.
- **Reef net**: an open bunt square or rectangular section of mesh netting, suspended between two anchored boats, designed to impound salmon passing over the net when the net is raised to the surface. Leads must be floating at all times, except under stress of tidal conditions, and shall not be fixed to any pilings, nor shall the lead be constructed of any kind of mesh webbing. No principle of a fyke net or fish trap may be employed.
- **Set net**: a gillnet which is anchored, tied, staked, laid in part on shore, or whose lead line is so heavily weighted that it cannot drift.
- **Time**: all references to time in regulations shall be local time; (summer and fall) local time is Pacific Daylight if prior to first Sunday in November, and Pacific Standard Time during the first Sunday in November and thereafter.
- **Trammel net**: a gillnet hung with two or more mesh webs substantially parallel to each other, suspended from a common cork line and having either one or several lead lines.

# WHOLESALE FISH BUYING/SELLING/CATCH REPORTING

The information contained herein is not a complete summary of all laws and regulations pertaining to the commercial wholesale seafood industry. For actual language refer to the appropriate RCW and WAC regulations which can be found on the Internet at the WA. State Office of the Code Reviser:

http://slc.leg.wa.gov/

#### **DIRECT RETAIL ENDORSEMENT**

The Direct Retail Endorsement (DRE) option enables fishers to sell their catch of salmon, sturgeon and crab at temporary food service establishments or directly to restaurants or similar food service businesses.

- limited to natural persons (no businesses, etc.) who hold a commercial salmon or crab license
- requires letter from appropriate county health department and possession of food and beverage worker's permit
- must document catch on fish receiving ticket
- sales restricted to a temporary food service establishment or directly to restaurants or similar food service businesses.

Annual license fee – fee for a direct retail endorsement license is \$50.

#### WHOLESALE FISH DEALER'S LICENSE

Wholesale fish dealer's license required for:

- commercial processing of food fish or processing of personal use food fish.
- business to engage in wholesale selling, buying, or brokering of food fish (not required of businesses buying exclusively from licensed wholesale dealers or selling solely at retail).
- fishermen to land and sell their catch to anyone other than a wholesale dealer within or outside the state, unless in possession of a Direct Retail Endorsement.
- a business to engage in commercial manufacture or preparation of fertilizer, of fertilizer, oil, meal, caviar, fish bait, or other byproducts from food fish or shellfish.
- ➤ a business which employs a fish buyer.

Private cultured aquatic products do not require wholesale fish dealer's license: if processing, wholesale selling, buying, or brokering private sector cultured aquatic products. Contact WDFW license division to be certain. Annual license fee - fee for a wholesale dealer's license is \$250

Display of license - wholesale dealer's license must be displayed at business premises of holder.

#### WHOLESALE FISH DEALERS AND FISH BUYERS

Wholesale fish dealers are encouraged to obtain and consult the **WDFW "Wholesale Dealer and Broker Direct Retail Endorsement Information Guide"** updated January 2006. A copy is available by calling (360) 902-2464. A brief summary of requirements is provided below. Wholesale fish dealers:

- are responsible for documenting commercial harvest of food fish and shellfish.
- or their designees, are the only ones allowed to receive forms (fish receiving tickets) for accounting for commercial catch.
- require a performance bond, savings account assignment or certificate of deposit before they may take possession of food fish or shellfish. (Contact WDFW License Division for further details regarding performance bonds.)
- ▶ who are individuals may be fish buyers.
- may employ licensed fish buyers.
- shall not allow employees, not licensed as fish buyers, to use their license to buy fish or shellfish at wholesale.

Fish buyers:

- must possess a fish buyer's license to buy fish for a wholesale fish dealer.
- ➤ can represent only one wholesale fish dealer.
- ➢ license fee is \$95.

#### FISH TICKETS AND SALE OF FISH

Sale or delivery of salmon - only the license holder, or licensed alternate operators designated on the license, may sell or deliver the fish.

Every delivery to a wholesale fish dealer must be recorded on a separate fish receiving ticket. Fishers with a Direct Retail Endorsement are required to complete fish receiving tickets.

It is unlawful to:

- use anything other than official state of Washington fish receiving ticket for reporting catch.
- misrepresent, falsify, or omit any required entry on a fish ticket.
- purchase salmon eggs without also purchasing all salmon taken by the fisher, including the salmon carcasses from which the eggs were removed.

Immediate completion of appropriate fish receiving ticket required of person originally receiving or purchasing the fish.

Employee, authorized by the wholesale fish dealer to receive or purchase fish at the dealer's business location, may initiate and sign fish receiving tickets on behalf of the dealer.

business or firm is responsible for accuracy and legibility of all documents initiated in its name.

Signatures on fish receiving tickets:

- deliverer of fish or holder of a Direct Retail Endorsement must sign fish receiving ticket, and signature is deemed to be certification of correctness of all entries on the ticket.
- original receiver of fish must sign the fish receiving ticket
- fish receiving tickets may not be signed prior to the wholesale purchase or landing of fish or shellfish.

If recording harvest from two or more catch areas on the same fish receiving ticket, then total number and lbs for each species caught, must be separated for each area on the fish receiving ticket.

#### **QUICK REPORTING INFORMATION**

#### (WAC 220-69-240(12))

All commercial purchases of salmon and sturgeon are designated as "quick reporting required",

dealers and fishers operating with a DRE must provide a summary of fish receiving tickets to the department by 10:00 a.m. of the day following purchase date.

#### Fish ticket summaries must include:

- dealer or DRE holder name, purchasing location, date of purchase, each fish ticket number (including alpha) used on the purchasing date, catch data for each fish ticket used including: Total number of days fished, gear type, catch area, species, number caught, and total weight for each species purchased. All take home fish not purchased (wholesale dealer) or sold (DRE) must also be reported.
- faxing individual fish tickets is preferred, but a summary report form may be downloaded from the web at:
  http://wdfu.urg.com/fishing/commercial.html

*http://wdfw.wa.gov/fishing/commercial.html* or may be obtained by contacting (360)-902-2714.

Transmit Puget Sound commercial catch data by either:

FAX transmission to: (360) 902-2949

E-mail to: psfishtickets@dfw.wa.gov

Telephone to: (866)-791-1279

State copies of fish receiving tickets must be received here within **six (6)** working days:

Department of Fish & Wildlife 600 Capitol Way N. Olympia, Washington 98504-1091 Commercial Harvest Data Team Fish Science 6<sup>th</sup> FL

For further information on fish receiving tickets, contact WDFW License Division at (360) 902-2464.

# **REGULATIONS, CATCH AREAS, AND EXCLUSION ZONES**

This section is a summary of both legislative (RCW) laws and administrative (WAC) rules regarding requirements and conduct of all-citizen (non-treaty) Puget Sound commercial salmon fisheries. It is a synopsis of general rules affecting Puget Sound commercial salmon fishers, and is intended to offer commercial fishers vital information to assist them in their lawful commercial fishing operations. This summary does not list all rules or details of a number of extremely complicated topics (e.g. licensing).

#### **GENERAL RULES**

#### **UNLAWFUL TO:**

- Take, fish for, or possess salmon for commercial purposes in Puget Sound unless taken by specific rules adopted by the department.
- Take, or fish for salmon for commercial purposes in Areas 7 or 7A unless in immediate possession (on your person) of a Fish Friendly certification card demonstrating attendance of a Fish Friendly workshop.
- Take, fish for, possess, or transport food fish except at the times, places, and manner for the species, quantities, sizes, or sexes provided for in the department's regulations.
- Possess aboard a vessel any fish in a condition that its species, length, weight, or sex cannot be determined if there is a species, length, weight, or sex restrictions in effect.
- Fail to cooperate with department personnel related to:
  - submission of gear for inspection
  - inspection of catch for collection of sampling data
  - collection of materials from fish (e.g., snouts containing coded-wire tags, scales, tissues for genetic stock identification, etc.)
- Fail to make or return any report required by the department.
- For any individual, firm, or corporation to fail to show on demand fish tickets or sales documents to department employees or enforcement officers.
- Possess a fishery license card unless the bearer is the license holder or operator designated on the license.
- Fail to comply with all provisions in special permits, and unlawful to perform any act not authorized in any special permit issued by the department.
- Fail to comply with all provisions in special permits, and unlawful to perform any act not authorized in any special permit issued by the department.

- Fish for, harvest, deliver, or possess food fish unless first:
  - license holder has designated the vessel, and, in addition
  - the department has issued a license showing the vessel so designated, and, in addition
  - the vessel operator has the license in physical possession.
- Carry aboard a commercial fishing vessel a licensed net or combination of nets whether fished singly, or separately, in excess of the maximum size or length permitted for a single net in that area.
- Construct, install, use, operate or maintain in state waters any of the following gears or appliances for catching salmon:
  - pound net
    - round haul net fish trap
  - lampara net fish wheel
- scow fish wheel
- set net
- weir
- any fixed appliance
- Place commercial fishing gear in waters closed to commercial fishing, except reef net gear and gear being tested under supervision of the department.
- Bring a vessel, not licensed for salmon, into state waters unless all salmon fishing gear is stowed below deck or placed in a position so as to not be readily available for fishing.
- Retain other food fish species caught incidentally unless those fish are lawful for commercial bottom-fishing gear during that same time and in that same area.
- To use the following for purposes other than human consumption or fishing bait:

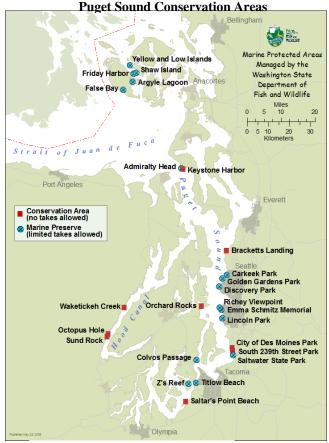
Pacific halibut	Chinook salmon
pink salmon	sockeye salmon
Pacific herring	coho salmon

#### **UNLAWFUL TO:**

- Fail to return to the water <u>immediately, with the</u> <u>least harm possible</u>, small fish (under minimum size limits) or species not to be retained. Fish may be immediately placed in a working recovery box and then released after revival.
- Fish for food fish while in possession of fish that don't meet the regulations for the area being fished (lawful for vessels to transport legally harvested food fish across waters where the catch would be unlawful to take or possess).
- Transport commercial quantities of salmon unless the person possesses a completed Washington commercial fish transportation ticket. Does not apply to:
  - salmon being transported in the catching vessel.
  - salmon purchased at retail, provided the purchaser possesses a sales receipt documenting the purchase.
  - salmon for which a fish receiving ticket has been completed.
  - hatchery carcass sales.
- Use a fish pew, pitchfork, or other instrument that will penetrate the body while sorting commercial catches for fish not to be retained.
- Sell, purchase, or offer for sale or purchase salmon unless taken in a lawful season and fisher has a valid commercial fishing license in possession.
- Sell salmon taken under a commercial license to anyone other than a wholesale fish dealer, unless the seller (license holder) is also a licensed wholesale fish dealer or has a Direct Retail Endorsement.
- Fail to sell all salmon taken under a commercial license.
- Discard salmon that may be lawfully retained except those unmarketable due to pinniped predation.
- Sell or barter salmon eggs unless all carcasses from which the eggs have been removed are sold to the same buyer.
- Fish for salmon for personal use from any vessel that has commercially caught salmon aboard.
- Retain for personal use more than the equivalent of one daily sport bag limit for the area fished. If commercially caught salmon are retained for personal use the daily limit and possession limit also apply to crew members of the licensed fishing vessel.

Operate vessel while fishing or transporting catch unless license holder or alternate operators designated on that license.

Fish for or possess food fish taken from a conservation area defined in Chapter 220-16 WAC including:



- San Juan Island Marine Preserve Area
- Admiralty Head Marine Preserve
- Keystone Conservation Area
- Brackett's Landing Shoreline Sanctuary Conservation Area
- Carkeek Park Marine Preserve
- Golden Gardens Park Marine Preserve
- Discovery Park Marine Preserve
- Richey Viewpoint Marine Preserve
- Emma Schmitz Memorial Marine Preserve
- Lincoln Park Marine Preserve
- Orchard Rocks Conservation Area
- Waketickeh Creek Conservation Area
- Octopus Hole Conservation Area
- Sund Rock Marine Preserve
- City of Des Moines Park Conservation Area
- South 239<sup>th</sup> Street Park Conservation Area
- Saltwater State Park Marine Preserve
- Colvos Passage Marine Preserve
- Titlow Beach Marine Preserve
- Zee's Reef Marine Preserve
- Saltar's Point Beach Conservation Area.

# **PURSE SEINES**

**RELEASE OF INCIDENTALLY CAUGHT FISH:** Retention of the following salmon taken with purse seine gear is prohibited:

- Chinook at all times in Areas 7, 7A, 8, 8A, 8D, 10, 11, 12, 12B, 12C; and prior to Oct 28 in 7B.
- Coho at all times in Areas 7, 7A, 10, 11; and prior to Sept 2 in Area 7B.
- Chum at all times in Area 8A; and prior to Oct 10 in Areas 7 and 7A.

#### SALMON MINIMUM SIZE LIMITS:

- Chinook 28 inches
- ➤ coho \_\_\_\_16 inches
- other salmon no minimum size

#### **UNLAWFUL TO:**

- Carry on deck or in skiff, extra lead or portion of a lead unless stowed below deck on the seine vessel during fishing operation.
- Allow salmon species that are unlawful to retain or undersized salmon to pass through a power block or onto a power reel or drum.
- ▶ Land salmon directly into the hold:
  - Must first land catch onto the deck, or sorting tray or table, with **hatch covers closed**.
  - May not open hatch covers and load catch below deck until release or placement in recovery box of all salmon that may not be retained is completed.

A purse seine considered to no longer be fishing once both ends of the net are attached to the primary vessel.

#### **PURSE SEINE GEAR REQUIREMENTS:**

(see *Purse seine mesh size* in definitions section for mesh measurement).

- ➢ Webbing Minimum Twine Size:
  - 210/30d nylon.
  - 12 thread cotton.
  - Equivalent diameter in any other material.
- Maximum Net Length:
  - 1800 feet along the cork line while wet.
  - Purse seine and lead combined may not exceed 2200 feet.

- ➢ Web of purse seine and lead may not:
  - Be lashed together to form one continuous piece of webbed gear.
  - Contain mesh of a size less than 3 <sup>1</sup>/<sub>2</sub> inches.
- Bunt Dimensions / Restrictions:
  - Not more than 10 fathoms long.
  - Mesh size not less than  $3\frac{1}{2}$  inches.
- 5 Inch Strip Requirement:
  - Required in all areas, except not applicable during sockeye and pink salmon management.
  - Minimum mesh size of 5 inch stretch mesh.
  - Must be located in top 100 meshes of net (nearest the corkline) within 75 fathoms of bunt, but not in the bunt.
- Cork Line Bird Openings:
  - Requires at least 4 sections, each at least 12 inches in length (no corks or floats attached).
  - Location of bird openings in cork line:
    - One must be in bunt within 5 fathoms of seine net.
    - Other three must be at least 20 fathoms apart and within 75 fathoms of the bunt.

**BRAILING OF CATCH REQUIRED** in all openings in Areas 7 and 7A, and during openings under Fraser Panel control in Areas 7B and 7C:

- An operational recovery box is required for the duration of fishing to participate in open areas where brailing is required.
- Must use a brailer or dip net to remove all salmon from the seine net prior to removing seine net from the water.
  - Brailer made with rigid hoop, handle, and bag of web.
  - Bag to be opened by releasing a line running through rings attached to bottom of bag.
  - Bag must be soft knotless web with mesh not to exceed 2¼ inches (57 mm) measured along two contiguous sides of a single mesh.
  - Dip net must be a shallow bag of soft knotless web attached to a handle.

#### (Purse seine brailing of catch continued...)

• Fish may be brought on board the fishing vessel without using a brailer or dip net as specified above if the number of fish in the net is small enough that the crew can hand pull the bunt onto the vessel without the use of hydraulic or mechanical assistance

**RECOVERY BOXES** – When electing to or required to use a recovery box it shall be constructed and operated as follows:

Each box and chamber shall be operating during any time that the net is being retrieved or picked. The flow in the recovery box will be a minimum of 16 gallons per minute in each chamber of the box, not to exceed 20 gallons per minute. Each chamber of the recovery box must meet the following dimensions as measured from within the box; the inside length measurement must be 48 inches, the inside width measurements must be 10 inches, and the inside height measurement must be 16 inches. Each chamber of the recovery box must include a water inlet hole between 3/4 inch and 1 inch in diameter, centered horizontally across the door or wall of chamber and 1<sup>3</sup>/<sub>4</sub> inches from the floor of the chamber. Each chamber of the recovery box must include a water outlet hole opposite the inflow that is at least  $1\frac{1}{2}$  inches in diameter. The center of the outlet hole must be located a minimum of 12 inches above the floor of the box or chamber. The fisher must demonstrate to WDFW employees, fish and wildlife enforcement officers, or other peace officers, upon request, that the pumping system is delivering the proper volume of fresh saltwater into each chamber. Any fish that is bleeding or lethargic must be placed in the recovery box prior to being released.

# GILLNETS

Salmon gillnet license is valid only in the geographic area for which it was issued. (Only Puget Sound gillnet licenses are valid in Puget Sound.)

#### **RELEASE OF INCIDENTALLY CAUGHT FISH:**

Retention of the following salmon taken with gillnet and skiff gillnet gear is prohibited: Chinook in Areas 7, 7A from 10/9 through 10/20, in 6D, 9A, and 12A at all times; Coho in Areas 7, 7A from 10/9 through 10/20; Chum in Areas 6D\* through 10/15, 12A at all times and 9A\* through 9/30.

\*In Areas 6D and 9A, any salmon required to be released must be removed from the net by cutting the meshes ensnaring the fish.

#### **UNLAWFUL TO:**

- Allow salmon species that are unlawful to through or onto a power reel or drum.
- Operate any gillnet unless marked with permanent identification:
  - Must include name and gillnet license number of fisher.
  - Must appear within five feet of each end of the net.
  - Must be marked in a visible, legible, and permanent manner.
  - May use buoy, float, or other form of marker, but must be visible on cork line.

#### ALL GILLNETS MUST BE:

- ➤ attended at all times.
- operated substantially in a straight line (no circle setting, etc.).

#### **GILLNET BUOY REQUIREMENTS:**

Two size A-3 RED buoys are required to be affixed at each terminal end of the cork line portion of any drift gillnet. Cork lines are also required to be marked every 50 fathoms with a size A-1 RED buoy.

#### **GILLNET GEAR REQUIREMENTS:**

- Maximum Net Length:
  - Drift gillnets:
    - 1,800 feet maximum length.
    - May not contain mesh of a size less than 5 inches.
  - Skiff gillnets:
    - 600 feet maximum length.
    - 90 mesh maximum depth, except in Area
       9A where 60 mesh is the maximum depth.
    - May not contain mesh of a size less than 5 inches.
    - Must be retrieved by hand only (no hydraulics may be used).

# AREAS 7/7A SOCKEYE OR PINK SALMON FISHERY REQUIREMENTS:

- "Bird web" required during participation in Area 7/7A sockeye or pink fisheries:
  - first 20 meshes below cork line must be 5 inch white opaque mesh.
  - mesh must be nylon twine of minimum 210/30d (#12) diameter.
- night time closure:
  - may not fish gillnet gear between 12:00 midnight to 1<sup>1</sup>/<sub>2</sub> hours after sunrise.

#### **GILLNET MESH RESTRICTIONS** FOR TARGET SPECIES

Target Species CHINOOK	Mesh Size Restrictions 7-inch minimum mesh
Соно Соно Area 9А	5-inch minimum mesh 60 mesh maximum depth (in addition to above mesh requirements).
PINK	5-inch minimum and $5\frac{1}{2}$ maximum mesh (Area 10 - $4\frac{1}{2}$ minimum)
PINK Area 8	60 mesh maximum depth (in addition to mesh requirements).
Сним	$6^{1/4}$ -inch minimum mesh
FRASER SOCKEYE	5-inch minimum and $5\frac{1}{2}$ maximum mesh.

# AREAS 7&7A CHUM FISHERY SPECIAL REQUIREMENT:

- Recovery boxes required to participate in fishery from 10/10 through 10/20 (see below)
- soak time (first mesh in to last mesh out) not to exceed 45 minutes per set.

**RECOVERY BOXES** – When electing to or required to use a recovery box it shall be constructed and operated as follows: Each box and chamber shall be operating during any time that the net is being retrieved or picked. The flow in the recovery box will be a minimum of 16 gallons per minute in each chamber of the box, not to exceed 20 gallons per minute. Each chamber of the recovery box must meet the following dimensions as measured from within the box; the inside length measurement must be 48 inches, the inside width measurements must be 10 inches, and the inside height measurement must be 16 inches. Each chamber of the recovery box must include a water inlet hole between 3/4 inch and 1 inch in diameter, centered horizontally across the door or wall of chamber and  $1\frac{3}{4}$  inches from the floor of the chamber. Each chamber of the recovery box must include a water outlet hole opposite the inflow that is at least  $1\frac{1}{2}$  inches in diameter. The center of the outlet hole must be located a minimum of 12 inches above the floor of the box or chamber. The fisher must demonstrate to WDFW employees, fish and wildlife enforcement officers, or other peace officers, upon request, that the pumping system is delivering the proper volume of fresh saltwater into each chamber. Any fish that is bleeding or lethargic must be placed in the recovery box prior to being released.

# **REEF NETS**

#### **REEF NET SALMON RELEASE REQUIREMENTS:**

Release wild Chinook, wild coho and all chum through September 30 (wild species are identified by an intact adipose fin). Release all Chinook after September 30.

#### **REEF NET GEAR RESTRICTIONS:**

- ➢ 300 mesh maximum on any side of the net.
- may not contain mesh of a size less than 3<sup>1</sup>/<sub>2</sub> inches.

Leads:

- maximum of two leads.
- maximum of 200 feet in length (measured from bow of boats to nearest end of the head buoys)
- unlawful to use any false, detached, or auxiliary lead.

# AREAS 7&7A MARKED CHINOOK RETENTION SPECIAL REQUIREMENTS:

- Cap of 300 unmarked for all gears.
- Logbooks required for retention. Logbook requirements:
  - Immediate possession of WDFW Logbook required for participation (contact Dept. to obtain).
  - Completed logs are to be submitted and received within **six (6)** working days of landing to:

Puget Sound Commercial Salmon Manager Department of Fish & Wildlife 600 Capitol Way North Olympia, WA 98501-1091

#### **UNLAWFUL TO:**

set, maintain, or operate reef net gear that places the stern of any reef net boat within 800 feet in front of or behind the head buoys of any row of reef net gear.

# **BEACH SEINES**

The Puget Sound beach seine salmon fishery is designated as an emerging commercial fishery for which a vessel is required. An emerging commercial fishery license and an experimental fishery permit are required to participate in this fishery.

- The department will issue four salmon beach seine experimental fishery permits
- Permit holders are required to participate in the salmon beach seine salmon fishery. If the permit holder fails to participate, the permit issued to that fisher will be voided and a new permit will be issued through a random drawing from the applicant pool.

#### **BEACH SEINE GEAR RESTRICTIONS:**

(see *Purse seine mesh size* in definitions section for mesh measurement).

- ▶ 990 foot maximum length.
- Maximum 200 mesh depth.
- May not contain mesh size of less than 3 inches or greater than 4 inches.
- Webbing minimum twine size:
  - 210/30d nylon.
  - 12 thread cotton.
  - equivalent diameter in any other material.

Net mesh measurement - see *Purse seine mesh size* in definitions section.

#### **RELEASE OF INCIDENTALLY CAUGHT FISH:**

- ➢ In area 12A fishers can only retain coho.
  - It is unlawful to retain all salmon species, except coho, at all times in this area.

#### **TESTING COMMERCIAL FISHING GEAR**

Unlawful to test commercial gear, except:

- must obtain authorization from department (<u>must</u> <u>contact department's Enforcement Office in</u> <u>Olympia</u> PRIOR to test by calling (360) 902-2936).
- within designated areas and times
  - gear may be tested only between the hours of 8:00 a.m. and 4:00 p.m.
  - designated sites are:

<u>Bellingham Bay</u> - inside and north of a line from Governor's Point to the south tip of Eliza Island to Point Frances in waters 10 fathoms and deeper. <u>Boundary Bay</u> - north of a line from Birch Point to Point Roberts and south of the international boundary in waters 10 fathoms and deeper during times not under Fraser Panel control.

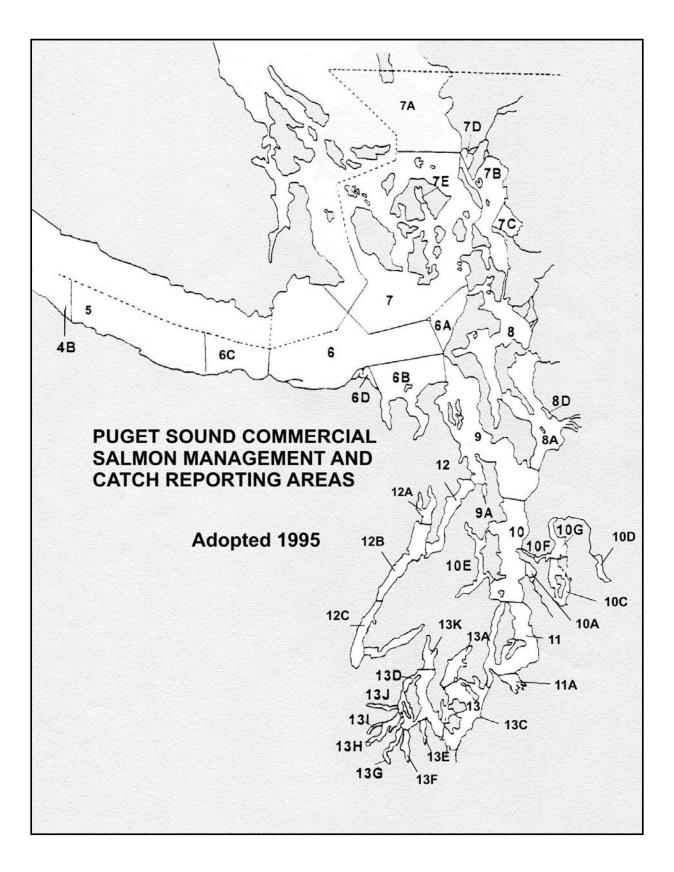
<u>San Juan Channel</u> - within a 1 mile radius of Point Caution during times not under Fraser Panel control.

<u>*Port Angeles*</u> - inside and west of a line projected from the east tip of Ediz Hook through buoy C "1" to the mainland.

<u>*Port Gardner*</u> - within a 2 mile radius of the entrance of Everett breakwater in waters 10 fathoms and deeper.

<u>Central Puget Sound</u> - between lines from Meadow Point to Point Monroe and Skiff Point to West Point in waters 50 fathoms and deeper. <u>East Pass</u> - between lines from Point Robinson true east to the mainland and from Dash Point to Point Piner in waters 50 fathoms and deeper. <u>Port Townsend</u> - westerly of a line from the Coast Guard station in Port Townsend to Walan Point to Kala Point in waters 10 fathoms and deeper.

- sets limited to 20 minutes exclusive of setting and retrieving time.
- incidentally caught fish and shellfish must be returned to the water immediately.
- no fish or shellfish may be retained aboard the vessel at any time during the test.



2012 Puget Sound Commercial Salmon Regulations

# PUGET SOUND SALMON MANAGEMENT AND CATCH REPORTING AREAS (WAC 220-22-030)

- AREA 4B shall include those waters of Puget Sound easterly of a line projected from the Bonilla Point light on Vancouver Island to the Tatoosh Island light, thence to the most westerly point on Cape Flattery and westerly of a line projected true north from the fishing boundary marker at the mouth of the Sekiu River.
- AREA 5 shall include those waters of Puget Sound easterly of a line projected true north from the fishing boundary marker at the mouth of the Sekiu River and westerly of a line projected true north from Low Point.
- AREA 6 shall include those waters of Puget Sound easterly of a line projected from the Angeles Point Monument to the William Head light on Vancouver Island, northerly of a line projected from the Dungeness Spit light to the Partridge Point light, westerly of a line projected from the Partridge Point light to the Smith Island light, and southerly of a line projected from the Smith Island light to vessel traffic lane buoy "R" to the Trial Island light.
- AREA 6A shall include those waters of Puget Sound easterly of a line projected from the Partridge Point light to the Smith Island light to the most northeasterly of the Lawson Reef lighted buoys (RB 1 Qk Fl Bell) to Northwest Island to the Initiative 77 marker on Fidalgo Island and westerly of a line projected from Reservation Head on Fidalgo Island to West Point on Whidbey Island.
- AREA 6B shall include those waters of Puget Sound southerly of a line projected from the Dungeness Spit light to the Partridge Point light, westerly of a line projected from the Partridge Point light to the Point Wilson light and easterly of a line projected 155 degrees true from Dungeness Spit light to Kulakala Point.
- AREA 6C shall include those waters of Puget Sound easterly of a line projected true north from Low Point and westerly of a line projected from the Angeles Point Monument to the William Head light on Vancouver Island.
- AREA 6D shall include those waters of Puget Sound westerly of a line projected 155 degrees true from Dungeness Spit light to Kulakala Point.
- AREA 7 shall include those waters of Puget Sound southerly of a line projected true east-west through Sandy Point Light No. 2 (48 degrees, 47.2 minutes north latitude, 122 degrees, 42.7 minutes west longitude, as per U.S. Coast Guard Light List No. 19880), northerly of a line projected from the Trial Island light to vessel traffic lane buoy "R" to the Smith Island light to the most northeasterly of the Lawson Reef lighted buoys (RB 1 Qk Fl Bell) to Northwest Island to the Initiative 77 marker on Fidalgo Island, and westerly of a line projected from Sandy Point Light No. 2 to Point Migley, thence along the eastern shoreline of Lummi Island to Carter Point, thence to the most northerly tip of Vendovi Island, thence to Clark Point on Guemes Island following the shoreline to Southeast Point on Guemes Island, thence to March Point on Fidalgo Island, excluding those waters of East Sound northerly of a line projected due west from Rosario Point on Orcas Island.
- AREA 7A shall include those waters of Puget Sound northerly of a line projected true east-west through Sandy Point Light No. 2 (48 degrees, 47.2 minutes north latitude, 122 degrees, 42.7 minutes west longitude, as per U.S. Coast Guard Light List No. 19880), terminating on the west at the international boundary and on the east at the landfall on Sandy Point.
- AREA 7B shall include those waters of Puget Sound westerly of a line projected 154 degrees true from Sandy Point Light No. 2 (48 degrees, 47.2 minutes north latitude, 122 degrees, 42.7 minutes west longitude, as per U.S. Coast Guard Light List No. 19880) to the landfall on Gooseberry Point, easterly of a line projected from Sandy Point Light No. 2 to Point Migley, thence along the eastern shoreline of Lummi Island to Carter Point, thence to the most northerly tip of Vendovi Island, thence to Clark Point on Guemes Island following the shoreline to Southeast Point on Guemes Island, thence to March Point on Fidalgo Island, northerly of the Burlington Northern railroad bridges at the north entrances to Swinomish Channel, westerly of a line projected from William Point light on Samish Island 28 degrees true to Whiskey Rock on the north shore of Samish Bay, and westerly of the Whatcom Creek mouth, defined as a line projected approximately 14 degrees true from the flashing light at the southwest end of the Port of Bellingham North Terminal to the southernmost point of the dike surrounding the Georgia Pacific treatment pond.
- AREA 7C shall include those waters of Puget Sound easterly of a line projected from William Point light on Samish Island 28 degrees true to Whiskey Rock on the north shore of Samish Bay.
- AREA 7D shall include those waters of Puget Sound easterly of a line projected 154 degrees true from Sandy Point Light No. 2 (48 degrees, 47.2 minutes north latitude, 122 degrees, 42.7 minutes west longitude, as per U.S. Coast Guard Light List No. 19880) to the landfall on Gooseberry Point, and south of a line projected true east from Sandy Point Light No. 2 to the landfall on Sandy Point.
- AREA 7E shall include those waters of Puget Sound within East Sound northerly of a line projected due west from Rosario Point on Orcas Island.

- AREA 8 shall include those waters of Puget Sound easterly of a line projected from West Point on Whidbey Island to Reservation Head on Fidalgo Island, westerly of a line projected from the light on East Point 340 degrees true to the light on Camano Island (Saratoga Pass light #2, Fl Red 4 Sec) southerly of the Burlington Northern railroad bridges at the north entrances to Swinomish Channel and northerly of the state Highway 532 bridges between Camano Island and the mainland.
- AREA 8A shall include those waters of Puget Sound easterly of a line projected from the East Point light on Whidbey Island 340 degrees true to the light on Camano Island (Saratoga Pass light #2, Fl Red 4 Sec), northerly of a line projected from the southern tip of Possession Point 110 degrees true to the shipwreck on the opposite shore, southerly of the state Highway 532 bridges between Camano Island and the mainland excluding those waters of area 8D.
- AREA 8D shall include those waters of Puget Sound inside and easterly of a line projected 225 degrees from the pilings at old Bower's Resort to a point 2,000 feet offshore, thence northwesterly to a point 2,000 feet off Mission Point, thence across the mouth of Tulalip Bay to a point 2,000 feet off Hermosa Point, thence northwesterly following a line 2,000 feet offshore to the intersection with a line projected 233 degrees from the fishing boundary marker on the shore at the slide north of Tulalip Bay.
- AREA 9 shall include those waters of Puget Sound southerly and easterly of a line projected from the Partridge Point light to the Point Wilson light, northerly of the site of the Hood Canal Floating Bridge, northerly of a line projected true west from the shoreward end of the Port Gamble tribal dock on Point Julia to the mainland in the community of Port Gamble, excluding those on-reservation waters of Hood Canal north of Port Gamble Bay to the marker at the north end of the Port Gamble Indian Reservation, southerly of a line projected from the southern tip of Possession Point 110 degrees true to the shipwreck on the opposite shore and northerly of a line projected from the Apple Cove Point light to the light at the south end of the Edmonds breakwater at Edwards Point.
- AREA 9A shall include those waters of Puget Sound known as Port Gamble Bay southerly of a line projected true west from the shoreward end of the Port Gamble tribal dock on Point Julia to the mainland in the community of Port Gamble and those on-reservation waters of Hood Canal north of the Port Gamble Bay to the marker at the north end of the Port Gamble Indian Reservation.
- AREA 10 shall include those waters of Puget Sound southerly of a line projected from the Apple Cove Point light to the light at the south end of the Edmonds breakwater at Edwards Point, westerly of a line projected 233 degrees true from the <u>Azteca</u> Restaurant near Shilshole Marina through entrance piling No. 8 to the southern shore of the entrance to the Lake Washington Ship Canal, westerly of a line projected 185 degrees true from the southwest corner of Pier 91 through the Duwamish Head light to Duwamish Head, northerly of a true east-west line passing through the Point Vashon light, easterly of a line projected from Orchard Point to Beans Point on Bainbridge Island, and northerly and easterly of a line projected true west from Agate Point on Bainbridge Island to the mainland.
- AREA 10A shall include those waters of Puget Sound easterly of a line projected 185 degrees true from the southwest corner of Pier 91 through the Duwamish Head light to Duwamish Head.
- AREA 10C shall include those waters of Lake Washington southerly of the Evergreen Point Floating Bridge.
- AREA 10D shall include those waters of the Sammamish River south of the state Highway 908 Bridge and Lake Sammamish.
- AREA 10E shall include those waters of Puget Sound westerly of a line projected from Orchard Point to Beans Point on Bainbridge Island and southerly and westerly of a line projected true west from Agate Point on Bainbridge Island to the mainland.
- AREA 10F shall include those waters of Puget Sound easterly of a line projected 233 degrees true from the Azteca Restaurant near Shilshole Marina through entrance piling No. 8 to the southern shore of the entrance to the Lake Washington Ship Canal and those waters of the Lake Washington Ship Canal westerly of a line projected from Webster Point true south to the Evergreen Point Floating Bridge including the waters of Salmon Bay, the Lake Washington Ship Canal, Lake Union, and Portage Bay.
- AREA 10G shall include those waters of Lake Washington northerly of the Evergreen Point Floating Bridge, easterly of a line projected from Webster Point true south to the Evergreen Point Floating Bridge and those waters of the Sammamish River north of the state Highway 908 Bridge.
- AREA 11 shall include those waters of Puget Sound southerly of a true east-west line passing through the Point Vashon light, northerly of a line projected 259 degrees true from Browns Point to the landfall on the opposite shore of Commencement Bay, and northerly of the Tacoma Narrows Bridge.
- AREA 11A shall include those waters of Puget Sound southerly of a line projected 259 degrees true from Browns Point to the landfall on the opposite shore of Commencement Bay.
- AREA 12 shall include those waters of Puget Sound southerly of the site of the Hood Canal Floating Bridge and northerly and easterly of a line projected from the Tskutsko Point light to Misery Point.
- 2012 Puget Sound Commercial Salmon Regulations

AREA 12A shall include those waters of Puget Sound northerly of a line projected from Pulali Point true east to the mainland.

- AREA 12B shall include those waters of Puget Sound southerly of a line projected from Pulali Point true east to the mainland, northerly of a line projected from Ayock Point true east to the mainland, and westerly of a line projected from the Tskutsko Point light to Misery Point.
- AREA 12C shall include those waters of Puget Sound southerly of a line projected from Ayock Point true east to the mainland and northerly and westerly of a line projected from Ayres Point to the public boat ramp at Union.
- AREA 12D shall include those waters of Puget Sound easterly of a line projected from Ayres Point to the public boat ramp at Union.
- AREA 13 shall include those waters of Puget Sound southerly of the Tacoma Narrows Bridge and a line projected from Green Point to Penrose Point and northerly and easterly of a line projected from the Devil's Head light to Treble Point, thence through lighted buoy No. 3 to the mainland and westerly of the railroad trestle at the mouth of Chambers Bay.
- AREA 13A shall include those waters of Puget Sound northerly of a line projected from Green Point to Penrose Point.
- AREA 13C shall include those waters of Puget Sound easterly of the railroad trestle at the mouth of Chambers Bay.
- AREA 13D shall include those waters of Puget Sound westerly of a line projected from the Devils Head light to Treble Point, thence through lighted buoy No 3 to the mainland, northerly of a line projected from Johnson Point to Dickenson Point, northerly of a line projected from the light at Dofflemeyer Point to Cooper Point, easterly of a line projected from Cooper Point to the southeastern shore of Sanderson Harbor, easterly of a line projected from the northern tip of Steamboat Island to the light at Arcadia to Hungerford Point and southerly of a line projected true east-west through the southern tip of Stretch Island.
- AREA 13E shall include those waters of Puget Sound southerly of a line projected from Johnson Point to Dickenson Point.
- AREA 13F shall include those waters of Puget Sound southerly of a line projected from the light at Dofflemeyer Point to Cooper Point.
- AREA 13G shall include those waters of Puget Sound southerly of a line projected from Cooper Point to the southeastern shore of Sanderson Harbor.
- AREA 13H shall include those waters of Puget Sound southwesterly of a line projected from the northern tip of Steamboat Island to the light at Arcadia and those waters easterly of a line projected 64 degrees true from Kamilche Point to the opposite shore.
- AREA 13I shall include those waters of Puget Sound southwesterly of a line projected 64 degrees true from Kamilche Point to the opposite shore.
- AREA 13J shall include those waters of Puget Sound northwesterly of a line projected from the light at Arcadia to Hungerford Point.
- AREA 13K shall include those waters of Puget Sound northerly of a line projected true east-west through the southern tip of Stretch Island.

#### EXCLUSION ZONES AND IN-SEASON AREA RESTRICTIONS APPLICABLE TO PUGET SOUND COMMERCIAL SALMON FISHERIES

#### Area Exclusion Zone/restriction (see footnotes for source)

**Areas 4B, 5, 6, 6B, 6C Exclusion**: Closed in the Strait of Juan de Fuca Preserve (those waters and tributaries of the Strait of Juan de Fuca within three miles from shore between a line projected 30° true from a point three miles west of the Sekiu River mouth to a line projected 45° true from a point three miles east of the Dungeness River mouth, excluding the waters of Area 6D). <sup>5</sup>

Area 6D Exclusion: Closed within 1/4 mile of each mouth of the Dungeness River.<sup>1</sup>

**Area 7 Exclusions**: (1) The San Juan Island Preserve as defined in WAC 220-47-262. "San Juan Island Salmon Preserve" shall include those waters of Puget Sound lying inside the following lines: A line projected from Decatur Island Light across Lopez Pass to Lopez Island, a line projected from Fauntleroy Point on Decatur Island through Lawson Rock to Blakely Island; a line projected from Deer Point on Orcas Island across Spindle Rock to Blakely Island; a line projected from Limestone Point on San Juan Island to the northernmost point of Jones Island thence 90° true to Orcas Island; a line projected from Reef Point on San Juan Island to the southernmost point of Shaw Island; and a line projected from Flat Point on Lopez Island to the most westerly point on Canoe Island, thence true north to the shoreline of Shaw Island, excluding the waters of Puget Sound Salmon Management and Catch Reporting Area 7E.<sup>4</sup>

(2) Those waters within 1,500 feet of shore on Orcas Island from Deer Point northeasterly to Lawrence Point thence west to a point intercepting a line projected from the northernmost point of Jones Island thence 90° true to Orcas Island.<sup>1</sup>

(3) Those waters within 1,500 feet of the shore of Cypress Island from Cypress Head to the northernmost point of Cypress Island.<sup>1</sup>
(4) Those waters easterly of a line projected from Iceberg Point to Iceberg Island, to the easternmost of Charles Island, then true north from the northernmost point of Charles Island to the shore of Lopez Island.<sup>1</sup>

(5) Those waters northerly of a line projected from the southernmost point of land at Aleck Bay to the westernmost point of Colville Island, thence from the easternmost point of Colville Island to Point Colville. <sup>1</sup>

(6) Those waters easterly of a line projected from Biz Point on Fidalgo Island to the Williamson Rocks light, thence to the Dennis Shoal Light, thence to the light on the westernmost point of Burrows Island, thence to the southwestern most point of Fidalgo head, and including those waters within 1,500 feet of the western shore of Allan Island, those waters within 1,500 feet of the western shore of Burrows Island, and those waters within 1,500 feet of the shore of Fidalgo Island from Fidalgo Head northerly to Shannon Point. <sup>1</sup> (7) Additional Fraser sockeye and pink seasonal closure: Those waters within 1,500 feet of the shore of Fidalgo Island from the Initiative 77 marker northerly to Biz Point. <sup>1</sup>

(8) Those waters within 1,500 feet of the eastern shore of Lopez Island from Point Colville northerly to Lopez Pass, and those waters within 1,500 feet of the eastern shore of Decatur Island from the southernmost point of land northerly to Fauntleroy Point, and including those waters within 1,500 feet of the shore of James Island. <sup>1</sup>

**Area 7A Exclusion**: Closed in the Drayton Harbor Salmon Preserve (all the waters of Drayton Harbor and tributaries thereto lying inside and easterly of a line projected from Semiahmoo Spit to the Blaine Boat Haven Dock).<sup>3</sup>

**Inseason Area Restriction**: Waters north and west of the area 7A "East Point Line" (a line projected from the low water range marker in Boundary Bay on the International Boundary through the east tip of Point Roberts in the state of Washington to the East Point light on Saturna Island in the Province of British Columbia) or "Iwersen Dock Line" (a line projected from Iwersen Dock on Point Roberts to the Georgina Point light at the entrance to Active Pass in the Province of British Columbia) may be open or closed depending upon Pacific Salmon Commission-Fraser Panel management criteria. <sup>6</sup>

**Area 7B Exclusions**: (1) Closed in that portion south and east of a line projected from William Pt. on Samish Island to Saddlebag Island to the southeastern tip of Guemes Island, and that portion northerly of the railroad trestle in Chuckanut Bay. <sup>1</sup>

(2) **Lummi Reservation closure** That portion of Bellingham Bay and Portage Bay adjacent to Lummi Indian Reservation is closed north and west of a line from the intersection of Marine Drive and Hoff Road (48°46'59"N, 122°34'25"W) projected 180° true for 2.75 nautical miles (nm) to a point at 48°45'11"N, 122°34'25"W, then 250° true for 1.4 nm to a point at 48°44'50"N, 122°35'42"W, then 270° true for 1.4 nm to 48°44'50"N, 122°37'08"W, then 230° true for 1.3 nm to 48°44'24"N, 122°37'52"W, then 200° true for 1 nm to 48°43'45"N, 122°38'12"W, then 90° true for 1 nm to a point just northeast of Portage Island (48°43'45"N, 122°37'14"W), then 160° true for 1.4 nm to a point just east of Portage Island (48°42'52"N, 122°37'14"W), then 160° true for 1.4 nm to a point just east of Portage Island (48°42'52"N, 122°37'14"W), then 160° true for 1.4 nm to a point just east of Portage Island (48°42'52"N, 122°37'14"W), then 160° true for 1.4 nm to a point just east of Portage Island (48°42'52"N, 122°37'14"W), then 160° true for 1.4 nm to a point just east of Portage Island (48°43'45"N, 122°37'14"W), then 160° true for 1.4 nm to a point just east of Portage Island (48°42'52"N, 122°37'14"W), then 160° true for 1.4 nm to a point just east of Portage Island (48°43'45"N, 122°37'14"W), then 160° true for 1.4 nm to a point just east of Portage Island (48°42'52"N, 122°37"W).

(3) Additional coho seasonal closure: September 1 through September 21, closed to gillnets in the waters of Area 7B west of a line from Point Francis (48°41'42"N, 122°36'40"W) to the red and green buoy southeast of Point Francis (48°40'22"N, 122°35'30"W), then to the northernmost tip of Eliza Island (48°39'37"N, 122°35'45"W), then along the eastern shore of the island to a point intersecting a line drawn through Eliza Rock Light (48°38'35"N, 122°34'40"W) and Fish Point (48°34'35"N, 122°29'45"W), and then southeastward along that line to Fish Point. Non-treaty purse seiners fishing in this area must release coho. <sup>1</sup>

Area 7C Exclusion: Closed southeasterly of a line projected from the mouth of Oyster Creek 237° true to the fishing boundary marker on Samish Island. <sup>1</sup>

**Area 7E Inseason Area Restriction**: Any openings, which may occur, are anticipated to exclude those waters east of a line projected from Tongue Pt. to Juniper Pt. to the point immediately south of Juniper Pt. The specific area restriction will be announced inseason.<sup>2</sup>

**Area 8 Exclusion**: Closed in that portion easterly of a line projected from Brown Pt. on Camano Island to a white monument on the easterly point of Ika Island, thence across the Skagit River to the terminus of the jetty with McGlinn Island and those waters within 1,500 feet of the western shore of Camano Island south of a line projected true west from Rocky Point. <sup>1</sup>

**Area 8A Exclusions**: (1) Closed in those waters easterly of a line projected from Mission Point to Buoy "C1" (excluding the waters of area 8D), thence through the green light at the entrance jetty of the Snohomish River, and across the mouth of the Snohomish River to the landfall on the eastern shore, and those waters northerly of a line projected from Camano Head to the northern boundary of area 8D, except when open for pink fisheries. <sup>1</sup>

(2) Additional coho seasonal closure: Those waters southerly of a line projected from the Clinton ferry dock to the Mukilteo ferry dock prior to October 3.<sup>1</sup>

Area 8D Exclusion: Those waters easterly of a line projected from Mission Point to Hermosa Point.<sup>1</sup>

**Area 9 Exclusion**: Closed in those waters lying inside and westerly of a line projected from the Point No Point Light to the Sierra Echo buoy thence to Forbes Landing Wharf east of Hansville. <sup>1</sup>

Area 10 Exclusions: (1) Closed in that portion easterly of a line projected from Meadow Pt. to West Pt.<sup>1</sup>

(2) Those waters of Port Madison westerly of a line projected from Point Jefferson to the northernmost portion of Point Monroe. <sup>1</sup> Coho and Chum Seasonal Closure: During area 10 coho-directed fisheries, closed in those waters of Elliott Bay east of a line from Alki Point to the light at Fourmile Rock and those waters northerly of a line projected from Point Wells to "SF" Buoy, then west to President's Point. <sup>1</sup>

Additional Inseason Area Restrictions: During area 10 chum-directed fisheries, closed in those waters of Port Madison west of a line projected 178° true from the light at the end of Indianola Dock to the landfall on the south shore of Port Madison.<sup>2</sup>

**Area 10E Exclusion**: Closed in those waters of Liberty Bay north of a line projected due east from the southernmost Keyport dock, those waters of Dyes Inlet north of the Manette Bridge, and those waters of Sinclair Inlet southwest of a line projected true east from the Bremerton ferry terminal.<sup>1</sup>

**Area 11 Exclusion**: Closed northerly of a line projected true west from the light at the mouth of Gig Harbor and closed south of a line from Browns Pt. to the northernmost point of land on Point Defiance. <sup>1</sup> The tidelands and the water over those tidelands of the South 239<sup>th</sup> Street and City of Des Moines Park in the city of Des Moines are closed to all harvest. Closed in that portion of Colvos Passage south of Sunrise County Park enclosed by a line starting at the extreme low water line on the western shore at 47°20'87"N and extending out due east 200 feet, thence southwesterly paralleling the shore for 500 feet, thence due west to the extreme low water line. <sup>7</sup>

Area 11 Coho Seasonal Closure<sup>1</sup>: Closed south of a line projected from the light at the mouth of Gig Harbor to the Tahlequah Ferry Dock thence south to the Point Defiance Ferry Dock, and also closed south of a line projected from the Point Defiance Ferry Dock to Dash Point.

Areas 12, 12B, and 12C Exclusion<sup>1</sup>: Those waters within 1,000 feet of the eastern shore.

Areas 12 and 12D Coho and Chum Seasonal Closure<sup>1</sup>: Openings during coho and chum seasons exclude those waters of Area 12 east of the Area 12/12B boundary and south of a line projected 94° true from Hazel Point to the light on the opposite shore, and exclude those waters of Area 12D.

**Area 12 Exclusion**<sup>1</sup>: Closed in those waters inside and easterly of a line projected from Lone Rock to the navigational light off Big Beef Creek, thence southerly to the tip of the outermost northern headlands of Little Beef Creek.

Area 12A Exclusion<sup>1</sup>: Closed in that portion north of a line projected due east from Broad Spit. Closed those waters within 1,000 feet of the mouth of the Big Quilcene River.

**Area 12B Exclusions**: (1) All area 12B fisheries exclude those waters within a 1/4-mile radius of the mouths of the Dosewallips, Duckabush, and Hamma Hamma Rivers and Anderson Creek.<sup>1</sup>

(2) Closed in those waters within a line from Waketickeh Creek perpendicular to the shore for 500 yards then parallel to shore northeast 1,700 yards, thence back to shore along a line perpendicular to shore.<sup>7</sup>

**Area 12C Exclusions**<sup>1</sup>: (1) Closed in that portion within 2,000 feet of the western shore between the dock at Glen Ayr RV Park and the Hoodsport Marina Dock.

(2) Closed in those waters southerly of a line projected from the Cushman Powerhouse to the public boat ramp at Union; and closed in those waters within 1/4 mile of the mouth of the Dewatto River.

(3)Closed in those waters on the western shore of Hood Canal known as Octopus Hole within a line projected due east from shore at 47°27'01"N for 200 yards, thence southerly parallel to shore for 628 yards, thence due west to the shore.

**Area 13A Exclusion**<sup>1</sup>: Closed in those waters of Burley Lagoon north of State Route 302, and in those waters within 1,000 feet of the outer oyster stakes off Minter Creek Bay including all waters of Minter Creek Bay, and in those waters westerly of a line projected due north from Thompson Spit at the mouth of Glen Cove, and in those waters within 1/4 mile of Green Point.

<sup>1</sup> **Exclusion zones** and **Seasonal Closures** are closed areas that are defined in WAC 220-47-307.

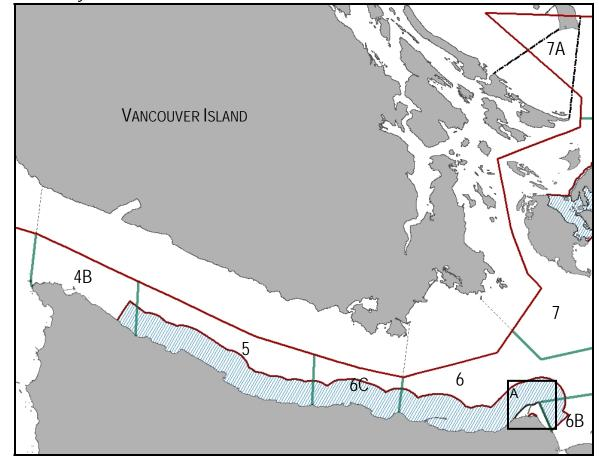
<sup>2</sup> **Inseason area restrictions** are temporary closures placed into effect through emergency WAC to provide protection for specific stocks, or to provide for a more orderly fishery.

- <sup>3</sup> Drayton Harbor Salmon Preserve is defined in WAC 220-47-252 and closed in WAC 220-47-307.
- <sup>4</sup> San Juan Island Salmon Preserve is defined in WAC 220-47-262 and closed in WAC 220-47-307.
- <sup>5</sup> Strait of Juan de Fuca Preserve is defined in WAC 220-47-266 and closed in WAC 220-47-307.
- <sup>6</sup> Area 7A "East Point Line" and "Iwersen Dock Line" are defined in WAC 220-47-269.

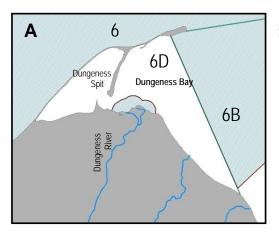
<sup>&</sup>lt;sup>7</sup> Additional marine preserves and conservations areas are defined in WAC 220-16.

#### **EXCLUSION ZONES AND IN-SEASON AREA RESTRICTIONS MAPS**

#### STRAIT OF JUAN DE FUCA

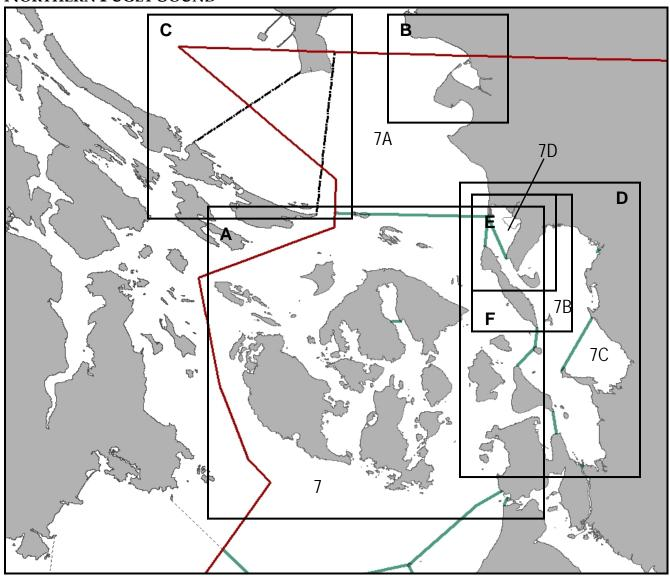


**Areas 4B, 5, 6, 6B, 6C Exclusion**: Closed in the Strait of Juan de Fuca Preserve (those waters and tributaries of the Strait of Juan de Fuca within three miles from shore between a line projected 30° true from a point three miles west of the Sekiu River mouth to a line projected 45° true from a point three miles east of the Dungeness River mouth, excluding the waters of Area 6D). <sup>5</sup>

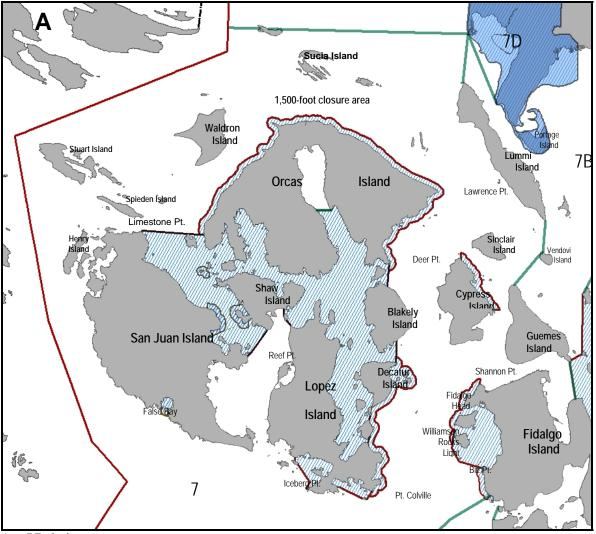


**Area 6D Exclusion**: Closed within 1/4 mile of each mouth of the Dungeness River.

#### NORTHERN PUGET SOUND



- A. Area 7 Exclusions (pg. 26)
- B. AREA 7A EXCLUSION (pg. 27)
- C. POTENTIAL AREA 7A INSEASON AREA RESTRICTION (pg. 27)
- D. AREA 7B / 7C EXCLUSION (pg. 27)
- E. LUMMI INDIAN RESERVATION (pg. 28)
- F. HALE PASS COHO CLOSURE (pg. 28)



#### Area 7 Exclusions:

(1) The San Juan Preserve as defined in WAC 220-47-262. "San Juan Salmon Preserve" shall include those waters of Puget Sound lying inside the following lines: a line projected from Decatur Island Light across Lopez Pass to Lopez Island, a line projected from Fauntleroy Point on Decatur Island through Lawson Rock to Blakely Island; a line projected from Decer Point on Orcas Island across Spindle Rock to Blakely Island; a line projected from Limestone Point on San Juan Island to the northernmost point of Jones Island thence 90 true to Orcas Island; a line projected from Reef Point on San Juan Island to the southernmost point of Shaw Island; and a line projected from Flat Point on Lopez Island to the most westerly point on Canoe Island, thence true north to the shoreline of Shaw Island, excluding the waters of Puget Sound Salmon Management and Catch Reporting Area 7E.

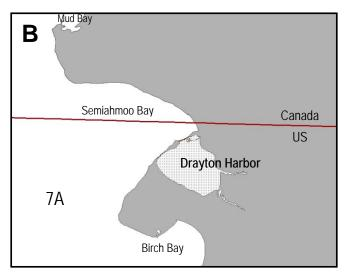
(2) Those waters within 1,500 feet of shore on Orcas Island from Deer Point northeasterly to Lawrence Point thence west to a point intercepting a line projected from the northernmost point of Jones Island thence 90° true to Orcas Island.

(3) Those waters within 1,500 feet of the shore of Cypress Island from Cypress Head to the northernmost point of Cypress Island.(4) Those waters easterly of a line projected from Iceberg Point to Iceberg Island, to the easternmost of Charles Island, then true north from the northernmost point of Charles Island to the shore of Lopez Island.

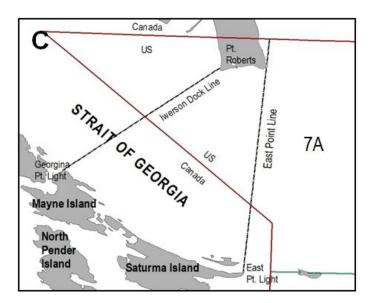
(5) Those waters northerly of a line projected from the southernmost point of land at Aleck Bay to the westernmost point of Colville Island, thence from the easternmost point of Colville Island to Point Colville.

(6) Those waters easterly of a line projected from Biz Point on Fidalgo Island to the Williamson Rocks light, thence to the Dennis Shoal Light, thence to the light on the westernmost point of Burrows Island, thence to the southwestern most point of Fidalgo Island, those waters within 1,500 feet of the western shore of Allan Island, those waters within 1,500 feet of the western shore of Fidalgo Island from Fidalgo Head northerly to Shannon Point.
(7) Additional Fraser sockeye and pink closure: those waters within 1,500 feet of the shore of Fidalgo Island from Fidalgo Island from the Initiative 77 marker northerly to Biz Point.

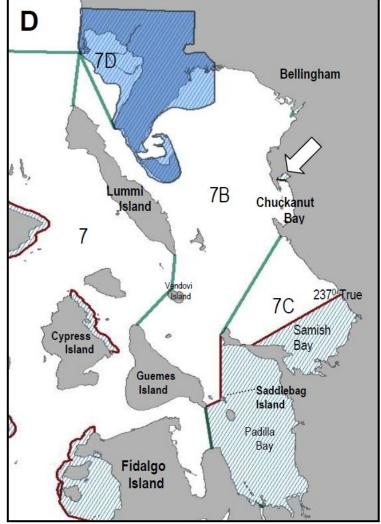
(8) Those waters within 1,500 feet of the eastern shore of Lopez Island from Point Colville northerly to Lopez Pass and those waters within 1,500 feet of the eastern shore of Decatur Island from the southernmost point of land northerly to Fauntleroy Point, and those waters within 1,500 feet of the shore of James Island.



Area 7A Exclusion: Closed in the Drayton Harbor Salmon Preserve (all the waters of Drayton Harbor and tributaries thereto lying inside and easterly of a line projected from Semiahmoo Spit to the Blaine Boathaven Dock).

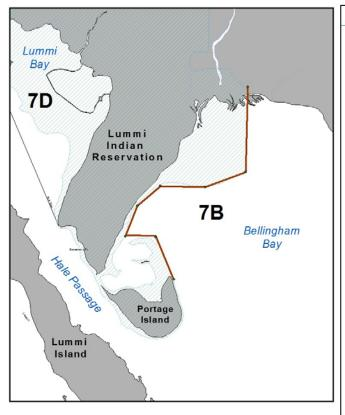


**Potential Area 7A Inseason Restriction:** Waters north and west of the Area 7 "East Point Line" (a line projected from the low water range marker in Boundary Bay on the International Boundary through the east tip of Point Roberts in the state of Washington to the east Point light on Saturna Island in the Province of British Columbia) or "Iwerson Dock Line" (a line projected from Iwerson Dock on Point Roberts to the Georgina Point light at the entrance to Active Pass in the Province of British Columbia) may be open or closed depending on Pacific Salmon Commission-Fraser Panel management criteria.

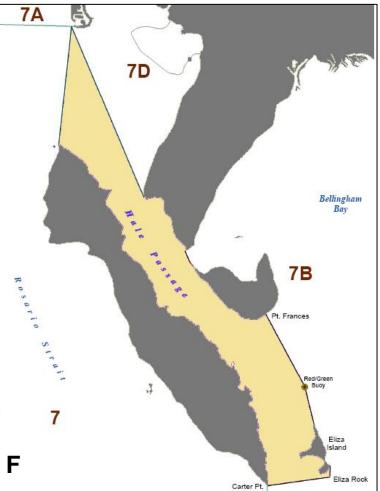


**Area 7B Exclusion:** Closed in that portion south and east of a line projected from William Point on Samish Island to Saddlebag Island to the southeastern tip of Guemes Island, and that portion northerly of the railroad trestle in Chuckanut Bay (see arrow).

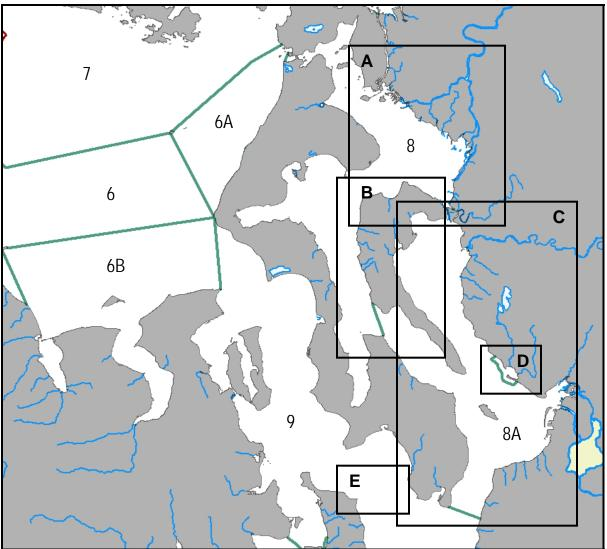
**Area 7C Exclusion:** Closed southeasterly of a line projected from the mouth of Oyster Creek 237° true to the fishing boundary marker on Samish Island.



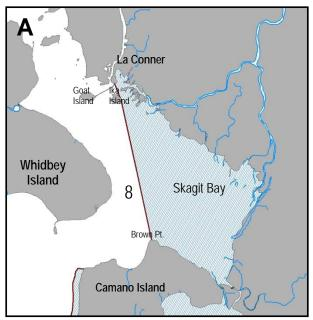
Area 7B Lummi Reservation Exclusion: That portion of Bellingham Bay and Portage Bay adjacent to Lummi Indian Reservation is closed north and west of a line from the intersection of Marine Drive and Hoff Road (48°46'59"N, 122°34'25"W) projected 180° true for 2.75 nautical miles (nm) to a point at 48°45'11"N, 122°34'25"W, then 250° true for 1.4 nm to a point at 48°44'50"N, 122°35'42"W, then 270° true for 1.4 nm to 48°44'50"N, 122°37'08"W, then 230° true for 1.3 nm to 48°44'24"N, 122°37'52"W, then 200° true for 1 nm to 48°43'45"N, 122°38'12"W, then 90° true for 1 nm to a point just northeast of Portage Island (48°43'45"N, 122°37'14"W), then 160° true for 1.4 nm to a point just east of Portage Island (48°42'52"N, 122°36'37"W).



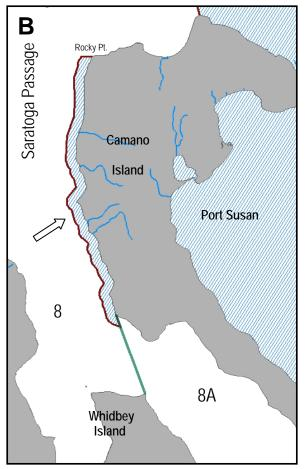
**Area 7B Coho Seasonal Closure:** The following area is closed to gillnets September 1<sup>st</sup> – 21<sup>st</sup> and purse seines fishing in the area must release all coho: The waters of Area 7B west of a line from Point Francis (48°41′42″N, 122°36′40″W) to the red and green buoy southeast of Point Francis (48°40′22″N, 122°35′30″W), then to the northernmost tip of Eliza Island (48°39′37″N, 122°35′45″W), then along the eastern shore of the island to a point intersecting a line drawn though through Eliza Rock Light (48°38′35″N, 122° 34′40″W) and Fish Point (48°34′35″N, 122° 29′45″W) and then southeastward along that line to Fish Point. **CENTRAL PUGET SOUND** 



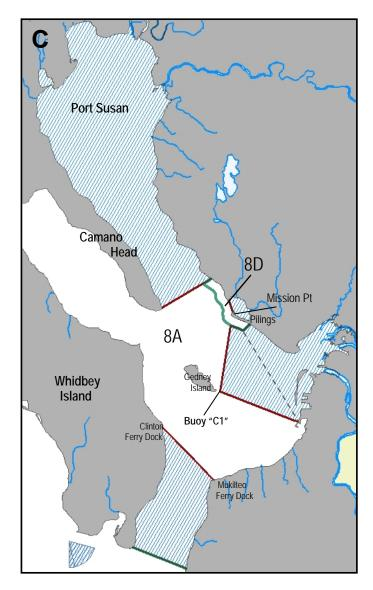
- A. AREA 8 EXCLUSION (SKAGIT BAY pg. 30)
- B. AREA 8 EXCLUSION (CAMANO ISLAND pg. 30)
- C. Area 8A Exclusion with additional coho closure (pg. 30)  $\,$
- D. AREA 8D EXCLUSION (pg. 31)
- E. AREA 9 EXCLUSION (pg. 31)



Area 8 Exclusion: Closed in that portion easterly of a line projected from Brown Point on Camano Island to a white monument on the easterly point of Ika Island, thence across the Skagit River to the terminus of the jetty with McGlinn Island.

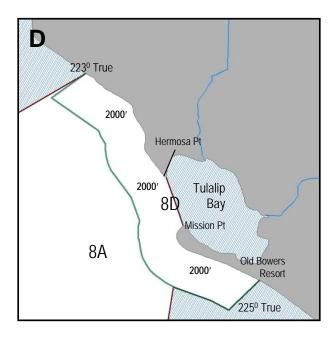


**Area 8 Exclusion:** Those Area 8 waters within 1,500 feet of the western shore of Camano Island south of a line projected true west from Rocky Point.



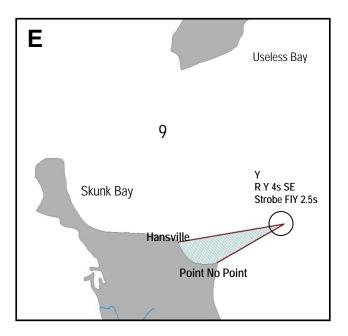
Area 8A Coho Exclusion: Closed in those waters easterly of a line projected from Mission Point to Buoy "C1" (excluding the waters of Area 8D), thence through the green light at the entrance jetty of the Snohomish River and across the mouth of the Snohomish River to the landfall on the eastern shore and those waters north of a line projected from Camano Head to the northern boundary of Area 8D.

Additional Coho Seasonal Closure: Prior to October 3, closed in those waters southerly of a line projected from the Clinton ferry dock to the Mukilteo ferry dock.



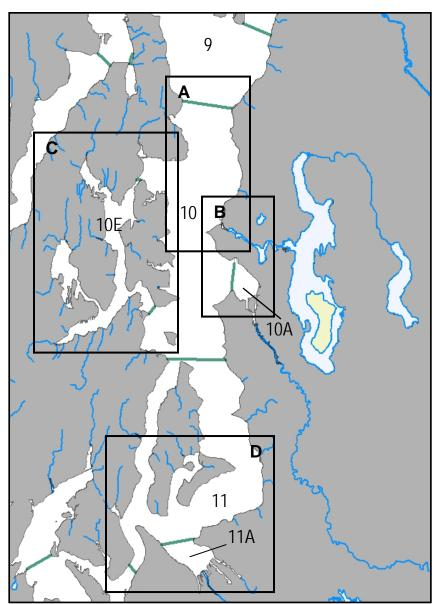
**Area 8D boundary:** Area 8D shall include those waters of Puget Sound inside and easterly of a line projected 225° from the pilings at Old Bower's Resort to a point 2,000 feet offshore, thence northwesterly to a point 2,000 feet off Mission Point, thence across the mouth of Tulalip Bay to a point 2,000 feet off Hermosa Point, thence northwesterly following a line 2,000 feet offshore to the intersection with a one projected 223° from the fishing boundary marker on the shore at the slide north of Tulalip Bay.

**Area 8D Exclusion:** Those waters easterly of a line projected from Mission Point to Hermosa Point are closed.

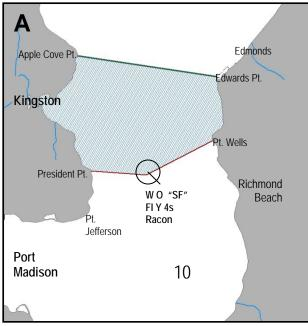


**Area 9 Exclusion:** Closed in those waters lying inside and westerly of a line projected from the Point No Point Light to the Sierra Echo buoy, thence to Forbes Landing Wharf east of Hansville.

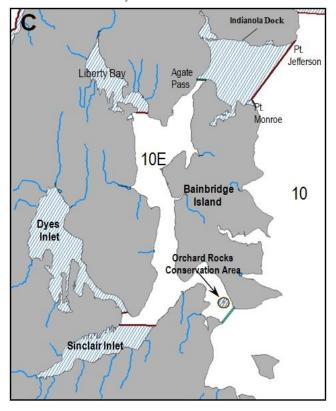
SOUTHERN PUGET SOUND



- A. AREA 10 INSEASON EXCLUSION (pg. 33)
- B. AREA 10 EXCLUSION (SHILSHOLE BAY) AND INSEASON EXCLUSIONS (pg. 33)
- C. AREA 10 / 10E EXCLUSION AND INSEASON RESTRICTIONS (pg. 33)
- D. AREA 11 EXCLUSION AND INSEASON RESTRICTIONS (pg. 33)

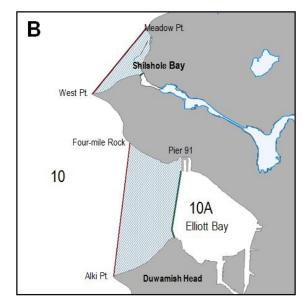


**Area 10 Inseason Restriction:** During Area 10 coho-directed fisheries, closed in those waters north of a line projected from Point Wells to "SF" Buoy, then west to President's Point.



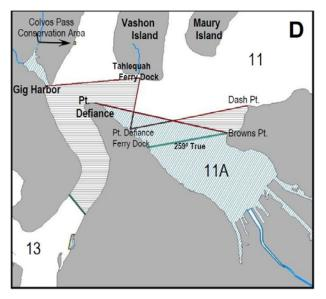
Area 10 Exclusion: Closed in that portion of Port Madison westerly of a line projected from Pt. Jefferson to the northern most portion of Pt. Monroe.

**Area 10E Exclusion:** Closed in those waters of Liberty Bay north of a line projected due east from the southernmost Keyport dock, those waters of Sinclair Inlet southwest of a line projected true east from the Bremerton ferry terminal. Closed in those waters of Dyes Inlet north of the Manette Bridge.



**Area 10 Exclusion:** Closed in that portion easterly of a line projected from Meadow Point to West Point.

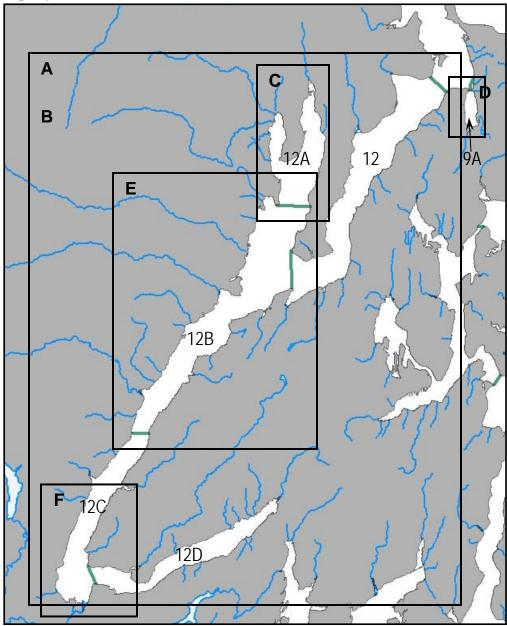
**Area 10 Inseason Restriction:** During Area 10 coho or chum directed fisheries, closed in those waters of Elliott Bay east of a line projected from Alki Point to the light at Fourmile Rock.



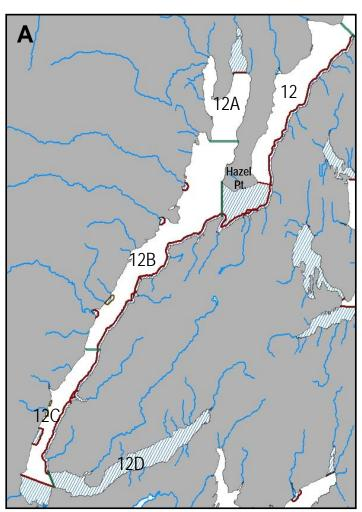
**Area 11 Exclusion:** Closed northerly of a line projected true west from the light at the mouth of Gig Harbor and closed south of a line from Browns Point to the northernmost point of land on Point Defiance.

**Area 11 Coho Seasonal Closure:** Closed south of a line projected from the light at the mouth of Gig Harbor to the Tahlequah Ferry Dock thence south to the Point Defiance Ferry Dock, and also closed south of a line projected from the Point Defiance Ferry Dock to Dash Point. The tidelands and water column over those tidelands of the South 239<sup>th</sup> Street and City of Des Moines Parks in the city of Des Moines are closed to all harvest. Closed in that portion of Colvos Passage south of Sunrise County Park enclosed by a line starting at the extreme low water line on the western shore at 47°20.87'N and extending out due east 300 feet, thence southwesterly paralleling the shore for 500 feet, thence due west to the extreme low water line.

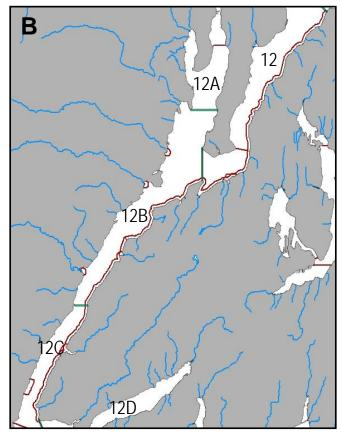
## HOOD CANAL



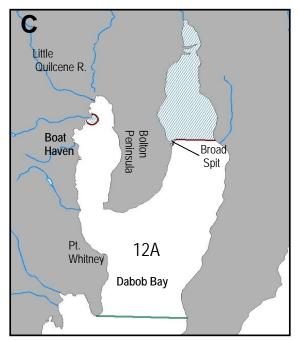
- A. HOOD CANAL COHO-CHUM SEASON EXCLUSION (pg. 35)
- B. AREA 12, 12B, AND 12C EXCLUSION (pg. 35)
- C. AREA 12A EXCLUSION (pg. 35)
- D. Area 9A Exclusion (pg. 36)
- E. AREA 12B EXCLUSION (pg. 36)
- F. AREA 12C EXCLUSION (pg. 36)
- 2012 Puget Sound Commercial Salmon Regulations



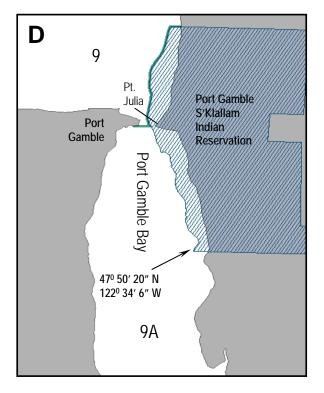
**Hood Canal Coho-Chum Season Exclusion:** Openings during coho and chum seasons exclude those waters of Area 12 east of the Area 12/12B boundary and south of a line projected 94° true from Hazel Point to the light on the opposite shore, and exclude those waters of Area 12D.



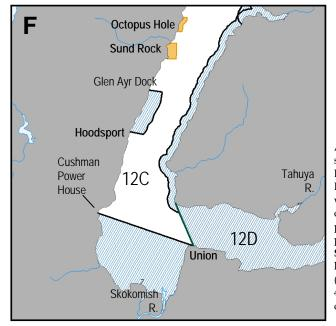
Area 12, 12B, and 12C Exclusion: Those waters within 1,000 feet of the eastern shore.

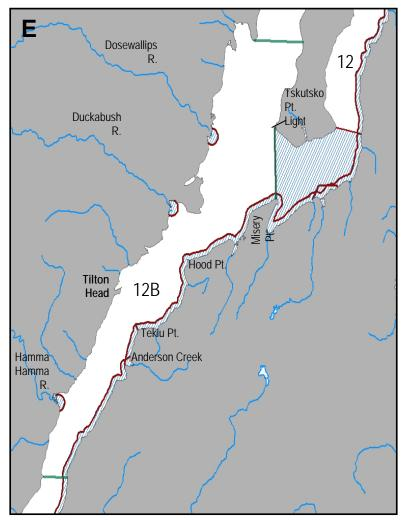


**Area 12A Exclusions:** Closed in that portion north of a line projected due east from Broad Spit. Also closed within 1,000 feet of the mouth of the Big Quilcene River.



**Area 9A Exclusion:** The beach and intertidal waters of Port Gamble Bay between Point Julia and the coordinates shown above are on the Port Gamble S'Klallam Indian Reservation. The Department of Fish and Wildlife advises that non-Indian fishers operating near reservation boundaries should stay offshore from the line of extreme low water (generally -4.5 feet in Puget Sound) or they may be subject to federal laws.





**Area 12B Exclusion:** All Area 12B fisheries exclude those waters within a 1/4 mile radius of the mouths of the Dosewallips, Duckabush, and Hamma Hamma Rivers and Anderson Creek. Closed in those waters within a line from Waketickeh Creek perpendicular to the shore for 500 yards then parallel to shore northeast 1,700 yards, thence back to shore along a line perpendicular to shore.

**Area 12C Exclusion:** Closed in that portion within 2,000 feet of the western shore between the dock at Glen Ayr RV Park and the Hoodsport Marina Dock; closed in those waters southerly of a line projected from the Cushman Powerhouse to the public boat ramp at Union; and closed in those waters within 1/4 mile of the mouth of the Dewatto River. Closed in those waters on the western shore of Hood Canal known as Octopus Hole within a line projected due east from shore at 47°27′01″N for 200 yards, thence southerly parallel to shore 628 yards, thence due west to the shore.

**Sund Rock Conservation Area**: Those waters and bed lands enclosed by a line originating at the shore of Hood Canal, at the mouth of Sund Creek (47°26.4'N, 123°7.1'W), thence due east to 123°6.9'W, thence due south to 47°26'N, thence due west until it intersects the beach, thence north along the ordinary high water line to the point of origin.

## **WDFW** Advisories

**Fish Ticket Accuracy:** It is the responsibility of fishers and processors to ensure that fish tickets are accurately completed. In particular, failure to accurately record **date**, **species**, **catch area** and **numbers** of all fish caught is subject to prosecution. **Take-home fish** must be listed as required by state regulations. Note that it is unlawful for the license holder or crew of a Puget Sound commercial salmon vessel to retain for personal use more than the equivalent of one daily sport bag limit for the area being fished. **Your compliance in reporting all fish caught is necessary for proper management of the salmon fisheries, now and in future years.** Also note that incidental <u>catch of Atlantic salmon must</u> be reported on fish tickets.

<u>Commercial Transportation Tickets:</u> A transportation ticket is needed (until a fish receiving ticket is completed) to transport commercial quantities of fish or shellfish in Washington. It must be displayed on demand to a Fish and Wildlife Officer and is to remain with the fish or shellfish until a fish receiving ticket is completed. The transportation ticket is to be mailed to WDFW together with the state copy of the fish receiving ticket if the commercial fisher does not sign the fish receiving ticket. Exceptions to this rule: Fish or shellfish being transported in the catching vessel; Fish or shellfish being transported on an OR transportation ticket; Hatchery carcass purchases; a sales receipt is present documenting the purchase of transported fish or shellfish; a fish receiving ticket has been completed for the fish or shellfish in transit.

#### Ordering Fish Receiving Tickets & other supplies: Call WDFW, Information Systems: 360-902-2312

**Information Regarding Indian Reservation Boundaries:** Whenever non-Indian fishers are located in waters near Indian reservations, they should respect the reservation boundaries along the shoreline. Some boundaries have been disputed by the state and the tribes. To ensure that non-Indian fishers remain outside reservation boundaries, the Department of Fish and Wildlife advises that non-Indian fishers operating near the boundaries of the Tulalip, Lummi and Port Gamble S'Klallam Indian reservations should stay offshore from the line of extreme low water. The line of extreme low water is generally defined as minus 4.5 feet in Puget Sound. For fishers operating in area 7B, the area adjacent to the Lummi Indian Reservation, as defined by WAC 220-47-307, is closed. Non-Indian fishers fishing on Indian reservations without permission may be subject to prosecution under federal laws.

**Orderly Fisheries:** WDFW will monitor fisheries for conflict situations, and expects that each user group will respect the needs of other groups in order to avoid regulatory action or reduction in available fishing time.

<u>Artificial Fishing Reef Locations</u>: Artificial fishing reefs have been constructed by the Department of Fish and Wildlife to provide recreational anglers access to a wide variety of fishes. Fishers should avoid these areas, to avoid unnecessary gear loss. These reefs may not be marked with buoys. Please exercise caution when setting gear in the vicinity of these reefs and other known obstructions. Underwater surveys, particularly at the Blake Island and Misery Point reefs, revealed severe gillnet entanglement which is detrimental not only to people who fish but to many fishes, birds, and mammals as well.

<u>Area</u>	Location	<u>Description</u>	<u>Latitude</u>	<u>Longitude</u>
8	Onamac Point	1,000 ft. north of Onamac navigational light	48° 11' 09"N	122° 32' 17"W
8A	Gedney Island	3,000 ft. south of southern tip of Gedney Island	47° 59' 58"N	122° 18' 37"W
10	The Trees	2.1 miles south of Point Wells	47° 41' 56"N	122° 23' 12"W
10	Blake Island	800 ft. south of the southern tip of Blake Island	47° 31' 43"N	122° 29' 30"W
10	Alki	1.2 miles south of Alki Point	47° 33' 23"N	122° 24' 26"W
11	Point Heyer	1,000 ft. southeast of KVI radio tower on the point	47° 25' 13"N	122° 25' 40"W
12/12B	Misery Point	600 ft. north of the Misery Point navigational light	47° 39' 28"N	122° 49' 49"W

## **U. S. COAST GUARD VESSEL TRAFFIC SERVICE ADVISORIES**

The following information is provided by the Coast Guard Sector Puget Sound Vessel Traffic Service (VTS)

**<u>Rule 10</u>**: Rule 10 of the International Regulations for the Prevention of Collisions At Sea (Navigation Rules) applies to all vessels operating in the Traffic Separation Scheme (TSS) at all times - not just when hazardous levels of vessel congestion are deemed to exist. Rule 10 states that vessels engaged in fishing shall not impede the passage of **any** vessel following a traffic lane. This means that a vessel engaged in fishing must navigate in such a way as to avoid the development of a risk of collision with another vessel.

**Communications Radio Frequencies and Monitoring:** Vessels engaged in fishing which are not required by the Bridge to Bridge Radiotelephone Regulations to maintain a listening watch, are highly encouraged to monitor the VTS frequency for the area in which the vessel is operating. VTS uses VHF\_FM Channel 5A (156.25 MHz) in the area north of Lagoon Point on the west side of Whidbey Island and north of Possession Point on the east side of Whidbey Island (area 8A/9 line). VTS uses VHF channel 14 (156.70 MHz) south of the waters mentioned above.

**Safety of All Marine Users is Top Priority:** Fishers are reminded to use caution at all times, to ensure the safety of themselves and preservation of gear, as well as the safety of other Puget Sound waterway users.

<u>The following highlights</u> 33CFR Part 165 Regulated navigation Areas and Limited Access Areas. These regulations will be implemented during periods, and in locations, where hazardous levels of vessel congestion are deemed to exist by VTS.

**Locations Where Fishing is prohibited by U.S. Coast Guard:** In addition to area closures and exclusion zones regulated by the Washington Department of Fish and Wildlife, fishing is prohibited, when hazardous levels of vessel congestion are deemed to exist by VTS, in the one-half mile wide ferry lanes between Edmonds and Kingston during the hours when ferries are operating. Fishing is prohibited within a one-half nautical mile radius of the center of the main ship channel draw span of the Hood Canal Bridge during the immediate approach and transit of the draw by public vessels of the United States.

**15-Minute Rule:** Vessels engaged in fishing are required to draw in their gear, maneuver, or otherwise clear the Traffic Separation Scheme (TSS) and connecting precautionary areas east of New Dungeness, 15 minutes before the arrival of a vessel following the TSS. This is necessary because of continued user conflicts and potentially hazardous situations that frequently develop during periods of heavy congestion. The intended effect of this action is to promote safety among the several and varied users of these waters.

VTS will broadcast the Estimated Time of Arrival (ETA) of vessels following the TSS to help vessels engaged in fishing comply with the 15 minute rule as well as Rule 10. A safe alternative to the radio listening watch is to stay clear of the TSS.

<u>All-Citizen and Tribal Fishers Subject to Coast Guard Rules:</u> In the interest of safety for all Puget Sound waterway users, the U.S. Coast Guard reminds both all-citizen and tribal fishers that they are subject to all U.S. Coast Guard rules.

**Speed Limit:** A vessel following the TSS may not exceed a speed of 11 knots through the water when transiting areas where hazardous levels of vessel congestion are deemed to exist.

Additional U.S. Coast Guard VTS Information: The Puget Sound Vessel Traffic Service is located at 1519 Alaskan Way South, Seattle, WA 98134. Their telephone number is 206-217-6050.

**Appropriate Vessel Lighting and/or Day Shapes:** All vessels are required to display the applicable navigational lights and shapes required by the Navigation Rules. In addition, vessels engaged in gillnet fishing at any time between sunset and sunrise shall display at the end of the net most distant from the vessel an all-round (32-point) white light visible for a minimum of two nautical miles at least three feet above the surface of the water.

#### A Summary of Navigation Safety Regulations

Large Naval vessels, such as submarines, cannot maneuver easily, and have difficulty transiting the main ship channel draw span of the Hood Canal Bridge. The International Rules of the Road, or "72 COLREGS," provide specific regulations to ensure safe passage of vessels. ALL MARINERS SHOULD REVIEW AND COMPLY WITH THESE RULES!

Here are a few pertinent excerpts:

Rule 9(c): "A vessel engaged in fishing shall not impede the passage of any other vessel navigating within a narrow channel or fairway."

Rule 18(c): "A vessel engaged in fishing when underway shall, so far as possible, keep out of the way of a vessel not under command and a vessel restricted in her ability to maneuver."

Rule 26 (a): "A vessel engaged in fishing, whether underway or at anchor, shall exhibit only the lights and shapes prescribed by this rule:

(c) A vessel engaged in fishing, other than trawling, shall exhibit:

- (i) Two all-round lights in a vertical line, the upper being red and the lower white, or a shape consisting of two cones with their apexes together in a vertical line one above the other (Purse Seines); a vessel of less than 20 meters in length may instead of this shape exhibit a basket (Gillnets);
- (ii) When there is outlying gear extending more than 150 meters horizontally from the vessel, an all-round white light or a cone apex upwards in the direction of the gear (Gills).

net

(iii) When making way through the water, in addition to the lights prescribed in this paragraph, sidelights and a stern light."

Additional information is available through the U.S. Coast Guard Vessel Traffic Service, (206-217-6050). Generally, vessels creating the congestion, such as fleets of fishing vessels, must cooperate with approaching through-traffic to permit safe passage. This will often involve maneuvering the fishing vessel, and its net, out of the way.

#### U.S. Navy Submarine Homeport at Submarine Base Bangor

Operations of the Trident submarines home ported at Sub Base Bangor make up the majority of the submarine movements in waters of Puget Sound and the Strait of Juan de Fuca. The Trident submarine is 560 feet in length, is 44 feet at the hull beam and draws 36 feet of water when on the surface. Viewing a Trident submarine on the surface can at times be quite deceptive because of several characteristics that may not be visible:

- Roughly 70 per cent of the ship's structure lies below the waterline.
- The submarine's bow extends about 35 feet forward and below the waterline. Its stern extends about 50 feet aft and below the waterline.
- On the aft end of the ship and outboard of the rudder, vertical fins called sternplane stabilizers extend several feet beyond the beam at each side. These fins extend upward to within a few feet of the surface.
- While on the surface, a Trident submarine displaces about 16,000 tons. When underway at a nominal speed of 10 knots, the ship requires four minutes and 600 yards of horizontal travel to stop movement through the water.

# Fishers in Hood Canal should monitor VHF Channel 16 for information and instructions regarding submarine transit and operations in Hood Canal and Dabob Bay.

## Naval Vessel Protective Zones (NVPZs) Issued under 14 U.S.C. 91

The Coast Guard has established temporary regulations for the safety and security of U.S. naval vessels. Effective immediately, Naval Vessel Protection Zones are established within 500 yards of any U.S. naval vessel, including any vessel owned, operated, chartered, leased, or under the operational control of the U.S. Navy. All vessels within these zones shall operate at the minimum speed necessary to maintain a safe course. Vessels shall proceed as directed by the official Coast Guard patrol if assigned or the Commanding Officer of the U.S. naval vessel if no Coast Guard vessel is present. No vessel or person is allowed within 100 yards of a U.S. naval vessel, unless authorized by the official patrol. Vessels requesting movement through this zone shall contact the official patrol on VHF-FM channel 16. Violations of these regulations are punishable as a felony.

Exclusionary zones of various sizes protect most Navy facilities in the Puget Sound region. These zones are currently undergoing rapid change due to the emerging national security environment. Mariners are urged to keep abreast of the latest developments via the Coast Guard Thirteenth District Local Notice to Mariners, available at:

## http://www.uscg.mil/d13/default.asp

The Coast Guard is concerned with safety on the water, and has a number of programs available to the mariner. Please visit:

## http://www.uscgboating.org/safety/boating\_safety\_courses\_.aspx

Helpful hints for all mariners are available in the Puget Sound Harbor Safety Plan, located at:

## http://www.pshsc.org/id55.html

The Washington State Department of Transportation is extremely concerned that damage to bridge cables could compromise the overall safety of the bridge.

Forty-two pairs of anchor cables stabilize the Hood Canal Bridge. The cables, located at approximately 350-foot intervals along the bridge, are attached to the bridge two feet below the water surface. Signs warning of underwater cables are located on the bridge pontoons at the point of connection. Boaters are warned to stay 150 feet away from the bridge when under way and 550 feet away when fishing in order to avoid contact with the cables. At 150 feet from the bridge, the cable depth ranges from 17 feet near shore to 40 feet near the center span of the bridge. To clear the cables at a 100-foot depth, FISHING BOATS NEED TO KEEP THEIR NETS AT LEAST 550 FEET AWAY from the bridge at center span, farther as the boat moves closer to shore.

The consequences of contact with an anchor cable or bridge pontoon are significant for both the bridge and the fisher. In a 1988 inspection, damage was noted on 10 of the 42 pairs of cables. In addition, 12 fishing nets were found wrapped around cables. Even minor contact with the outer surface of the cables can cause damage, which increases the rate of deterioration and can cause possible premature failure. Operation of vessels near the cables increases the probability of severing a cable, and collisions with bridge pontoons can seriously damage the bridge structure. Finally, loss of your net as it wraps around a bridge anchor cable <u>WILL</u> impact your livelihood!

#### The bottom line is:

## STAY AT LEAST 550 FEET AWAY FROM THE HOOD CANAL BRIDGE!

## **Reporting Derelict or Lost Gear**

On March 29, 2012 the governor signed Senate Bill 5661 into law, which makes it mandatory for commercial fishermen to report lost nets to the Washington State Department of Fish and Wildlife. The new regulations (WAC 220-20-01000F) require any person who loses or abandons commercial net fishing gear to report it to the Department of Fish and Wildlife within 24 hours of loss.

Lost or abandoned commercial gear can be reported to WDFW by calling the toll free derelict gear reporting hotline or by submitting the information using the online reporting system.

Derelict Gear Hotline: **1-855-542-3935** 

Online Reporting System: http://www.derelictgeardb.org/reportgear.aspx



Washington Department of FISH and WILDLIFE

NORTHWEST STRAITS marine conservation initiative

The Northwest Straits Conservation Initiative (NWSCI) works to survey and remove lost fishing gear in state marine waters. The program is administered through the Northwest Straits Commission with the help of WDFW and various other agencies. Acting as a board of directors for the NWSCI, the Northwest Straits Commission is made up of citizens representing local, tribal, state and community interests working together to protect vital marine resources. Citizen-based Marine Resources Committees, representing the seven counties of northwest Washington, are full partners in the Initiative.

### "No-fault" Approach:

The focus of the Derelict Fishing Gear Removal Project is not on assessing blame. The goals are to remove lost and abandoned gear, to help restore Puget Sound and the Northwest Straits, to improve public safety, and to assist species recovery. The success of the project will rely on the collective efforts of citizens, government organizations and private businesses that all have an interest in healthy marine life. Derelict fishing gear includes nets, lines, crab and shrimp traps/pots, and other recreational or commercial harvest equipment that has been lost or abandoned in the marine environment. Modern nets and fishing line made of synthetic materials have been in use since the 1940s and take decades, even hundreds of years, to decompose in water. Derelict fishing gear is long-lasting marine debris that poses many problems to people and to marine animals, including:

- > Entangling divers and swimmers;
- > Trapping and wounding or killing fish, shellfish, birds and marine mammals;
- > Degrading marine ecosystems and sensitive habitats;
- > Damaging propellers and rudders of recreational boats, commercial and military vessels;
- > Endangering boat crews and passengers with vessel capsizing.

#### What you can do:

If you know where derelict fishing gear is located, report it by calling the WDFW Derelict Fishing Gear Hotline or by using the online reporting system.

When you encounter derelict fishing gear:

- Stay safely away from it!
- > Do not attempt removal you may actually violate state and/or federal law.
- > Record as much information as you can while you're on-site, including:
  - 1. Location GPS coordinates/chart location (latitude longitude), water depth, distance from nearby landmarks and/or common names for the area;
  - 2. **Type of Gear** Nets (monofilament gillnet or twine-like purse seine, trawl or fish farm pens), Pots/Traps (round or square for crab or shrimp, singular or multiple), Ropes/Lines, Floats, Trawl Doors or others;
  - 3. **Details** Date and time of sighting, your activity during sighting (beach walk, swimming, diving, boating), type of seabed, size of the gear, number and type of invertebrates, fish, birds or marine mammals entangled or dead in the gear, perceived level of threat to humans/passing vessels;
  - 4. **Contact Name** your name, phone number, address, and/or Email address will be very helpful should more information be needed. However, anonymous reports will be accepted;
  - 5. **Report what you see** even if you're not sure the gear is lost or abandoned. Also, prevent your own gear from becoming lost or abandoned -fish and boat only in approved areas, know what's below you when fishing to avoid snagging, properly dispose of all broken lines/gear on shore, and always use "rot-cord" on traps and pots. Always report lost gear within 48 hours to aid removal efforts.

#### Additional information on the derelict gear and its removal can be found at:

#### http://www.derelictgear.org/

### http://wdfw.wa.gov/fishing/derelict/

## **PINNIPED DETERRENTS**

<u>Marine Mammal Protection Act, Sec. 101 - Moratorium and exceptions</u> (For the full text of the Marine Mammal Protection Act please check online.)

The Marine Mammal Protection Act (MMPA) Amendments of 1994, specifically section 101(a)(4), provided new authority to citizens of the United States to deter marine mammals from: Damaging fishing gear and catch; damaging private property; endangering public safety; or damaging public property so long as such measures do not result in the death or serious injury of a marine mammal.

Commercial fishers wishing to use deterrents may choose to contact:

## California Seal Control, Corp. 2190 Signal Pl San Pedro, CA 90731

## phone: 310-832-2633

As they offer Seal Control devices (see picture) And Shell Crackers (noise deterrents)







#### Department of Fish and Wildlife

Mailing Address: 600 Capitol Way N, Olympia WA 98501-1091, (360) 902-2200, TDD (360) 902-2207 Main Office Location: Natural Resources Building, 1111 Washington Street SE, Olympia WA

#### APPLICATION FOR PLACEMENT ON 2012 PUGET SOUND COMMERCIAL SALMON Limited Participation Fisheries Register Form

**Application Deadline**: This application must be sent to and **received** by the Washington Department of Fish and Wildlife Fish Program in Olympia to be considered for any limited participation salmon fisheries.

For entry in the Area 8A limited participation fishery, this form must be sent to WDFW no later than **August 20, 2012.** All Puget Sound commercial salmon license holders were mailed this form during the week of July 18.

To Apply: Fill out this form and mail to:

Attn: Kendall Henry Puget Sound Commercial Salmon Manager Washington Department of Fish & Wildlife Fish Program 600 Capitol Way North Olympia, WA 98501-1091

Gear Type (circle one):	Gillnet	Purse Seine	Beach Sein	e Reefn					
Vessel Name:									
Washington Department of Licensing Vessel Number:									
Puget Sound Commercial Salmon License Number:									
License Owner Name:									
Address:									
City:	Sta	ite:	_Zip Code:						
Phone: E-mail:									
Please circle the Catch Areas you wish to be considered for:									
7 7A 7B 8 8A	A 8D 9.	A 10 11	12 12A	12B 12C					
T1 1 00 1 1		a (a a · · c							

I hereby affirm and swear under penalty of perjury that the above information is true and correct. I understand that if my name is chosen for a limited participation fishery and I cannot be contacted after reasonable effort, I will be ineligible for the immediate fishery in question, but will retain my standing on the priority register. I also understand that if I agree or decline to participate in a limited participation fishery my name returns to the bottom of this year's priority register. (WAC 220-47-500(5))

Page left blank intentionally

A copy of this pamphlet along with additional information such as weekly hotline messages or latest regulatory information may be obtained by visiting the Department of Fish & Wildlife web site at:

# http://wdfw.wa.gov/fishing/commercial/salmon

#### Washington Department of Fish and Wildlife Hotline

For the latest regulatory information including seasons and emergency changes, call the WDFW hotline at:

## (360) 902-2500

### Fraser Panel (NOAA Fisheries) Hotline: (800) 662-9825

For information on fisheries directed at Fraser River-origin sockeye salmon in the San Juan Islands, contact the NOAA Fisheries hotline. Additional information on Fraser River Stocks (including test fishing results) can be found on the Pacific Salmon Commission' website http://www.psc.org or by calling (866) 431-3437

#### **Report a Violation**

Call the nearest State Patrol Office listed below. State Patrol has direct contact with Enforcement Officers.

Snohomish, Skagit, and Whatcom Coun	ties (360) 676-2076		
Bremerton	(360) 478-4646		
Gig Harbor	(253) 858-8800		
Port Angeles	(360) 452-3394		
Seattle	(206) 464-6610		
Tacoma	(253) 536-6210		
POACHING HOTLINE	1-877-933-9847		

Enforcement Program has instituted an on-line reporting page for fish/wildlife violations:

http://wdfw.wa.gov/enforcement/violation/

(Please note: E-mail will only be read during regular business hours, between 8:00 a.m. and 5:00 p.m., Monday - Friday. On-going violations needing immediate response should be phoned in to ensure prompt response). To report in-process violations on weekends, holidays, and after hours, call your local State Patrol office. Reports are confidential and are forwarded to a Fish and Wildlife Officer for investigation.

Washington Department of Fish and Wildlife 600 Capitol Way North Olympia, Washington 98501-1091

# (360) 902-2700 http://wdfw.wa.gov

This program receives Federal financial assistance from the U.S. Fish and Wildlife Service. It is the policy of the Washington State Department of Fish and Wildlife (WDFW) to adhere to the following: Title VI of the Civil Rights Act of 1964, Section 504 of the Rehabilitation Act of 1973, Title II of the Americans with Disabilities Act of 1990, the Age Discrimination Act of 1975, and Title IX of the Education Amendments of 1972. The U.S. Department of the Interior and its bureaus prohibit discrimination on the basis of race, color, national origin, age, disability and sex (in educational programs). If you believe that you have been discriminated against in any program, activity or facility, please contact the WDFW ADA Coordinator at 600 Capitol Way North, Olympia, Washington 98501-1091 or write to:

U.S. Fish and Wildlife Service Office of External Programs 4040 N. Fairfax Drive, Suite 130 Arlington, VA 22203